

Z:\UtilServ\Boardman\_Hemingway\Reports\002\_Oregon\_Energy\_Siting\_Council\03\_Final ASC\Exhibits\I\_Soils\Maps\Index\_Baker.mxd Map Index
Location Map (Map #)

June 2017

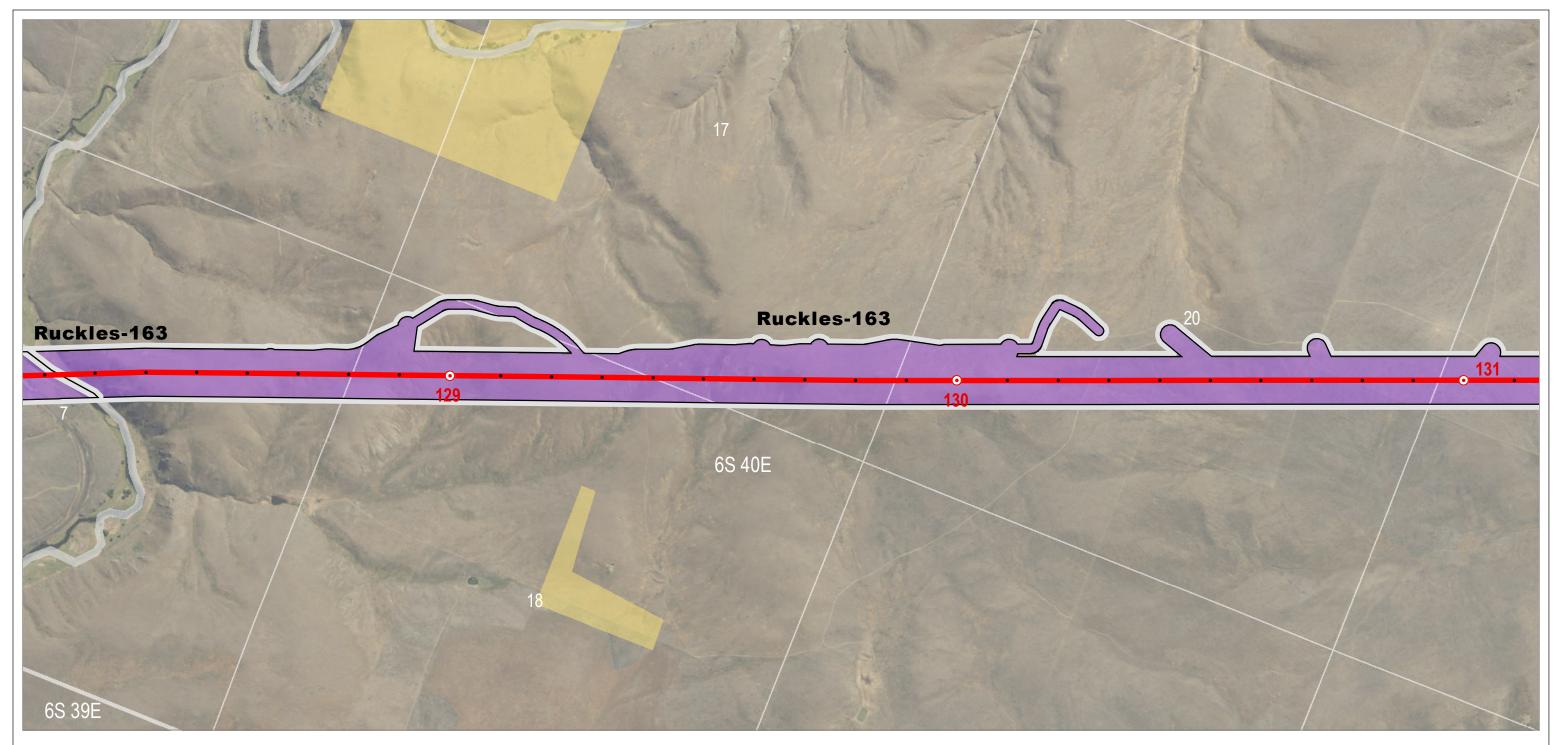


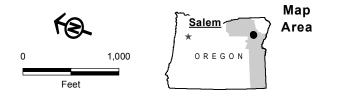
Boardman to Hemingway Transmission Line Project

Attachment I-1 Soil Mapping Units Location Maps

Baker County

Map Index





Z:\UtilServ\Boardman\_Hemingway\Reports\002\_Oregon\_Energy\_Siting\_Council\03\_Final ASC\Exhibits\I\_Soils\Maps\Attachment\_I\_1\_Mapbook.mxd

#### Project Features STATSGO Soil Factors Land Status Bureau of Land Management Site Boundary Ruckles Proposed Route Private Tenth-mile

Mileposts

Mile

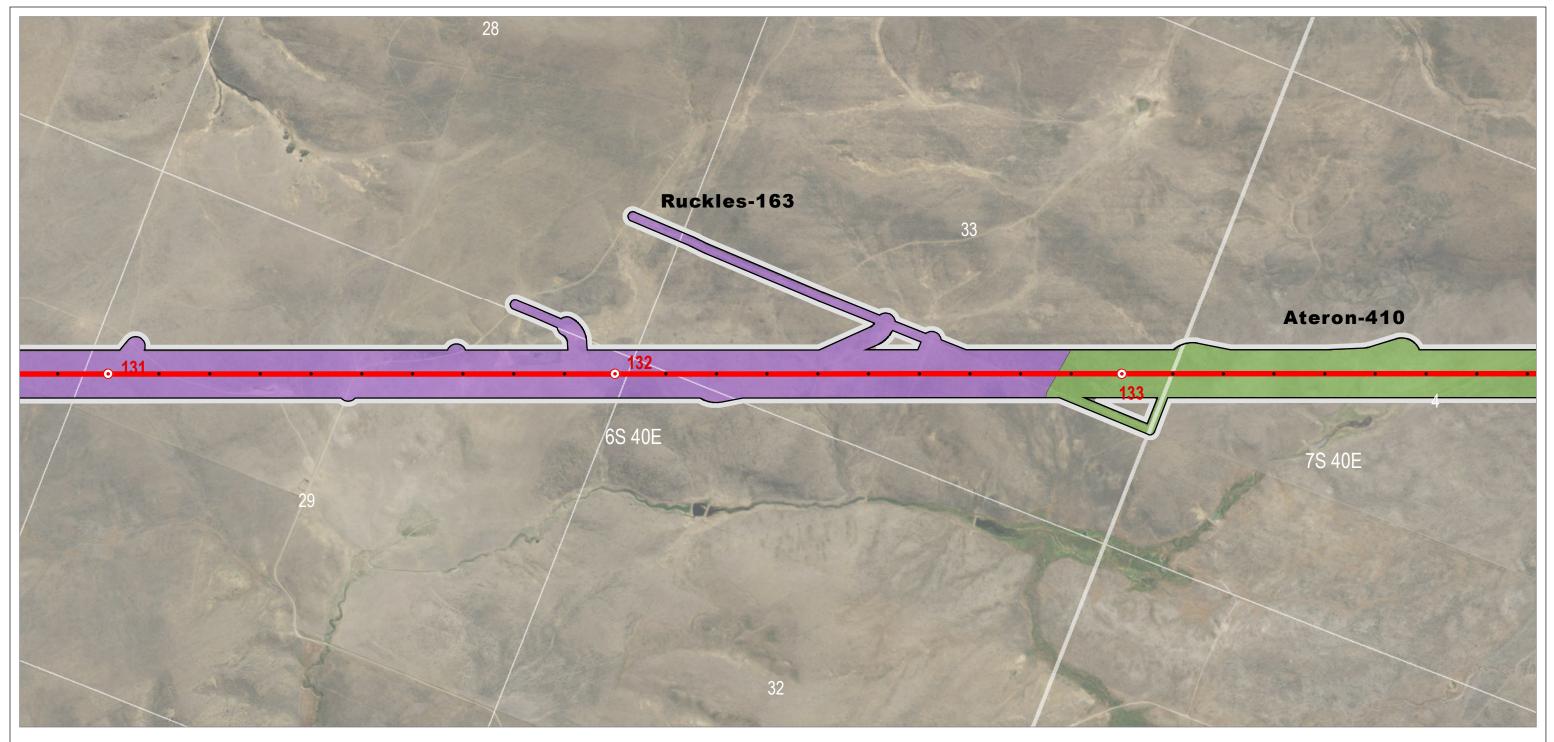
June 2017

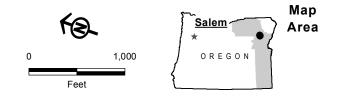


Boardman to Hemingway Transmission Line Project

## Attachment I-1 Soil Mapping Units

Proposed Route Baker County





Z:\UtilServ\Boardman\_Hemingway\Reports\002\_Oregon\_Energy\_Siting\_Council\03\_Final ASC\Exhibits\I\_Soils\Maps\Attachment\_1\_1Mapbook.mxd

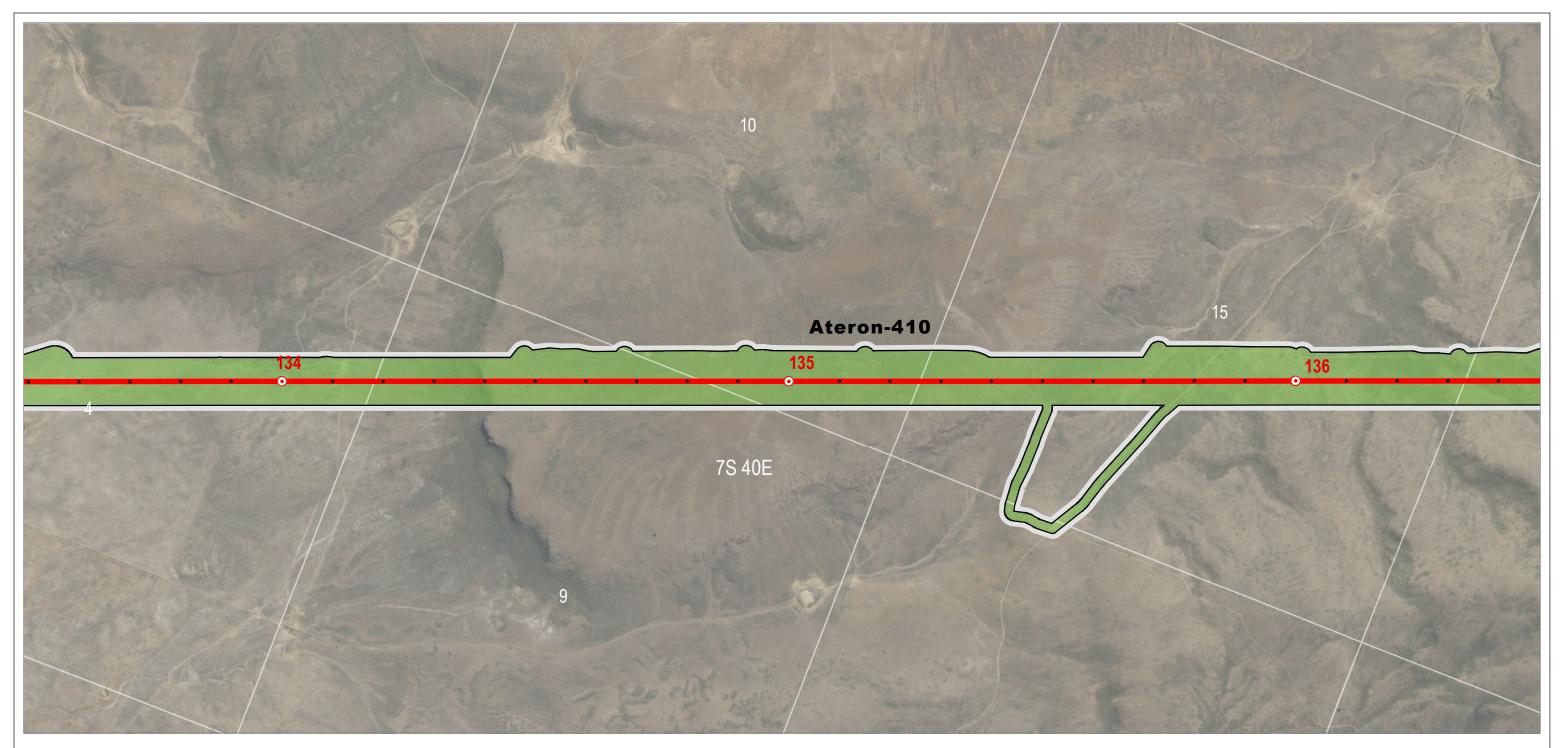
Project Features	STATSGO Soil Factors	Land Status	
Site Boundary	Ateron	Private	
Proposed Route	Ruckles		
Mileposts			
• Mile			
Tenth-mile			

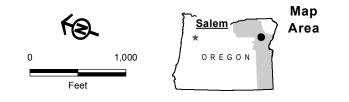


Boardman to Hemingway Transmission Line Project

## Attachment I-1 Soil Mapping Units

Proposed Route Baker County





Z:\UtilServ\Boardman\_Hemingway\Reports\002\_Oregon\_Energy\_Siting\_Council\03\_Final ASC\Exhibits\I\_Soils\Maps\Attachment\_1\_1Mapbook.mxd

Pro	ject Features	STATSGO Soil Factors	Land Status
	Site Boundary	Ateron	Private
	Proposed Route		
Mile	posts		
$\odot$	Mile		
•	Tenth-mile		

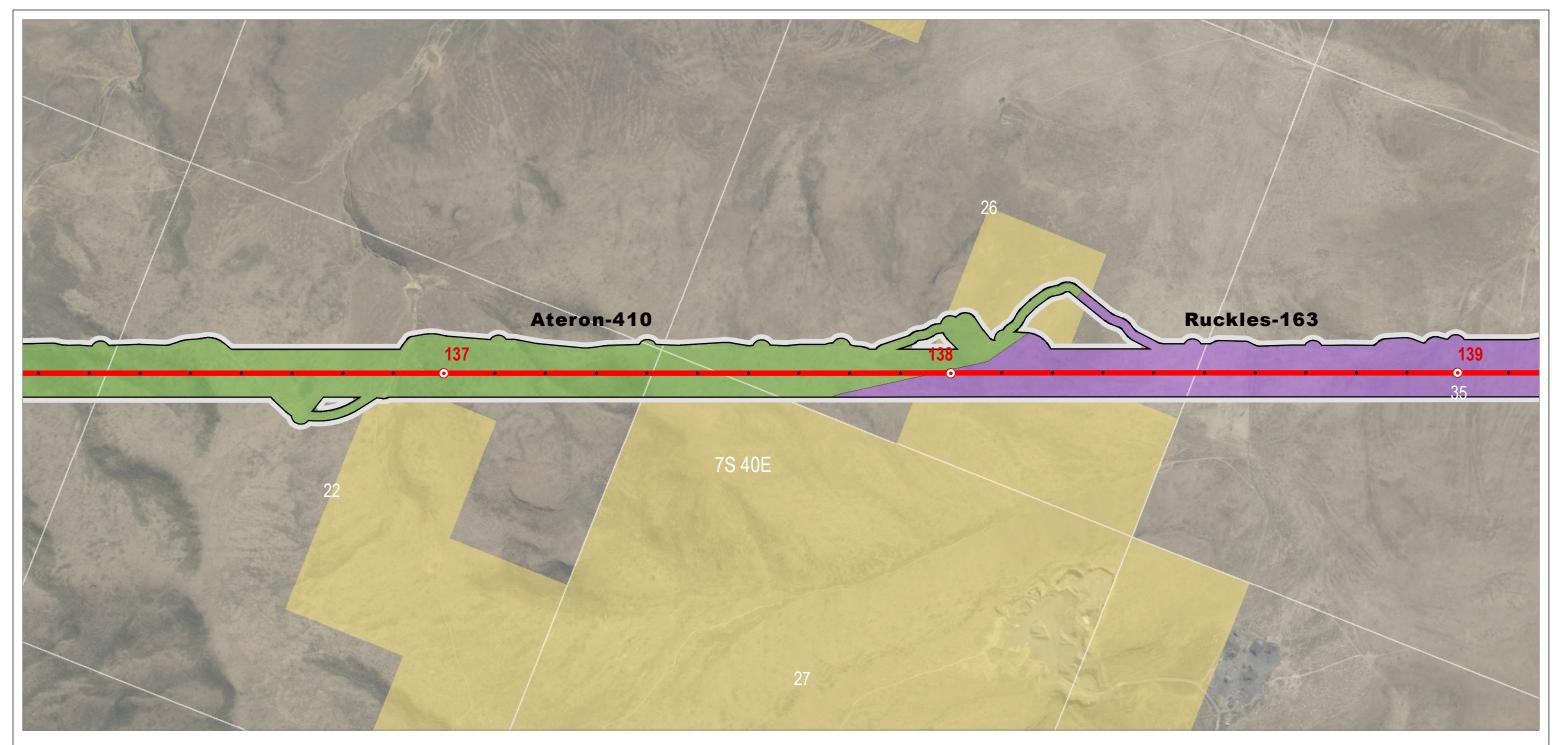
June 2017

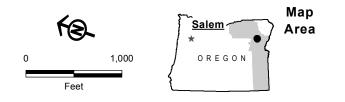


Boardman to Hemingway Transmission Line Project

## Attachment I-1 Soil Mapping Units

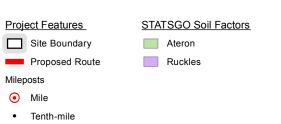
Proposed Route Baker County





 $\label{eq:linear} Z:UtilServ|Boardman_Hemingway|Reports|002_Oregon_Energy_Siting_Council|03_Final ASC|Exhibits|I_Soils|Maps|Attachment_l_1_Mapbook.mxd$ 

June 2017



Land Status

Private

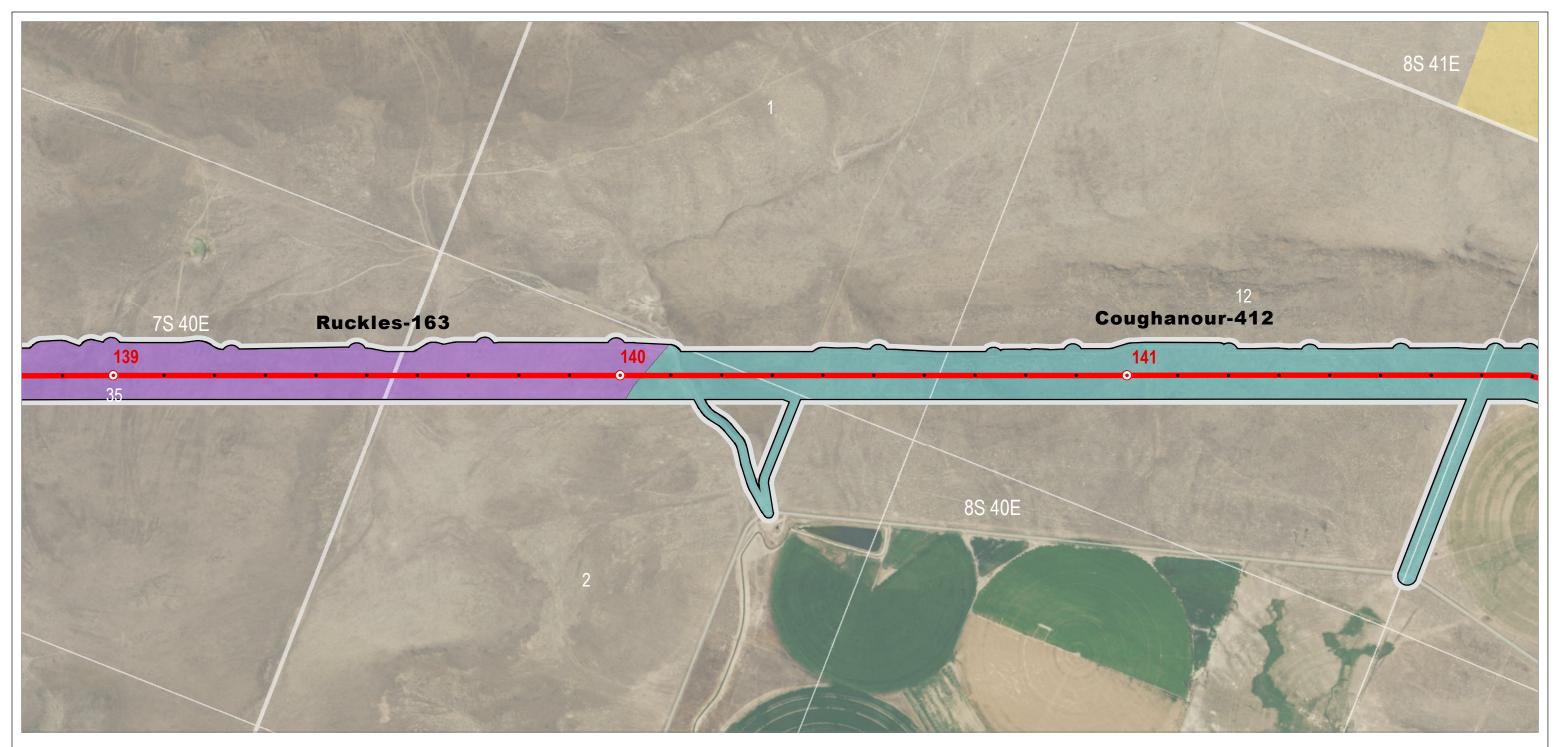
Bureau of Land Management

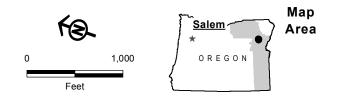


Boardman to Hemingway Transmission Line Project

#### Attachment I-1 Soil Mapping Units

Proposed Route Baker County





Z:\UtilServ\Boardman\_Hemingway\Reports\002\_Oregon\_Energy\_Siting\_Council\03\_Final ASC\Exhibits\I\_Soils\Maps\Attachment\_I\_1\_Mapbook.mxd



Tenth-mile

#### Land Status

Bureau of Land Management

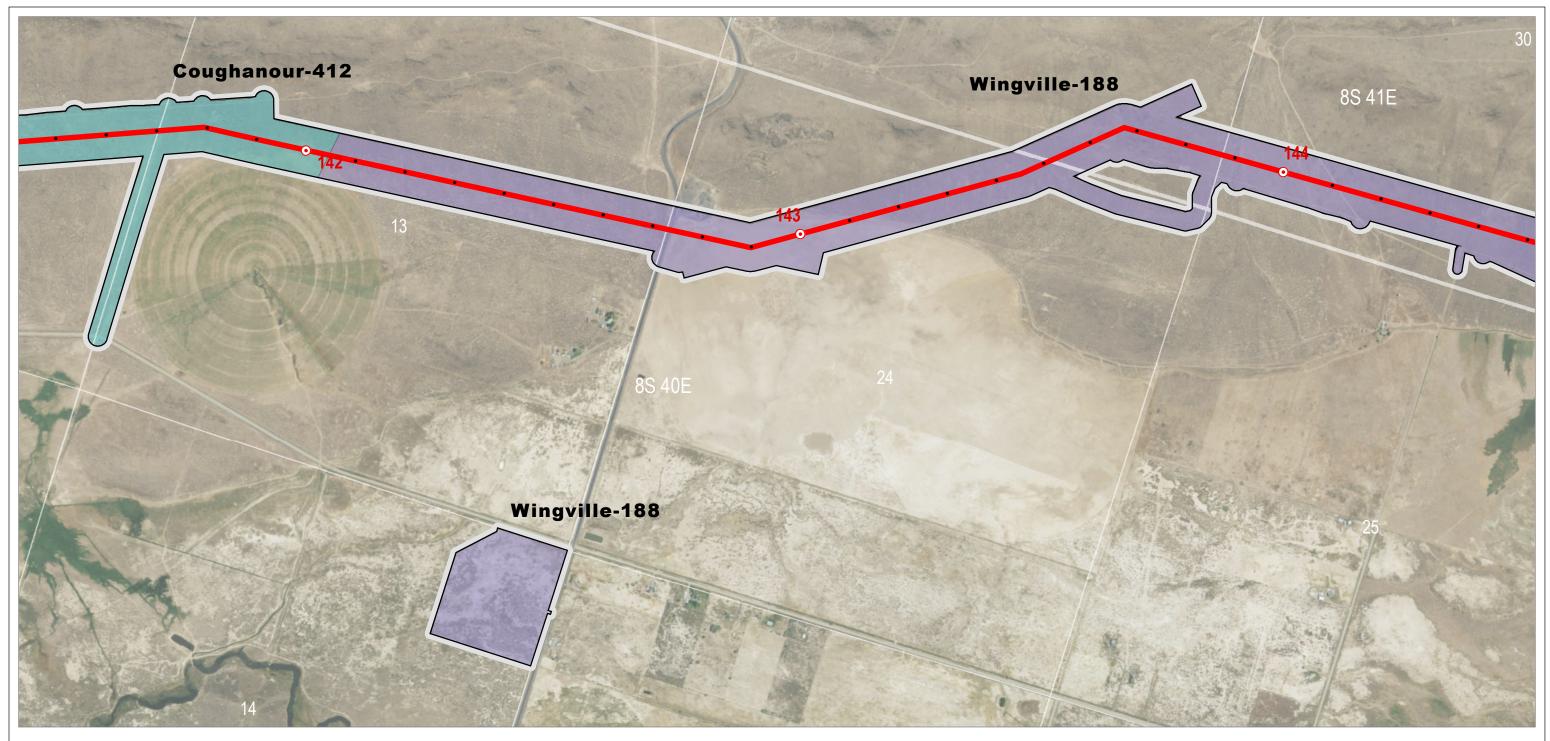
#### Private



Boardman to Hemingway Transmission Line Project

## Attachment I-1 Soil Mapping Units

Proposed Route Baker County



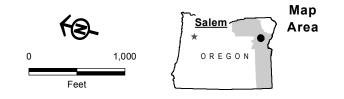
STATSGO Soil Factors

Coughanour

Wingville

Land Status

Private



Source(s): BLM, IPC, ODFW, ODOT, NPS, USDA, USFS, USGS, Ventyx, Esri, DigitalGlobe, GeoEys, Earthstar Geographics, CNES/Airbus DS, AEX, Getmapping, Aerogrid, IGN, IGP, swisstopo

 $\label{eq:constraint} Z:\timestyle=2.\time$ 

Project Features			
	Site Boundary		
-	Proposed Route		
Mileposts			
$\odot$	Mile		

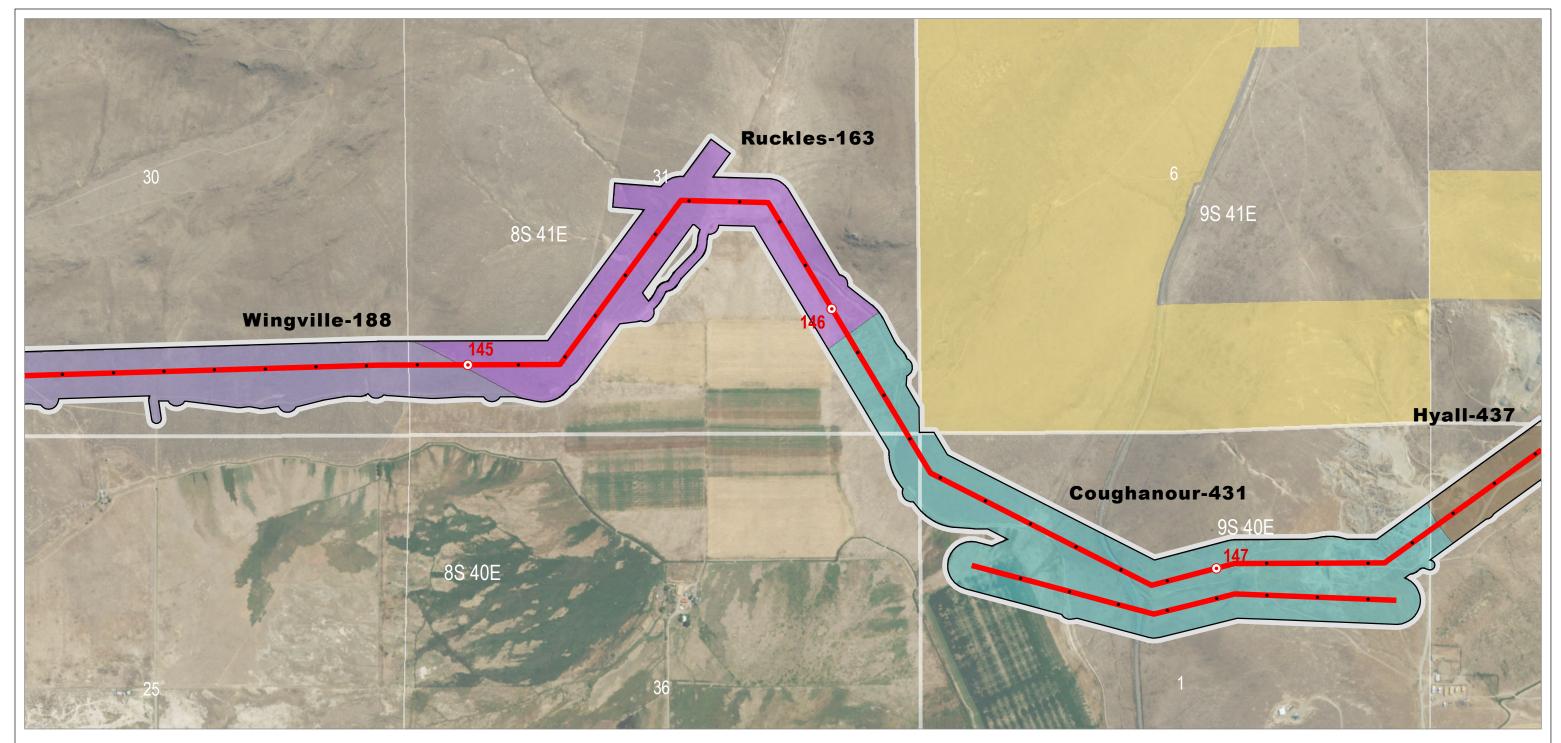
Tenth-mile

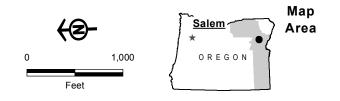


Boardman to Hemingway Transmission Line Project

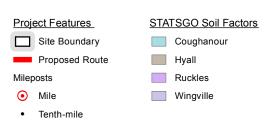
## Attachment I-1 Soil Mapping Units

Proposed Route Baker County





Z:\UtilServ\Boardman\_Hemingway\Reports\002\_Oregon\_Energy\_Siting\_Council\03\_Final ASC\Exhibits\\_Soils\Maps\Attachment\_I\_1\_Mapbook.mxd



#### Land Status

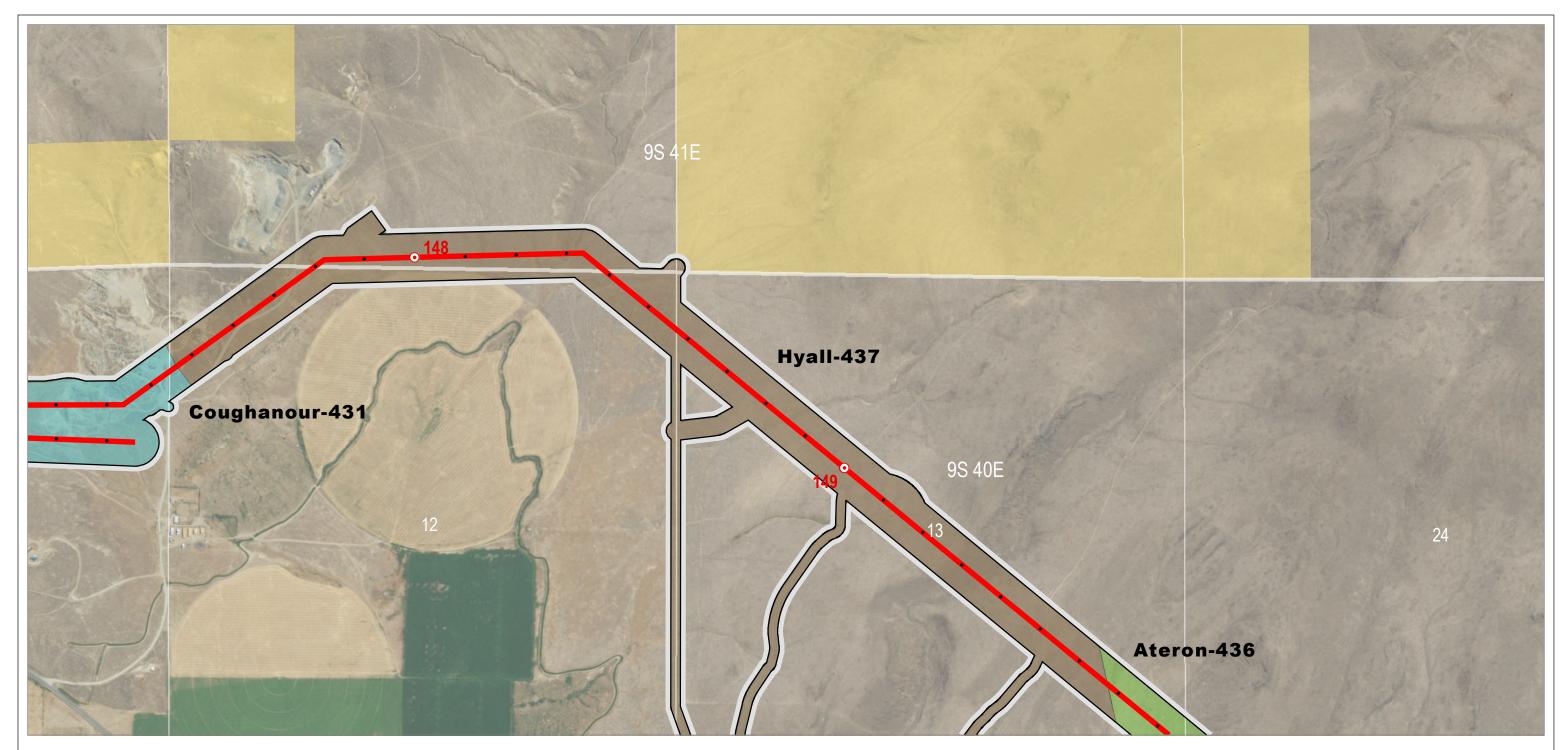
- Bureau of Land Management
- Private

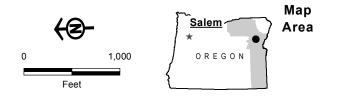


Boardman to Hemingway Transmission Line Project


## Attachment I-1 Soil Mapping Units

Proposed Route Baker County





Z:\UtilServ\Boardman\_Hemingway\Reports\002\_Oregon\_Energy\_Siting\_Council\03\_Final ASC\Exhibits\\_Soils\Maps\Attachment\_I\_1\_Mapbook.mxd



#### Land Status

Bureau of Land Management

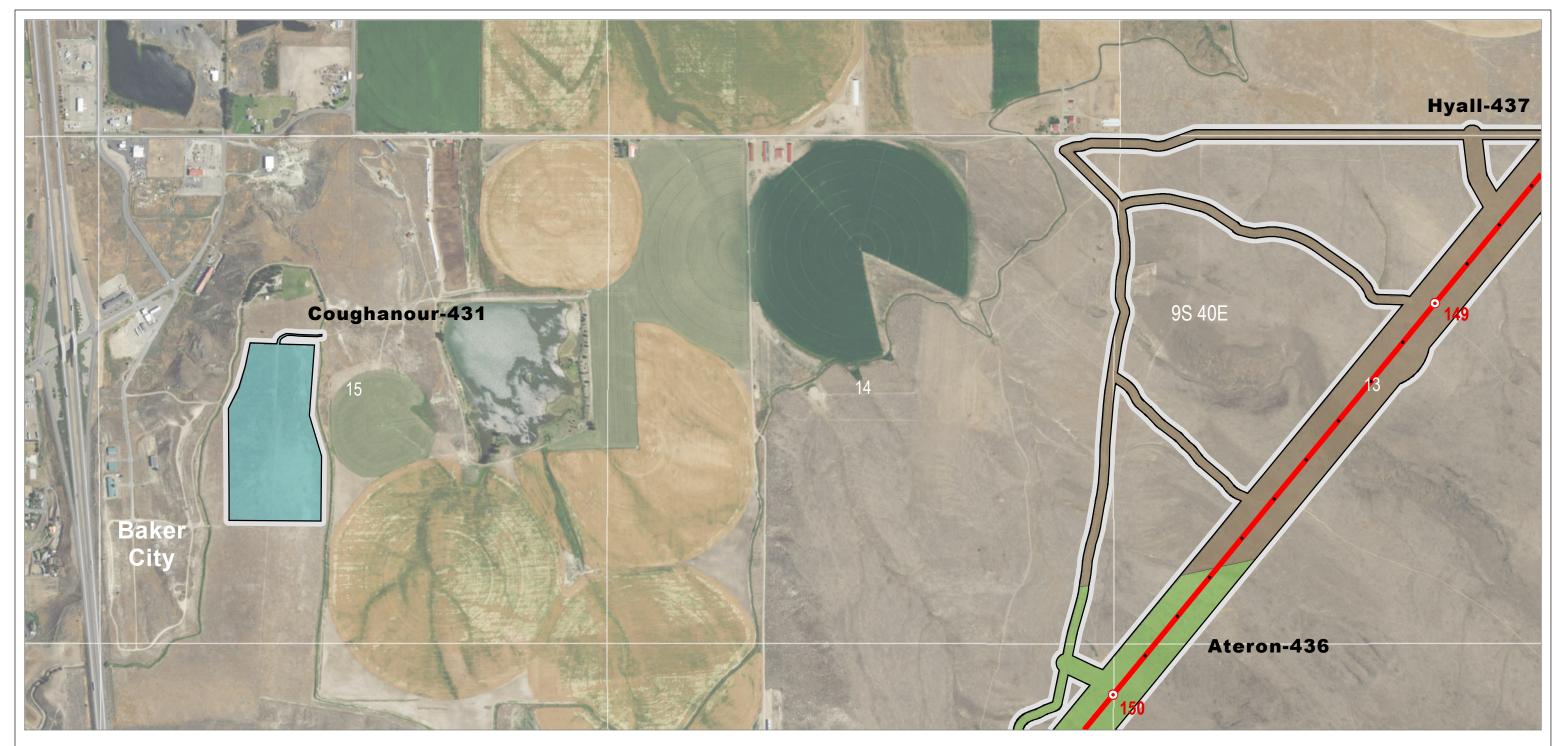


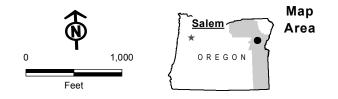


Boardman to Hemingway Transmission Line Project

## Attachment I-1 Soil Mapping Units

Proposed Route Baker County





Z:\UtilServ\Boardman\_Hemingway\Reports\002\_Oregon\_Energy\_Siting\_Council\03\_Final ASC\Exhibits\\_Soils\Maps\Attachment\_I\_1\_Mapbook.mxd

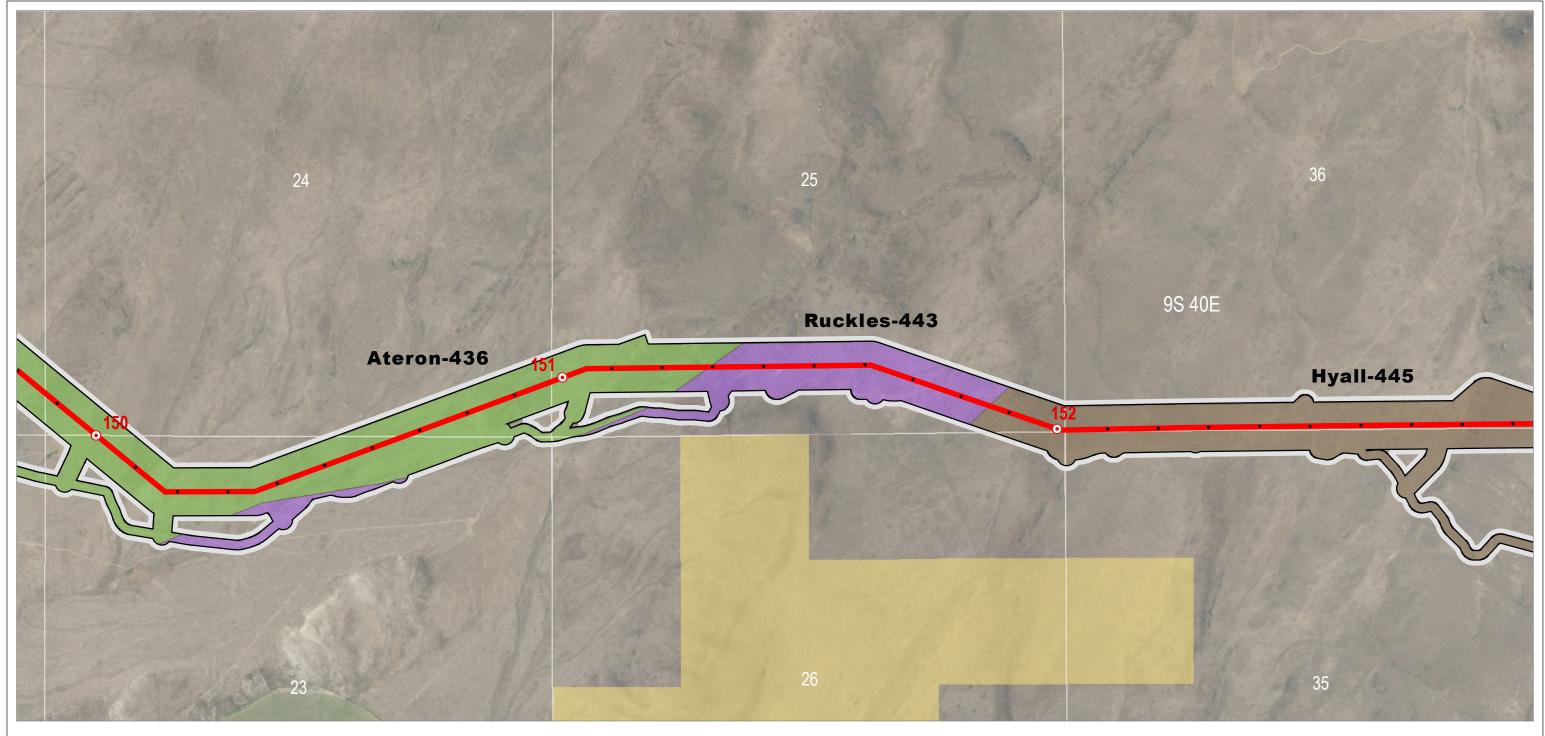


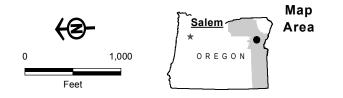


Boardman to Hemingway Transmission Line Project


## Attachment I-1 Soil Mapping Units

Proposed Route Baker County





Z:\UtilServ\Boardman\_Hemingway\Reports\002\_Oregon\_Energy\_Siting\_Council\03\_Final ASC\Exhibits\\_Soils\Maps\Attachment\_I\_1\_Mapbook.mxd



#### Land Status

Bureau of Land Management

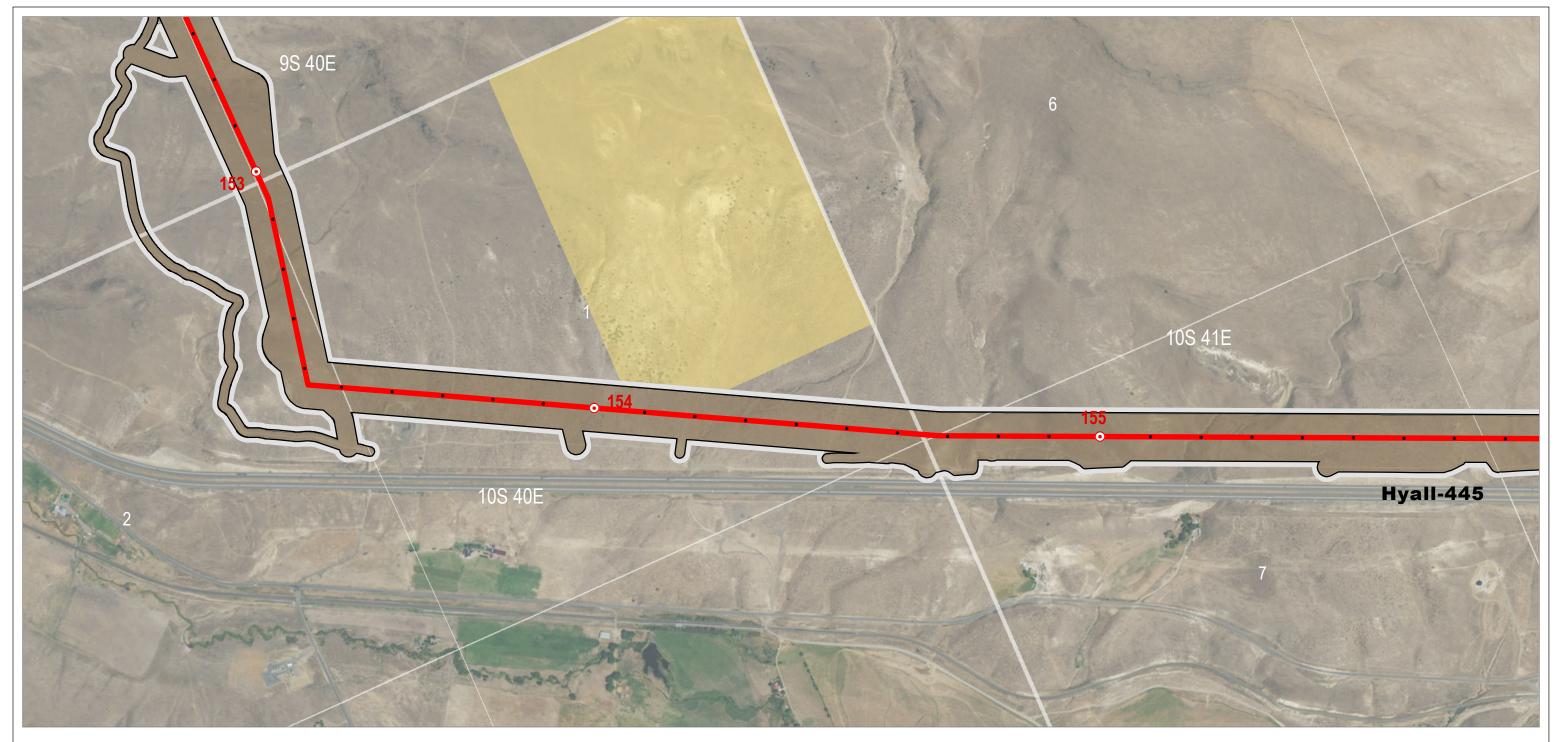
#### Private

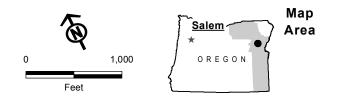


Boardman to Hemingway Transmission Line Project

## Attachment I-1 Soil Mapping Units

Proposed Route Baker County





 $\label{eq:listerv} Z:\listerv\label{eq:listerv} Identify and the set of the$ 

## Project Features STATSGO Soil Factors Site Boundary Hyall Proposed Route Hileposts

Mile

Tenth-mile

#### Land Status

Bureau of Land Management

Private

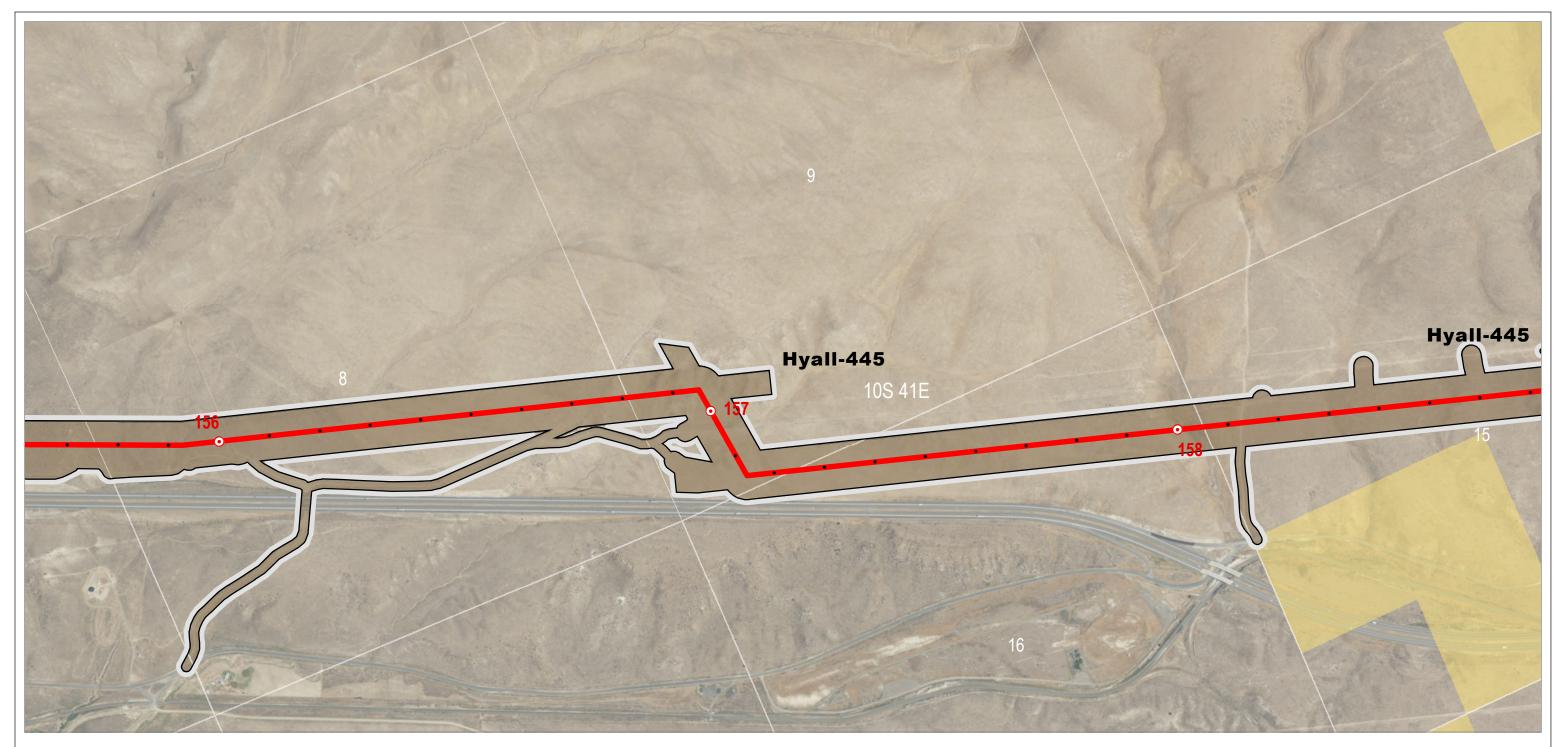
June 2017



Boardman to Hemingway Transmission Line Project

## Attachment I-1 Soil Mapping Units

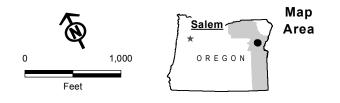
Proposed Route Baker County



Land Status

Private

Bureau of Land Management



Source(s): BLM, IPC, ODFW, ODOT, NPS, USDA, USFS, USGS, Ventyx, Esri, DigitalGlobe, GeoEys, Earthstar Geographics, CNES/Airbus DS, AEX, Getmapping, Aerogrid, IGN, IGP, swisstopo

Z:\UtilServ\Boardman\_Hemingway\Reports\002\_Oregon\_Energy\_Siting\_Council\03\_Final ASC\Exhibits\I\_Soils\Maps\Attachment\_1\_1Mapbook.mxd

# Project Features STAT SGO Soil Factors Site Boundary Hyall Proposed Route Hileposts Mile Mile

Tenth-mile

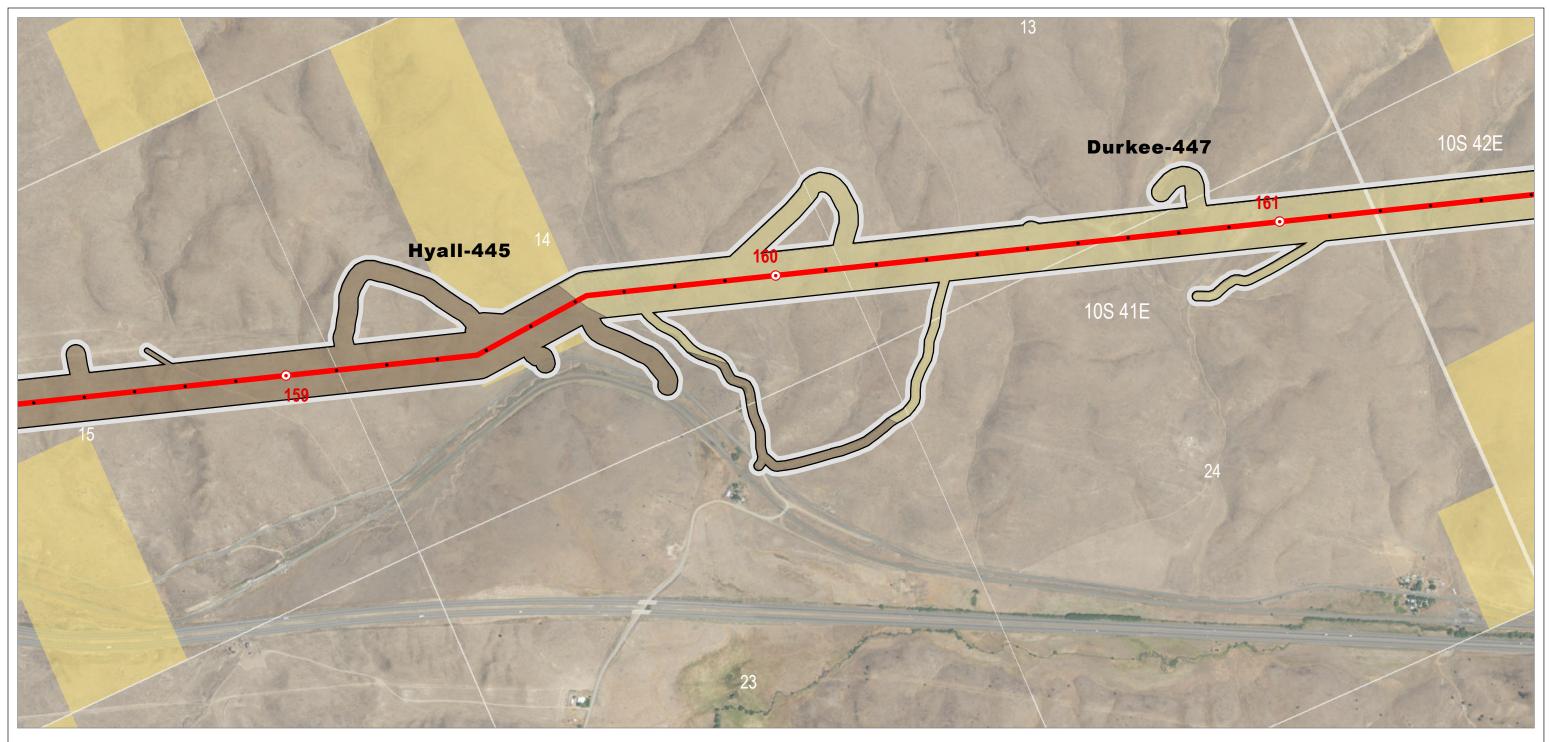
#### June 2017

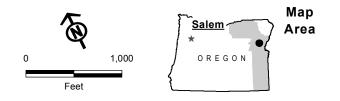


Boardman to Hemingway Transmission Line Project

## Attachment I-1 Soil Mapping Units

Proposed Route Baker County





 $\label{eq:linear} Z:\lineardman_Hemingway\end{tabular} Reports\002\_Oregon\_Energy\_Siting\_Council\03\_Final ASC\Exhibits\Soils\Maps\Attachment\_I_1_Mapbook.mxd$ 



Tenth-mile

Land Status

Bureau of Land Management

Private

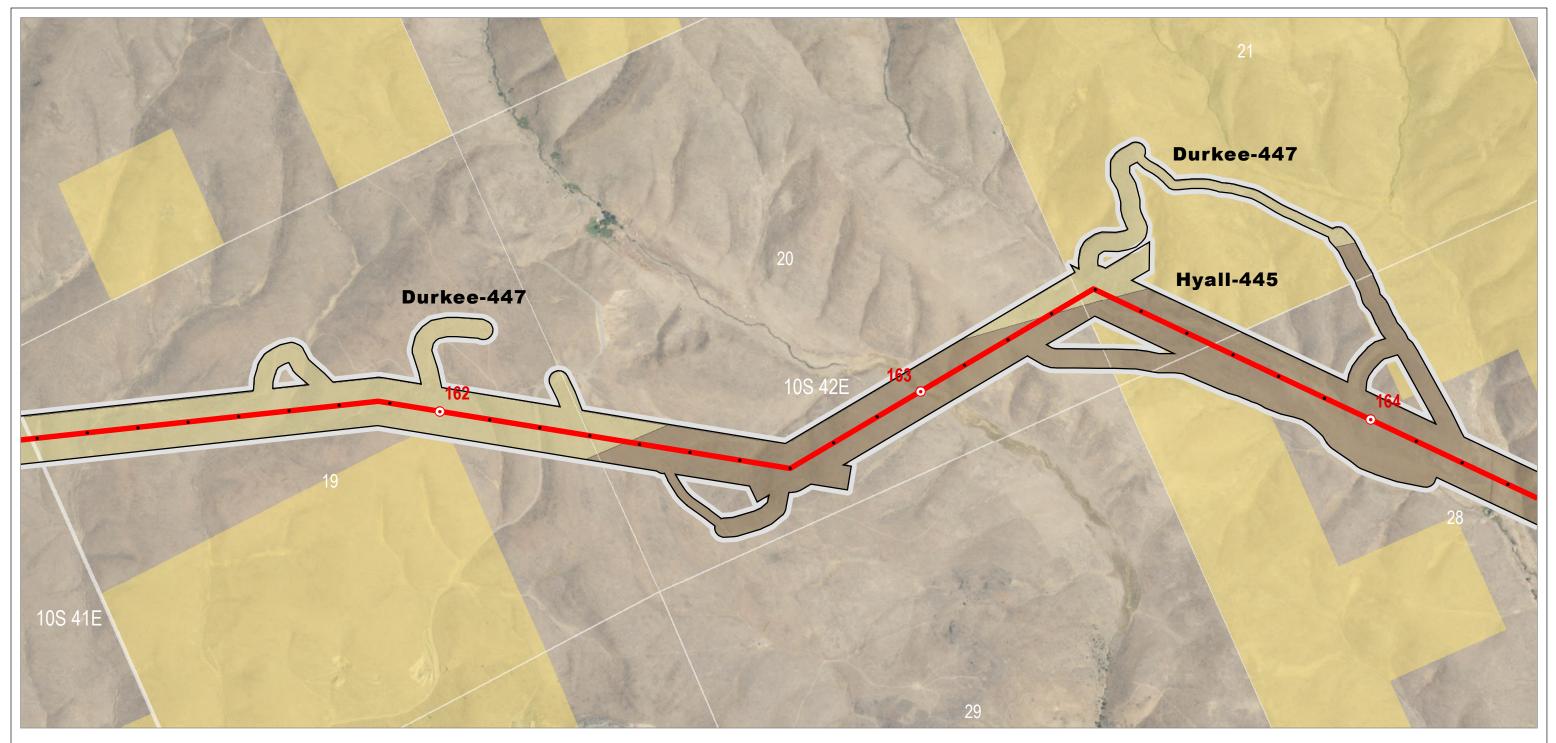
June 2017

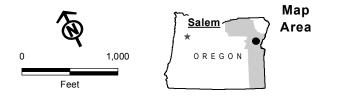


Boardman to Hemingway Transmission Line Project

## Attachment I-1 Soil Mapping Units

Proposed Route Baker County





Z:\UtilServ\Boardman\_Hemingway\Reports\002\_Oregon\_Energy\_Siting\_Council\03\_Final ASC\Exhibits\\_Soils\Maps\Attachment\_I\_1\_Mapbook.mxd

#### Project Features Site Boundary Proposed Route Mileposts

Mile

Tenth-mile

## STATSGO Soil Factors

Durkee

#### e

## Land Status



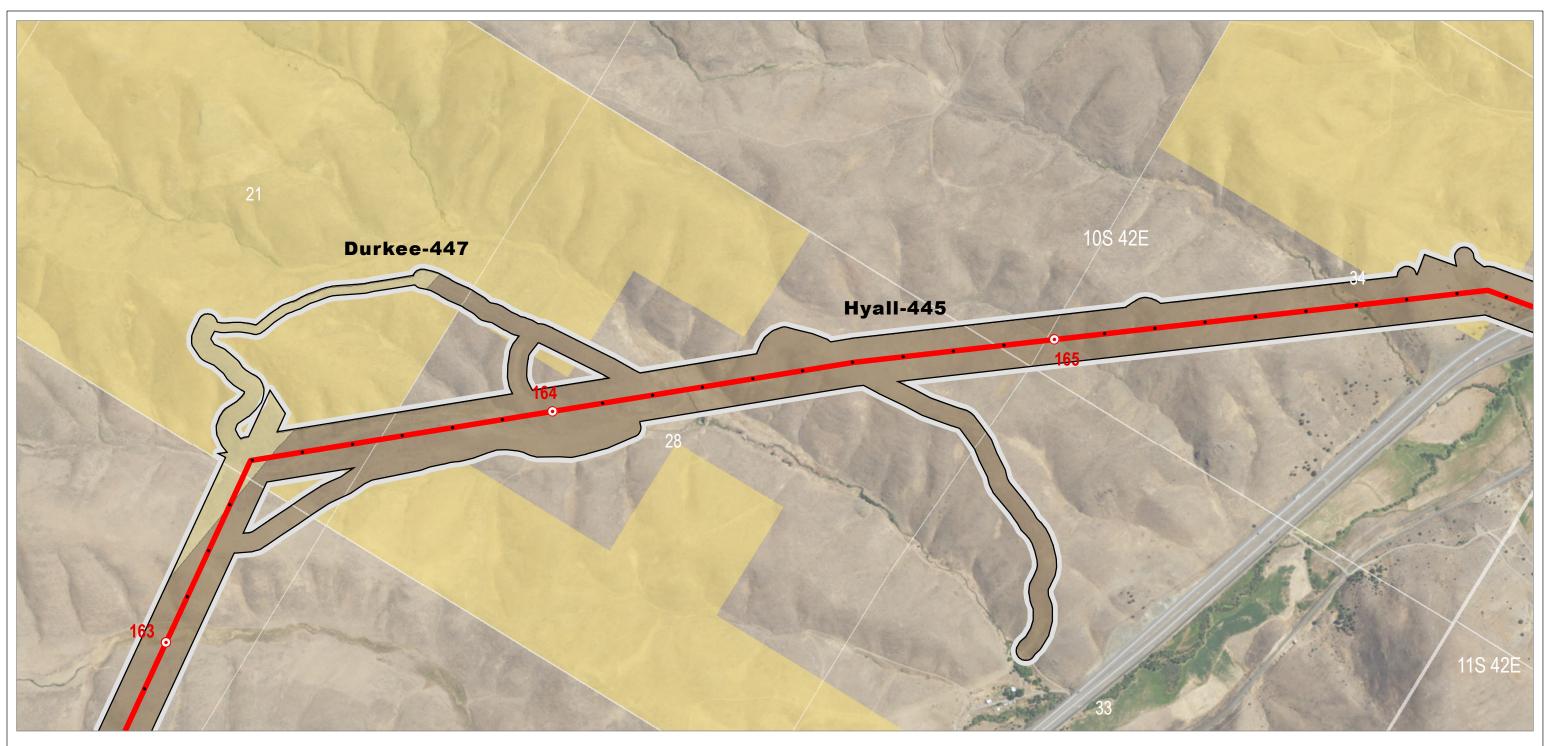
Private

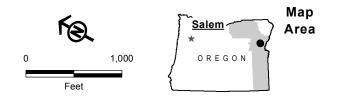


Boardman to Hemingway Transmission Line Project


## Attachment I-1 Soil Mapping Units

Proposed Route Baker County





 $\label{eq:linear} Z:\lineardman_Hemingway\end{tabular} Reports\002\_Oregon\_Energy\_Siting\_Council\03\_Final ASC\Exhibits\Soils\Maps\Attachment\_I_1_Mapbook.mxd$ 



Tenth-mile

#### Land Status

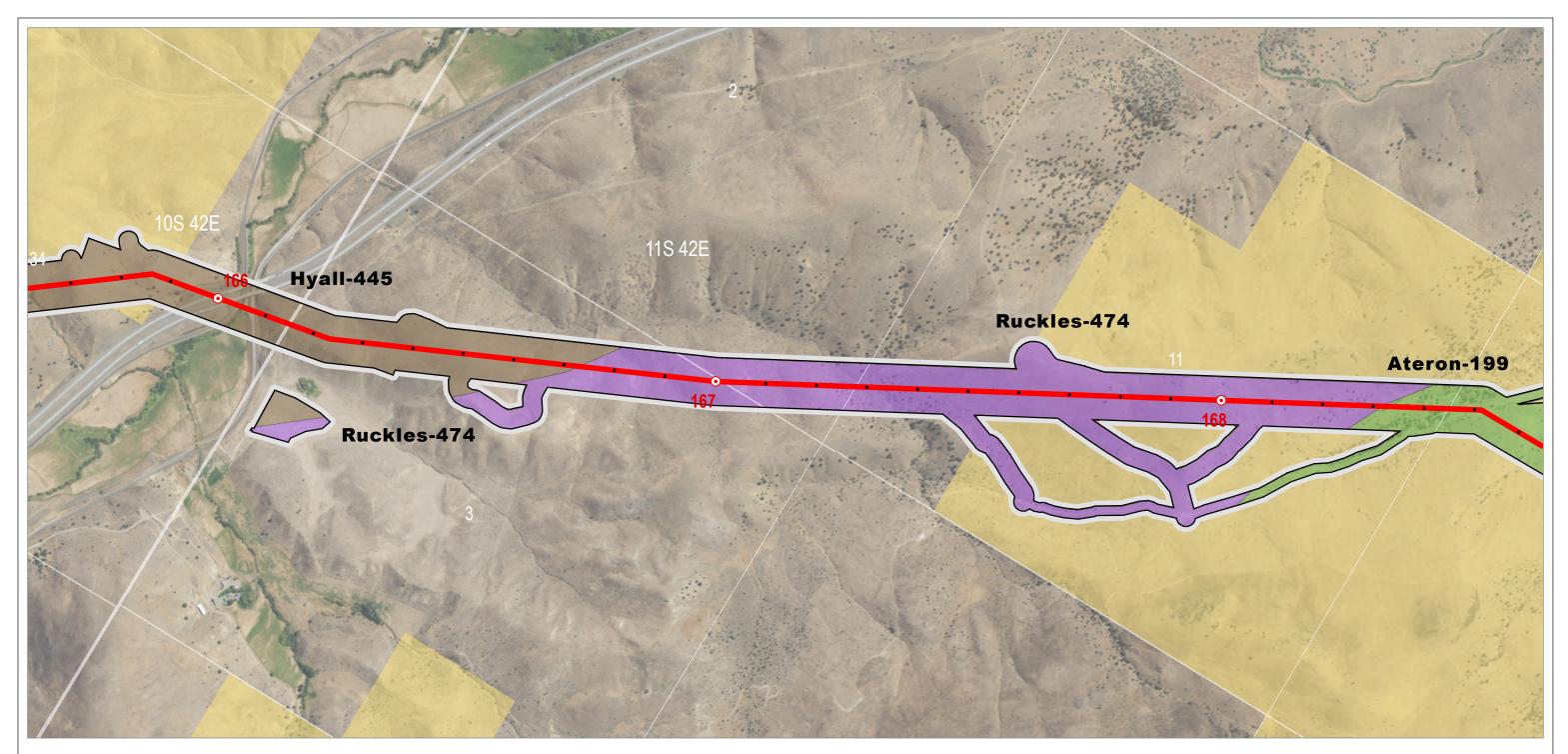
- Bureau of Land Management
- Private

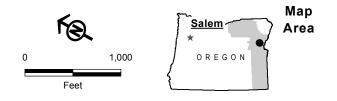


Boardman to Hemingway Transmission Line Project

## Attachment I-1 Soil Mapping Units

Proposed Route Baker County





Z:\UtilServ\Boardman\_Hemingway\Reports\002\_Oregon\_Energy\_Siting\_Council\03\_Final ASC\Exhibits\\_Soils\Maps\Attachment\_I\_1\_Mapbook.mxd



#### Land Status

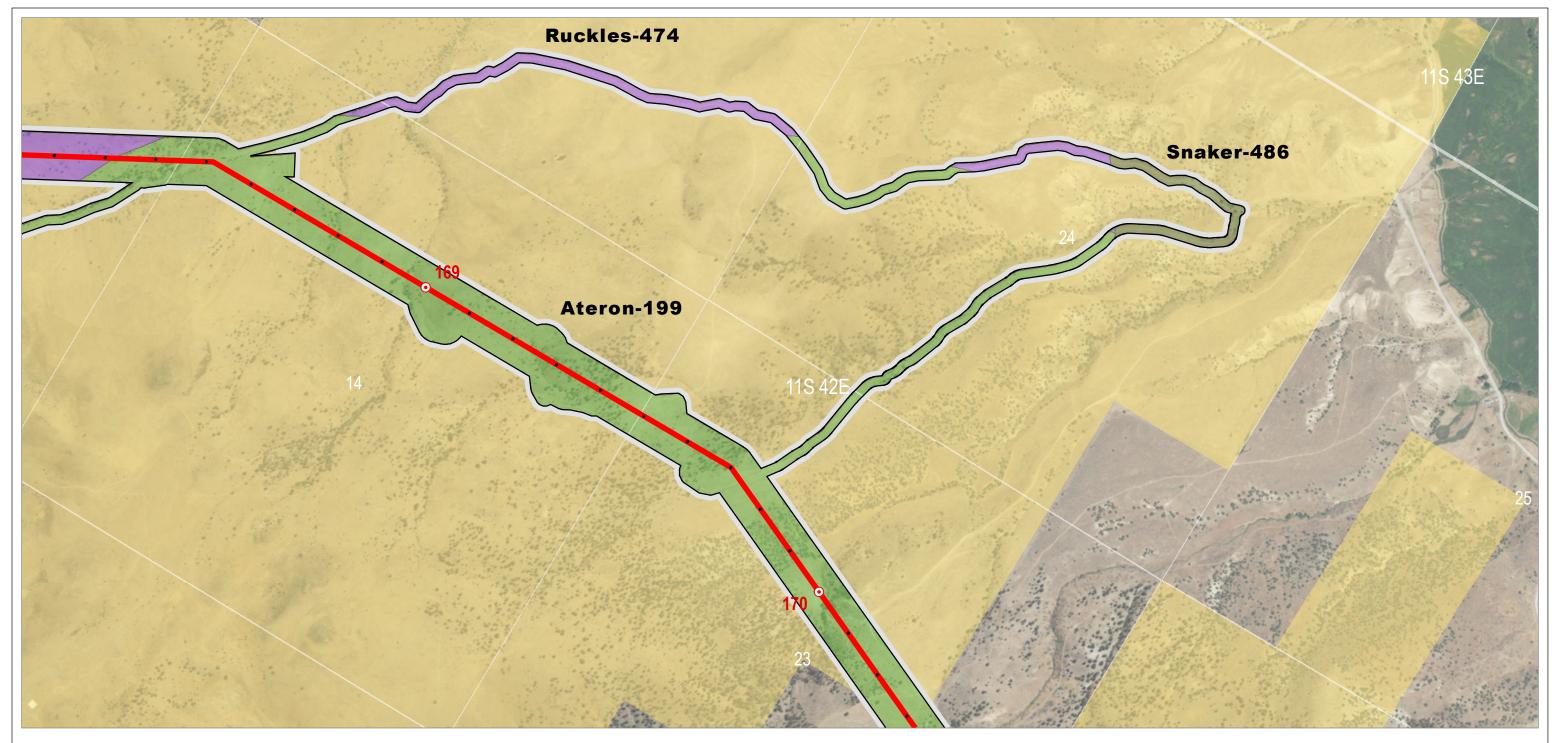
- Bureau of Land Management
- Private

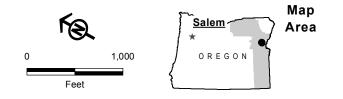


Boardman to Hemingway Transmission Line Project

## Attachment I-1 Soil Mapping Units

Proposed Route Baker County





Z:\UtilServ\Boardman\_Hemingway\Reports\002\_Oregon\_Energy\_Siting\_Council\03\_Final ASC\Exhibits\\_Soils\Maps\Attachment\_I\_1\_Mapbook.mxd



#### Land Status

Bureau of Land Management

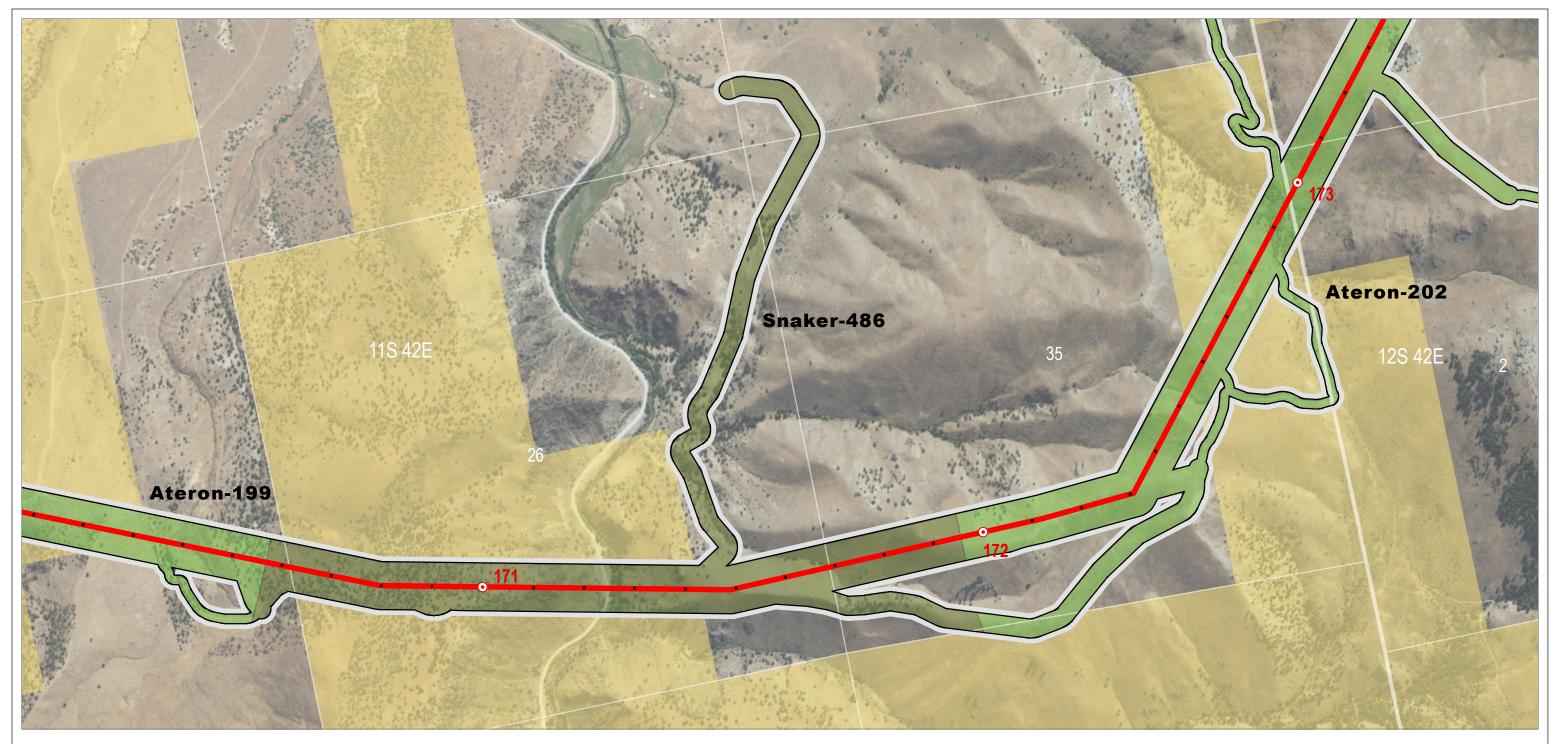
#### Private



Boardman to Hemingway Transmission Line Project

## Attachment I-1 Soil Mapping Units

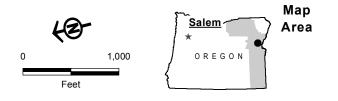
Proposed Route Baker County



STATSGO Soil Factors

Ateron

Snaker



Source(s): BLM, IPC, ODFW, ODOT, NPS, USDA, USFS, USGS, Ventyx, Esri, DigitalGlobe, GeoEys, Earthstar Geographics, CNES/Airbus DS, AEX, Getmapping, Aerogrid, IGN, IGP, swisstopo

 $\label{eq:linear} Z:\lineardman_Hemingway\end{tabular} Reports\002\_Oregon\_Energy\_Siting\_Council\03\_Final ASC\Exhibits\Soils\Maps\Attachment\_I_1_Mapbook.mxd$ 



#### Land Status

Bureau of Land Management

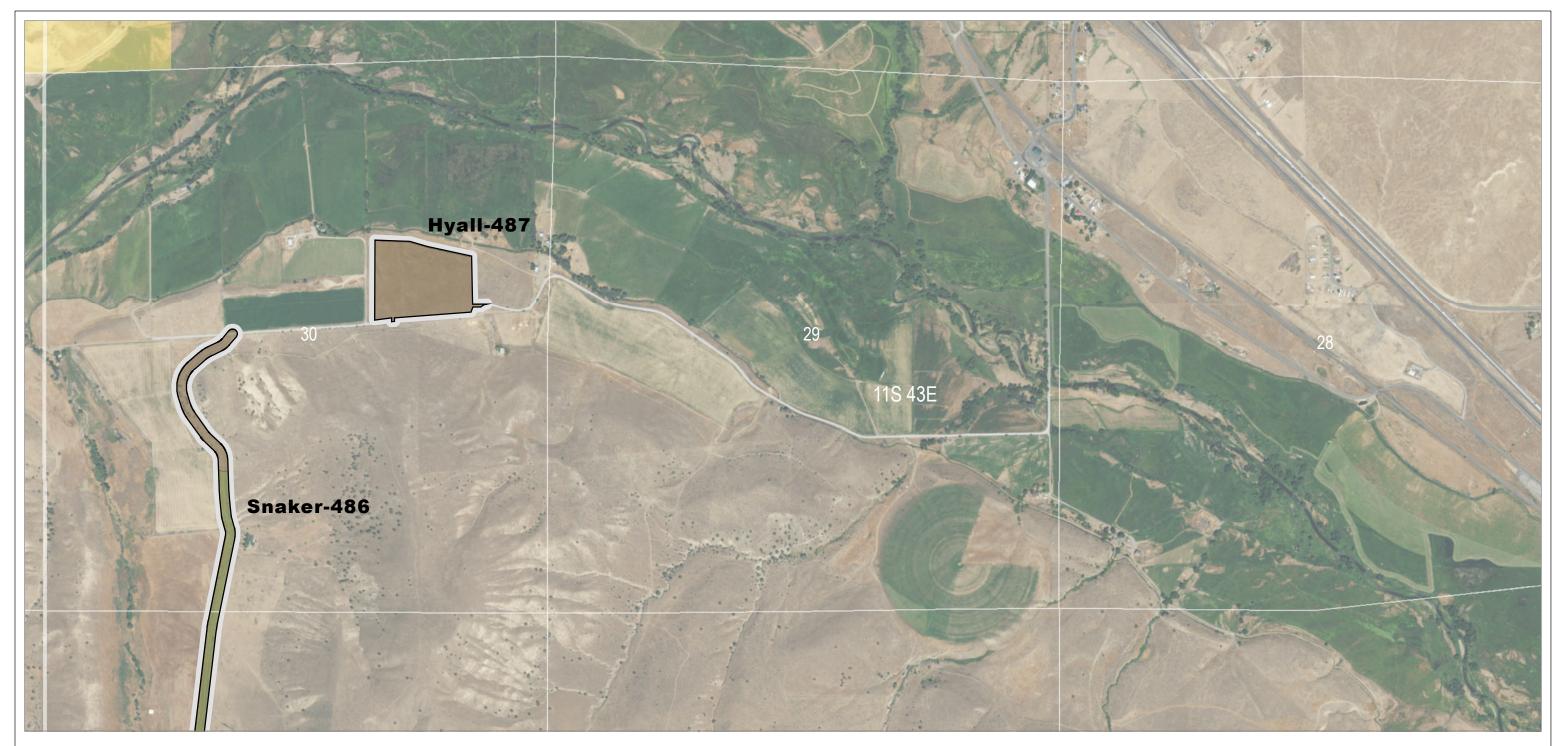
#### Private

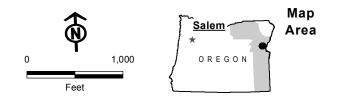


Boardman to Hemingway Transmission Line Project

## Attachment I-1 Soil Mapping Units

Proposed Route Baker County





 $\label{eq:linear} Z:\lineardman_Hemingway\end{tabular} Reports\002\_Oregon\_Energy\_Siting\_Council\03\_Final ASC\Exhibits\Soils\Maps\Attachment\_I_1_Mapbook.mxd$ 

Project Features Site Boundary STATSGO Soil Factors
Hyall
Snaker

Land Status

Bureau of Land Management

Private

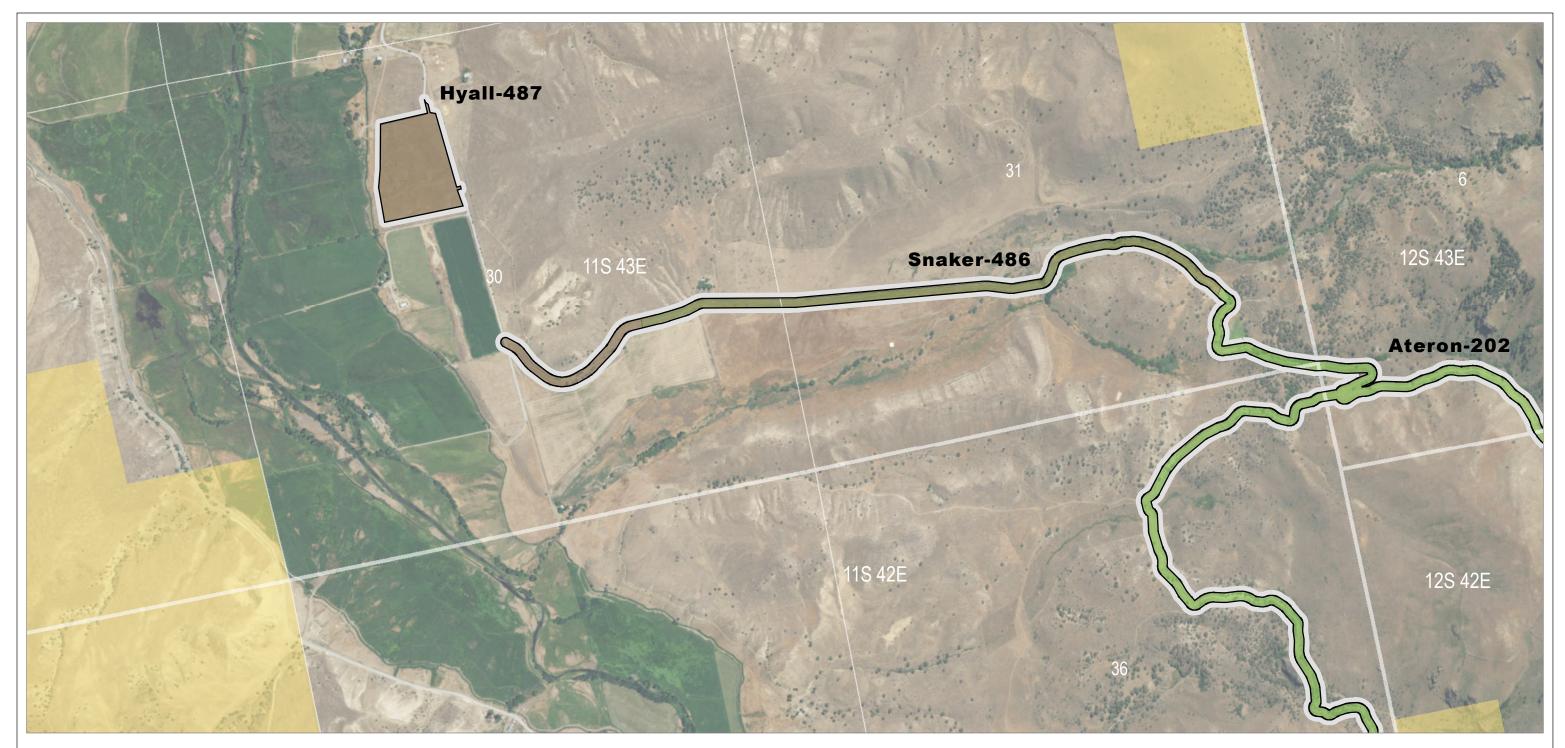
June 2017

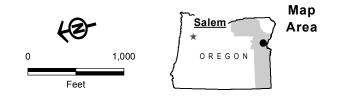


Boardman to Hemingway Transmission Line Project

## Attachment I-1 Soil Mapping Units

Proposed Route Baker County





 $\label{eq:linear} Z:\lineardman_Hemingway\end{tabular} Reports\002\_Oregon\_Energy\_Siting\_Council\03\_Final ASC\Exhibits\Soils\Maps\Attachment\_I_1_Mapbook.mxd$ 

Project Features Site Boundary STATSGO Soil Factors
Ateron
Hyall

Snaker

Land Status

Bureau of Land Management

Private

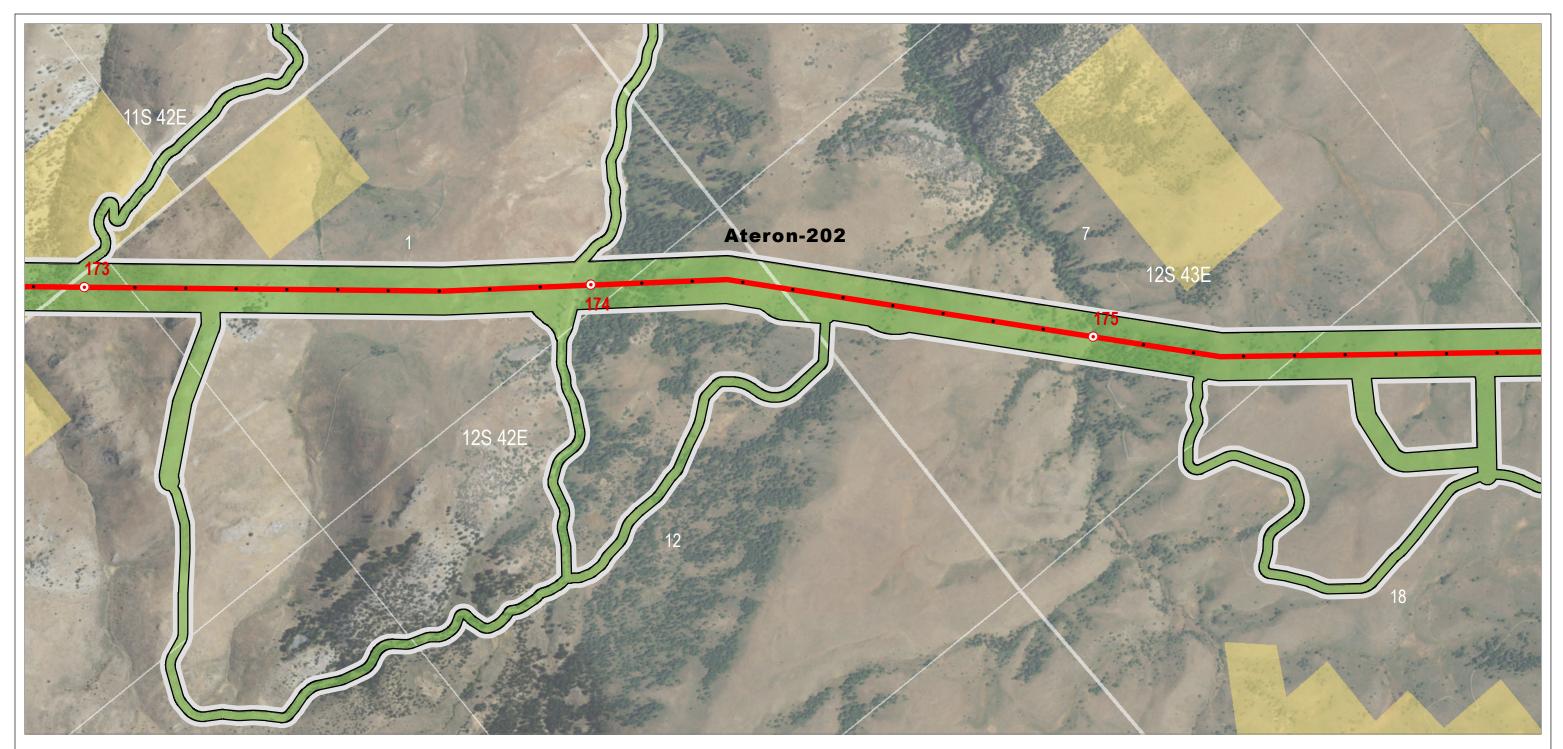
June 2017



Boardman to Hemingway Transmission Line Project

## Attachment I-1 Soil Mapping Units

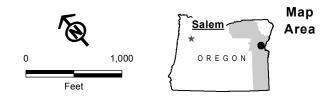
Proposed Route Baker County



Land Status

Private

Bureau of Land Management



Source(s): BLM, IPC, ODFW, ODOT, NPS, USDA, USFS, USGS, Ventyx, Esri, DigitalGlobe, GeoEys, Earthstar Geographics, CNES/Airbus DS, AEX, Getmapping, Aerogrid, IGN, IGP, swisstopo

 $\label{eq:linear} Z:\lineardman_Hemingway\end{tabular} Reports\002\_Oregon\_Energy\_Siting\_Council\03\_Final ASC\Exhibits\Soils\Maps\Attachment\_I_1_Mapbook.mxd$ 



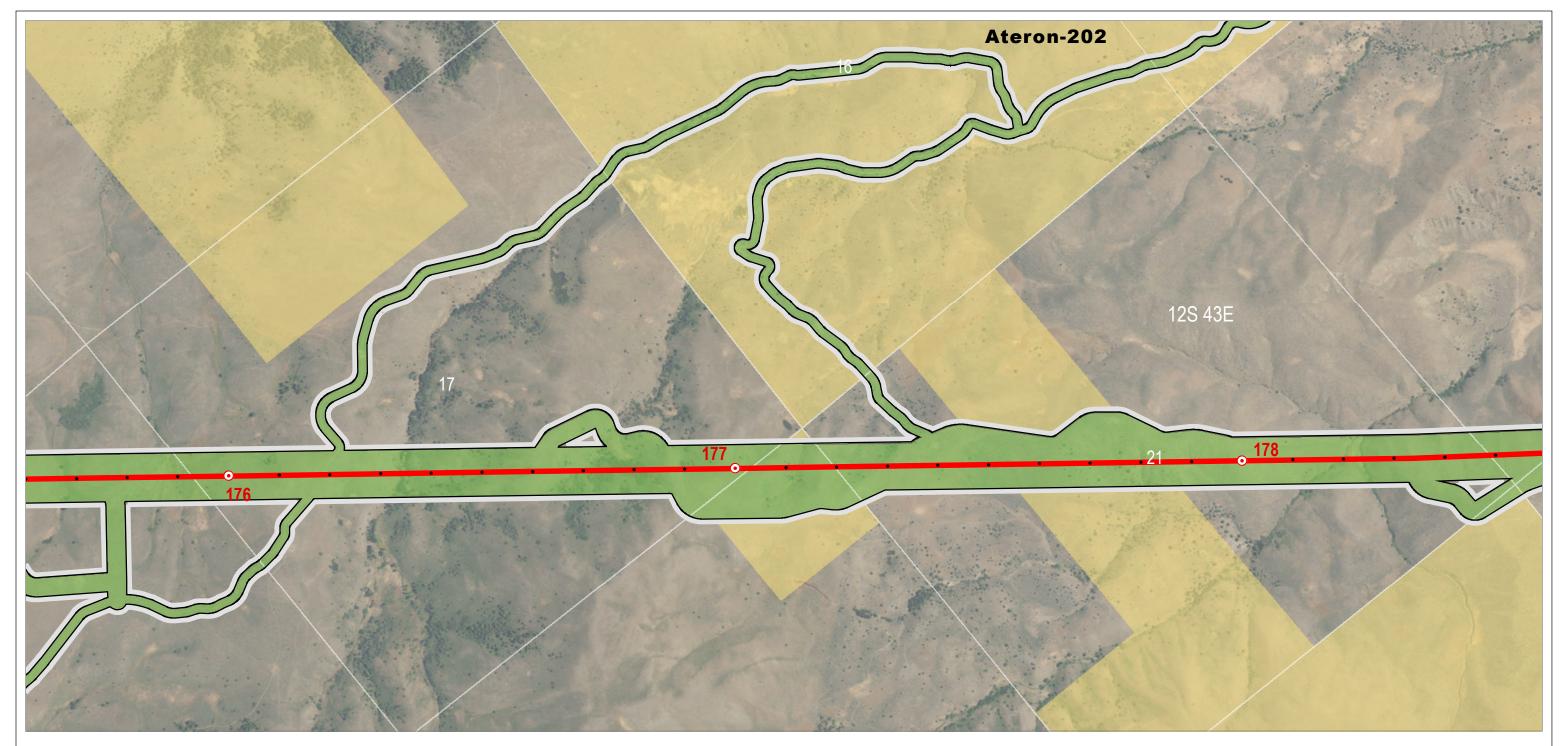
Tenth-mile

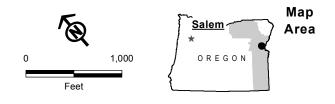


Boardman to Hemingway Transmission Line Project

## Attachment I-1 Soil Mapping Units

Proposed Route Baker County





 $\label{eq:linear} Z:\lineardman_Hemingway\end{tabular} Reports\002\_Oregon\_Energy\_Siting\_Council\03\_Final ASC\Exhibits\Soils\Maps\Attachment\_I_1_Mapbook.mxd$ 

## Project Features STATSGO Soil Factors Site Boundary Ateron Proposed Route Mileposts Mile Mile

Tenth-mile

Land Status

Bureau of Land Management

Private

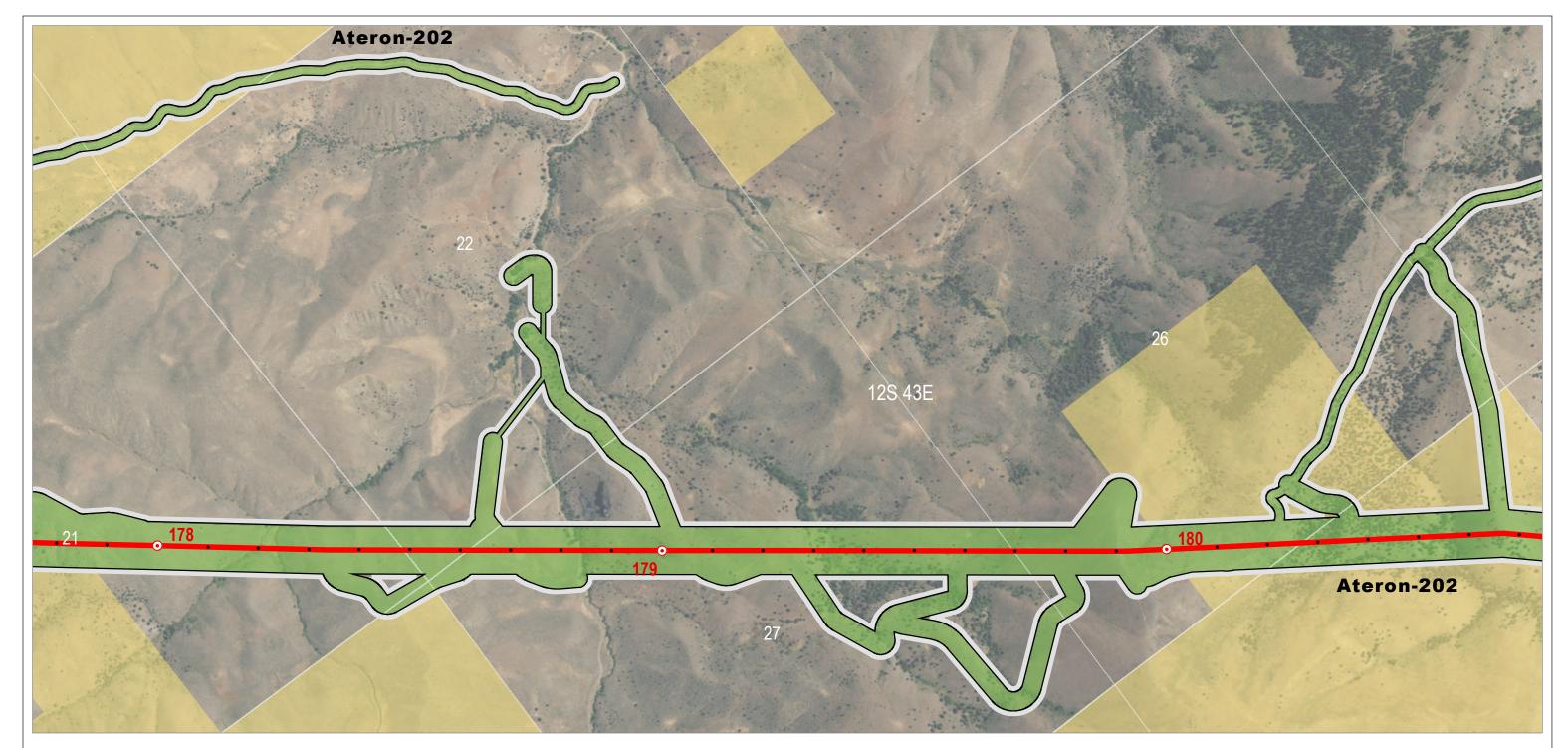
June 2017

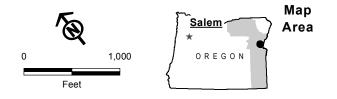


Boardman to Hemingway Transmission Line Project

## Attachment I-1 Soil Mapping Units

Proposed Route Baker County





 $\label{eq:linear} Z:\lineardman_Hemingway\end{tabular} Reports\002\_Oregon\_Energy\_Siting\_Council\03\_Final ASC\Exhibits\Soils\Maps\Attachment\_I_1_Mapbook.mxd$ 

#### Project Features STATSGO Soil Factors Site Boundary Proposed Route Mileposts

Mile

Tenth-mile

#### Ateron

#### Land Status

Bureau of Land Management

Private

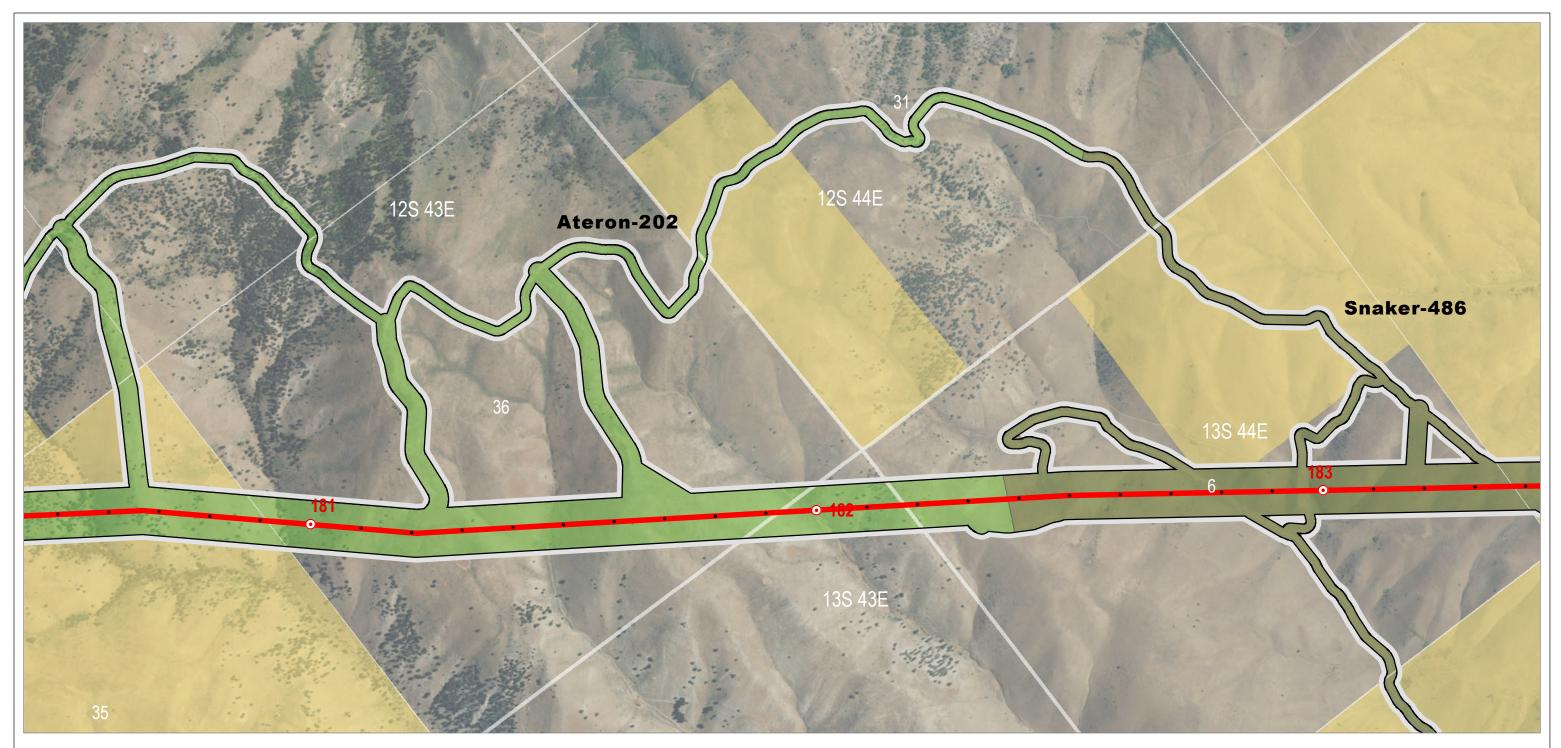
June 2017

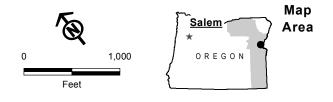


Boardman to Hemingway Transmission Line Project

## Attachment I-1 Soil Mapping Units

Proposed Route Baker County





 $\label{eq:linear} Z:\lineardman_Hemingway\end{tabular} Reports\002\_Oregon\_Energy\_Siting\_Council\03\_Final ASC\Exhibits\Soils\Maps\Attachment\_I_1_Mapbook.mxd$ 



Land Status

Bureau of Land Management

Private

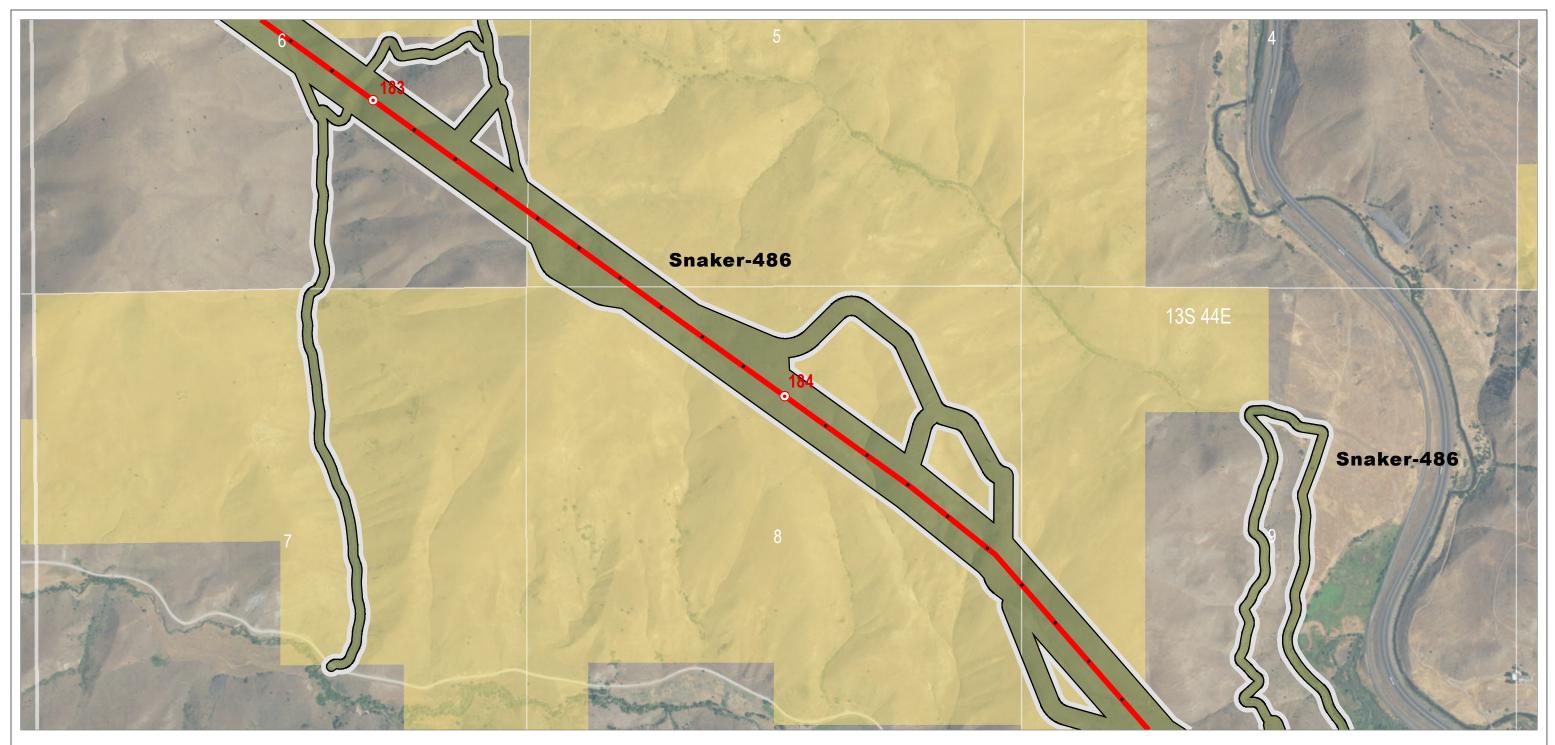
June 2017

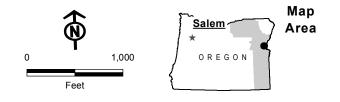


Boardman to Hemingway Transmission Line Project

## Attachment I-1 Soil Mapping Units

Proposed Route Baker County





 $\label{eq:linear} Z:\lineardman_Hemingway\end{tabular} Reports\002\_Oregon\_Energy\_Siting\_Council\03\_Final ASC\Exhibits\Soils\Maps\Attachment\_I_1_Mapbook.mxd$ 

#### Project Features Site Boundary Proposed Route

Mileposts

Mile

Tenth-mile

## STATSGO Soil Factors Snaker

#### Land Status

Bureau of Land Management

Private

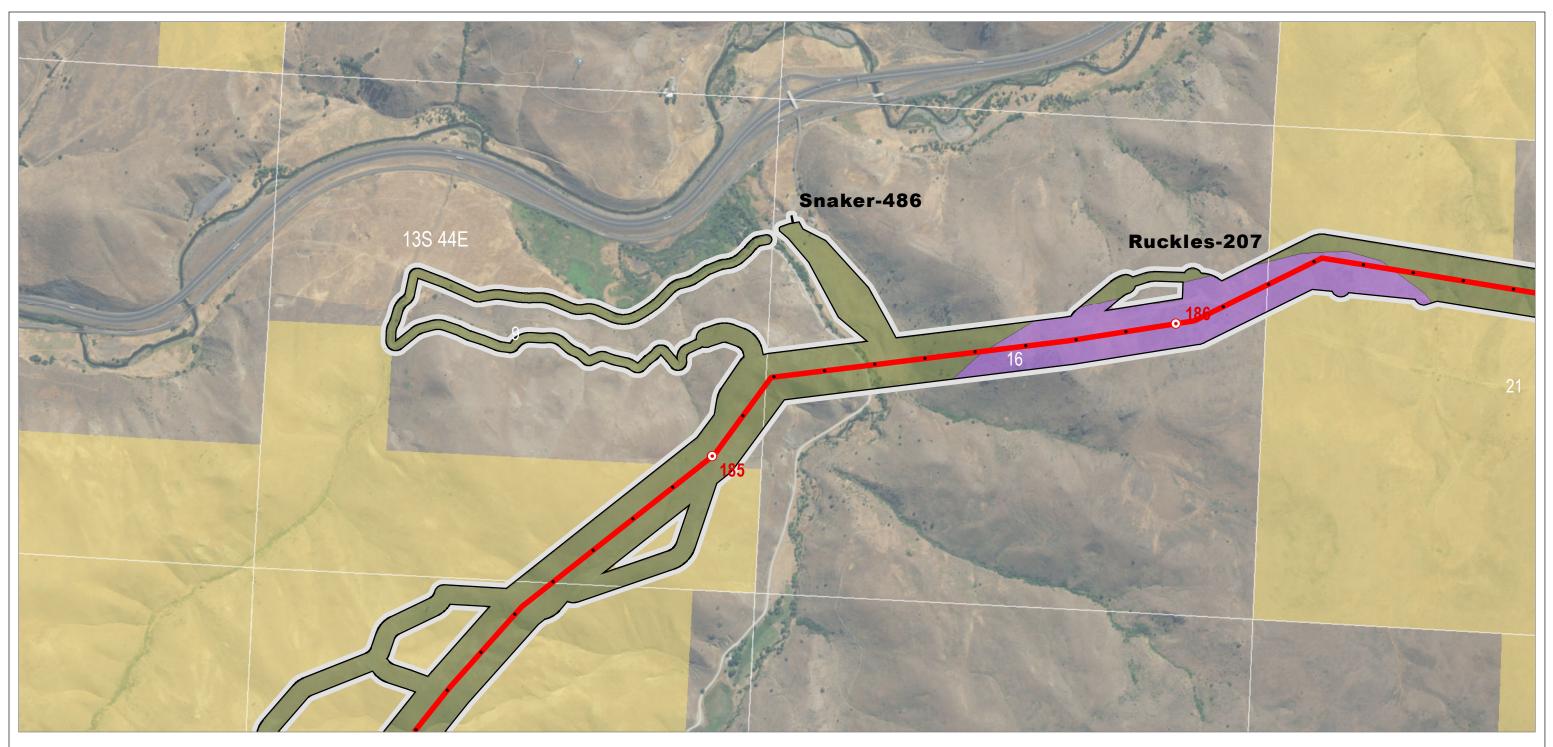
June 2017



Boardman to Hemingway Transmission Line Project

Attachment I-1 Soil Mapping Units

> Proposed Route Baker County



Generation Salem Area

Source(s): BLM, IPC, ODFW, ODOT, NPS, USDA, USFS, USGS, Ventyx, Esri, DigitalGlobe, GeoEys, Earthstar Geographics, CNES/Airbus DS, AEX, Getmapping, Aerogrid, IGN, IGP, swisstopo

 $\label{eq:linear} Z:\lineardman_Hemingway\end{tabular} Reports\002\_Oregon\_Energy\_Siting\_Council\03\_Final ASC\Exhibits\Soils\Maps\Attachment\_I_1_Mapbook.mxd$ 



Tenth-mile

#### STATSGO Soil Factors Land Status

Ruckles

Snaker

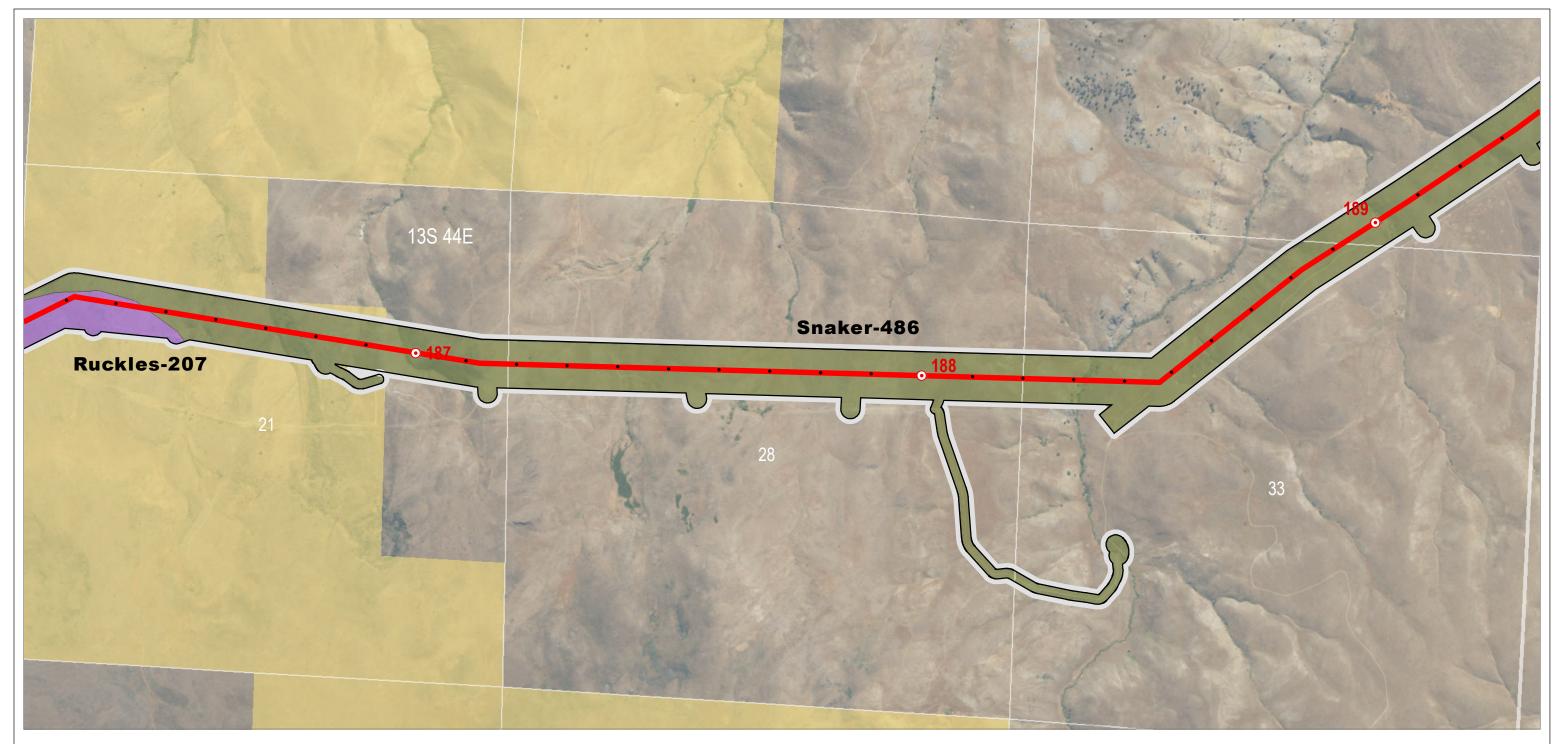
- Bureau of Land Management
- Private

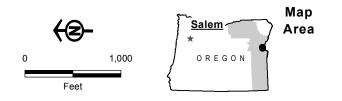


Boardman to Hemingway Transmission Line Project

Attachment I-1 Soil Mapping Units

> Proposed Route Baker County





Z:\UtilServ\Boardman\_Hemingway\Reports\002\_Oregon\_Energy\_Siting\_Council\03\_Final ASC\Exhibits\I\_Soils\Maps\Attachment\_I\_1\_Mapbook.mxd



Tenth-mile

## STATSGO Soil Factors Ruckles

Snaker

#### Land Status

Bureau of Land Management

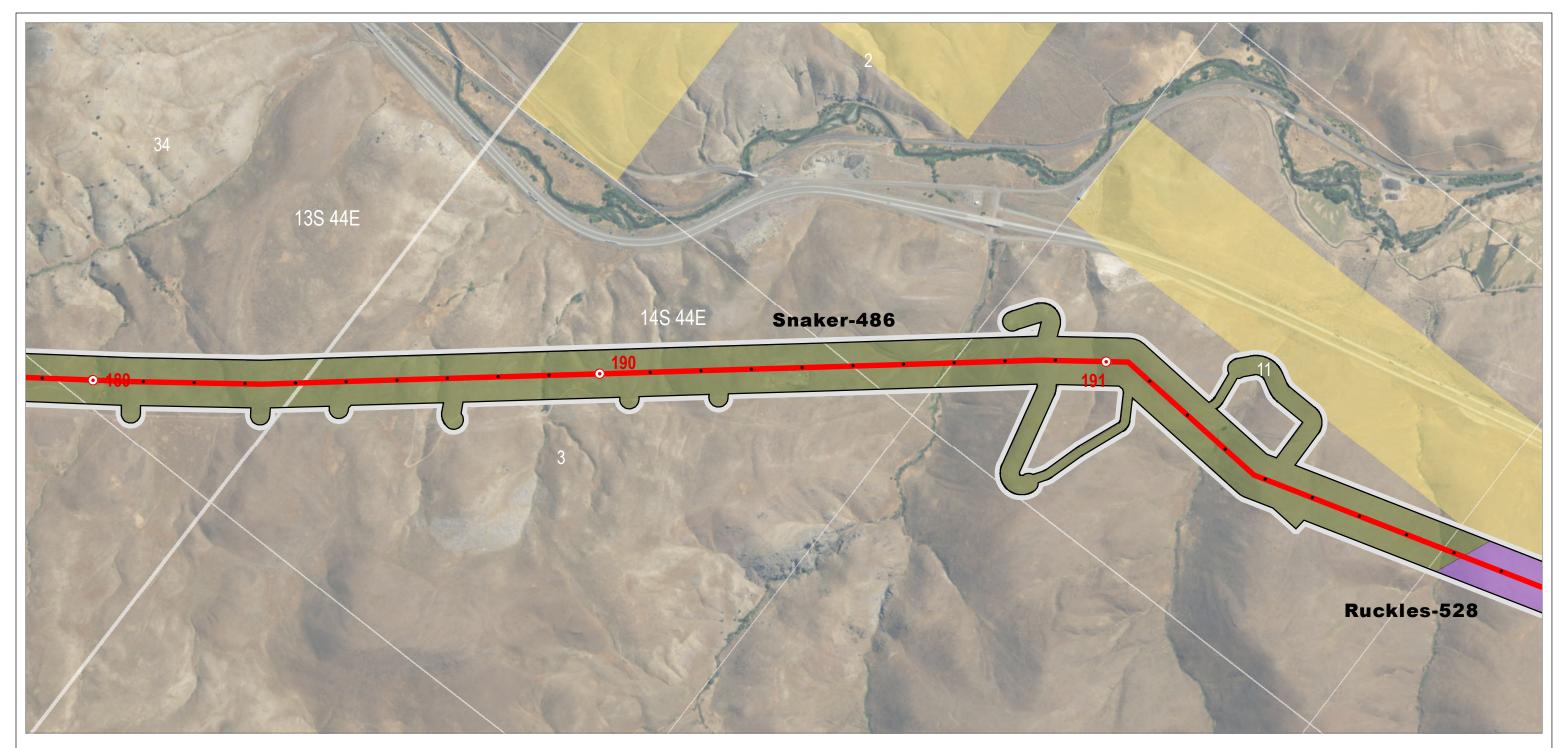
Private

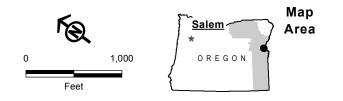


Boardman to Hemingway Transmission Line Project

## Attachment I-1 Soil Mapping Units

Proposed Route Baker County





 $\label{eq:linear} Z:\lineardman_Hemingway\end{tabular} Reports\002\_Oregon\_Energy\_Siting\_Council\03\_Final ASC\Exhibits\Soils\Maps\Attachment\_I_1_Mapbook.mxd$ 



Tenth-mile

STATSGO Soil Factors
Ruckles

Snaker

#### Land Status

Bureau of Land Management

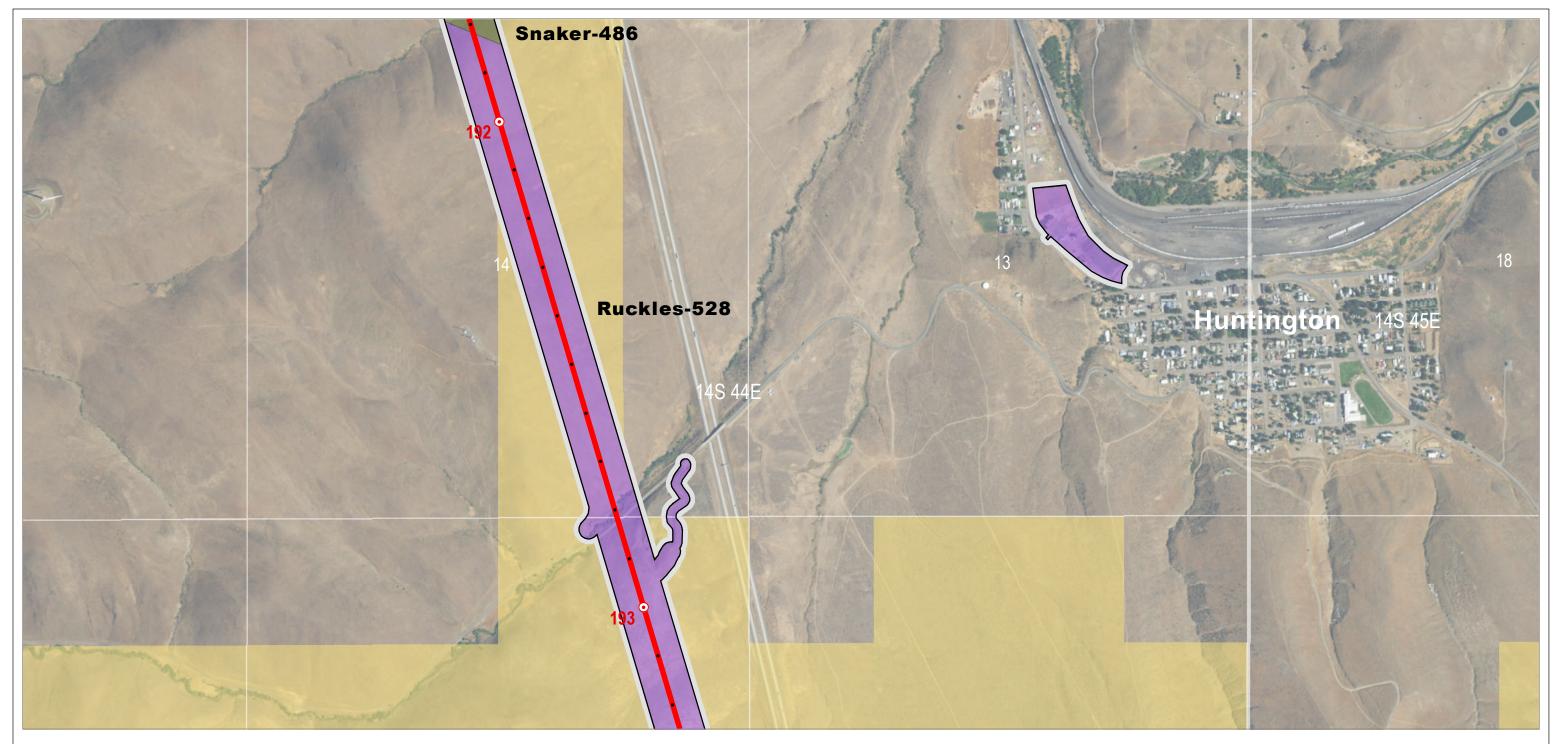


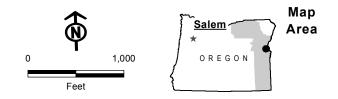


Boardman to Hemingway Transmission Line Project

## Attachment I-1 Soil Mapping Units

Proposed Route Baker County





 $\label{eq:linear} Z:UtilServ|Boardman_Hemingway|Reports|002_Oregon_Energy_Siting_Council\03_Final ASC|Exhibits|I_Soils|Maps|Attachment_I_1_Mapbook.mxd$ 



Tenth-mile

#### STATSGO Soil Factors

Ruckles Snaker

#### Land Status

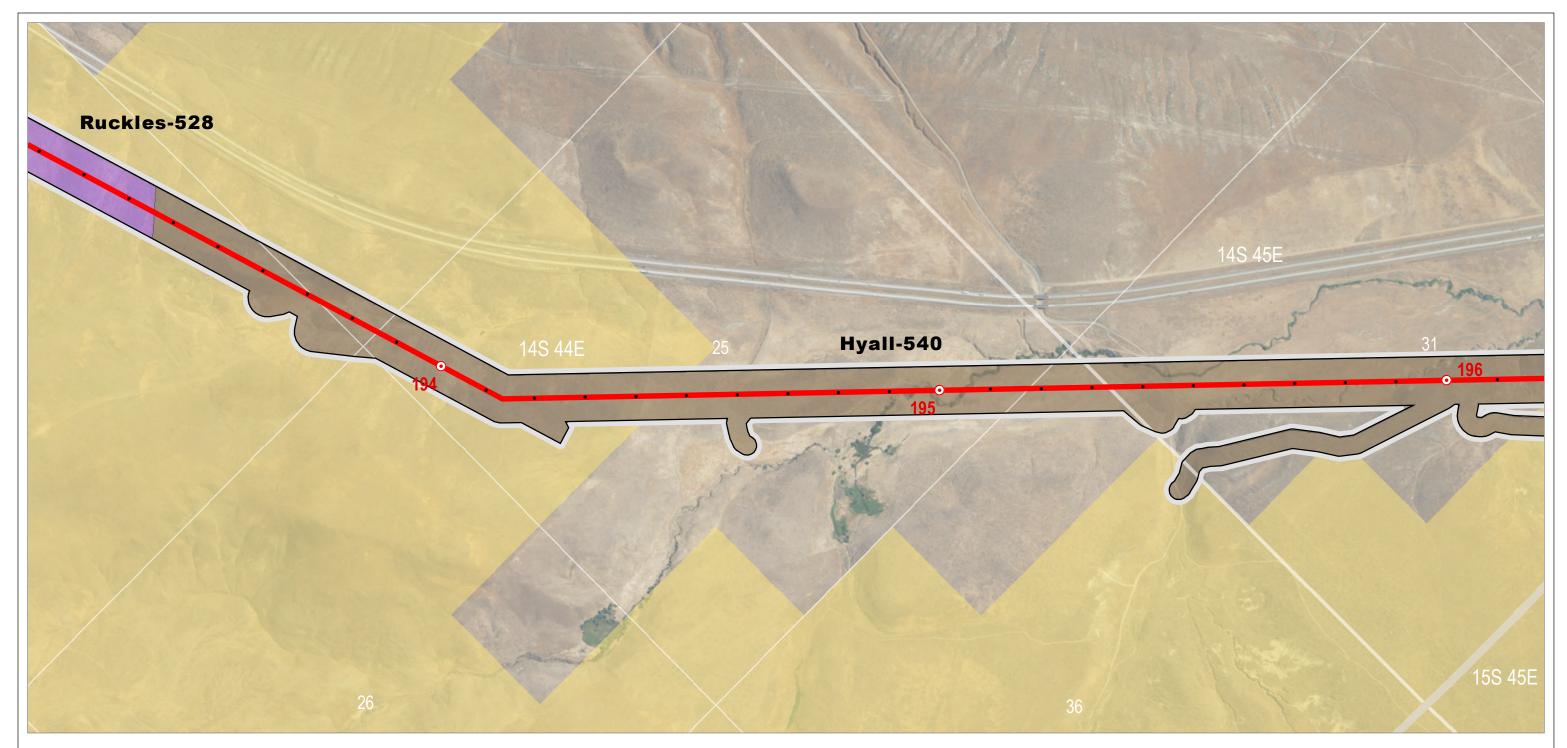
- Bureau of Land Management
- Private

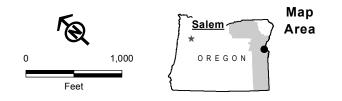


Boardman to Hemingway Transmission Line Project

#### Attachment I-1 Soil Mapping Units

Proposed Route Baker County





Z:\UtilServ\Boardman\_Hemingway\Reports\002\_Oregon\_Energy\_Siting\_Council\03\_Final ASC\Exhibits\\_Soils\Maps\Attachment\_I\_1\_Mapbook.mxd



#### Land Status

Bureau of Land Management

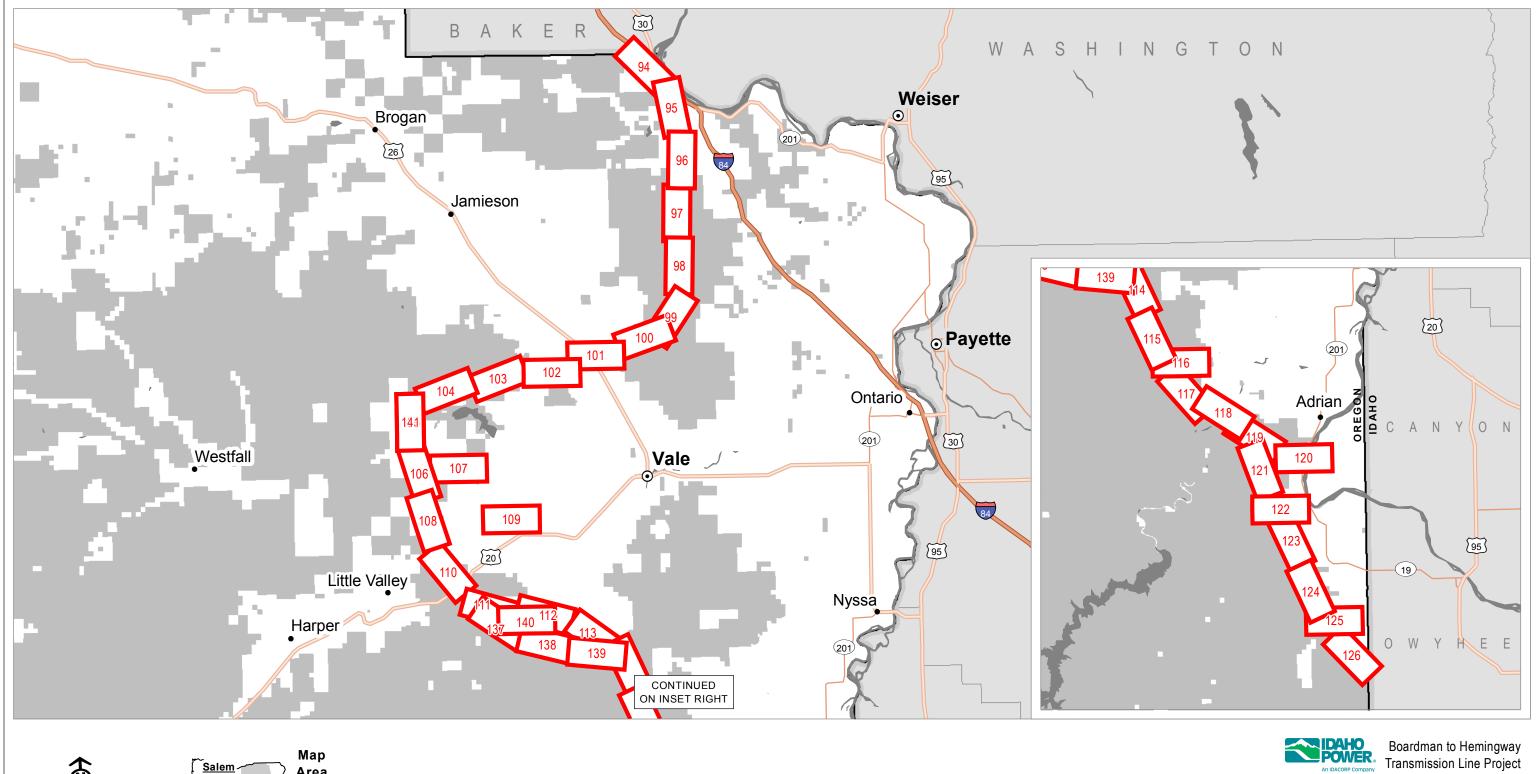




Boardman to Hemingway Transmission Line Project

## Attachment I-1 Soil Mapping Units

Proposed Route Baker County





Z:\UtilServ\Boardman\_Hemingway\Reports\002\_Oregon\_Energy\_Siting\_Council\03\_Final ASC\Exhibits\I\_Soils\Maps\Index\_Malheur.mxd

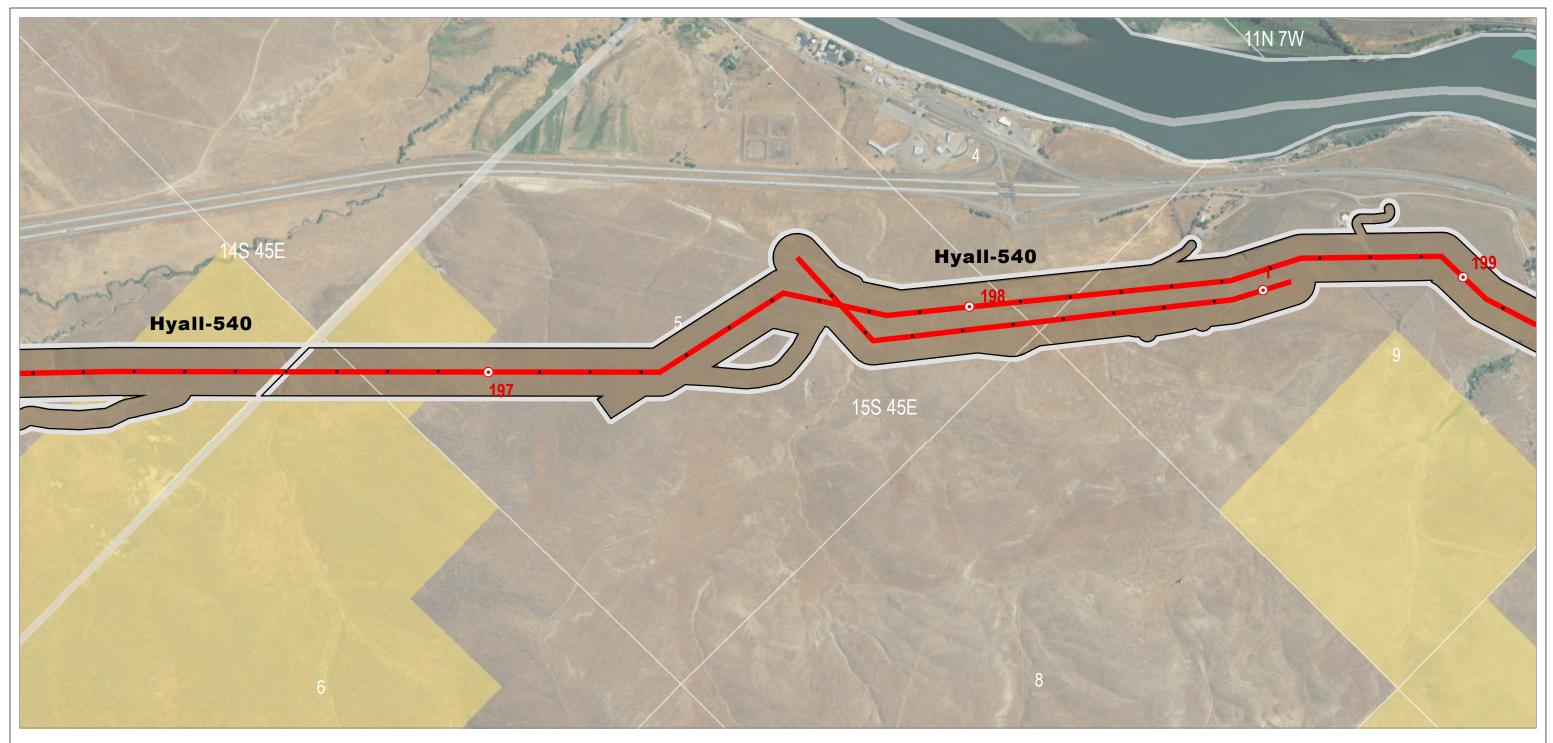
Map Index Location Map (Map #)

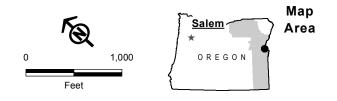
June 2017

Attachment I-1 Soil Mapping Units Location Maps

Malheur County

Map Index





Z:\UtilServ\Boardman\_Hemingway\Reports\002\_Oregon\_Energy\_Siting\_Council\03\_Final ASC\Exhibits\I\_Soils\Maps\Attachment\_I\_1\_Mapbook.mxd

#### Project Features STATSGO Soil Factors Land Status Bureau of Land Management Site Boundary Hyall Proposed Route Fish and Wildlife Service Private Mile Tenth-mile

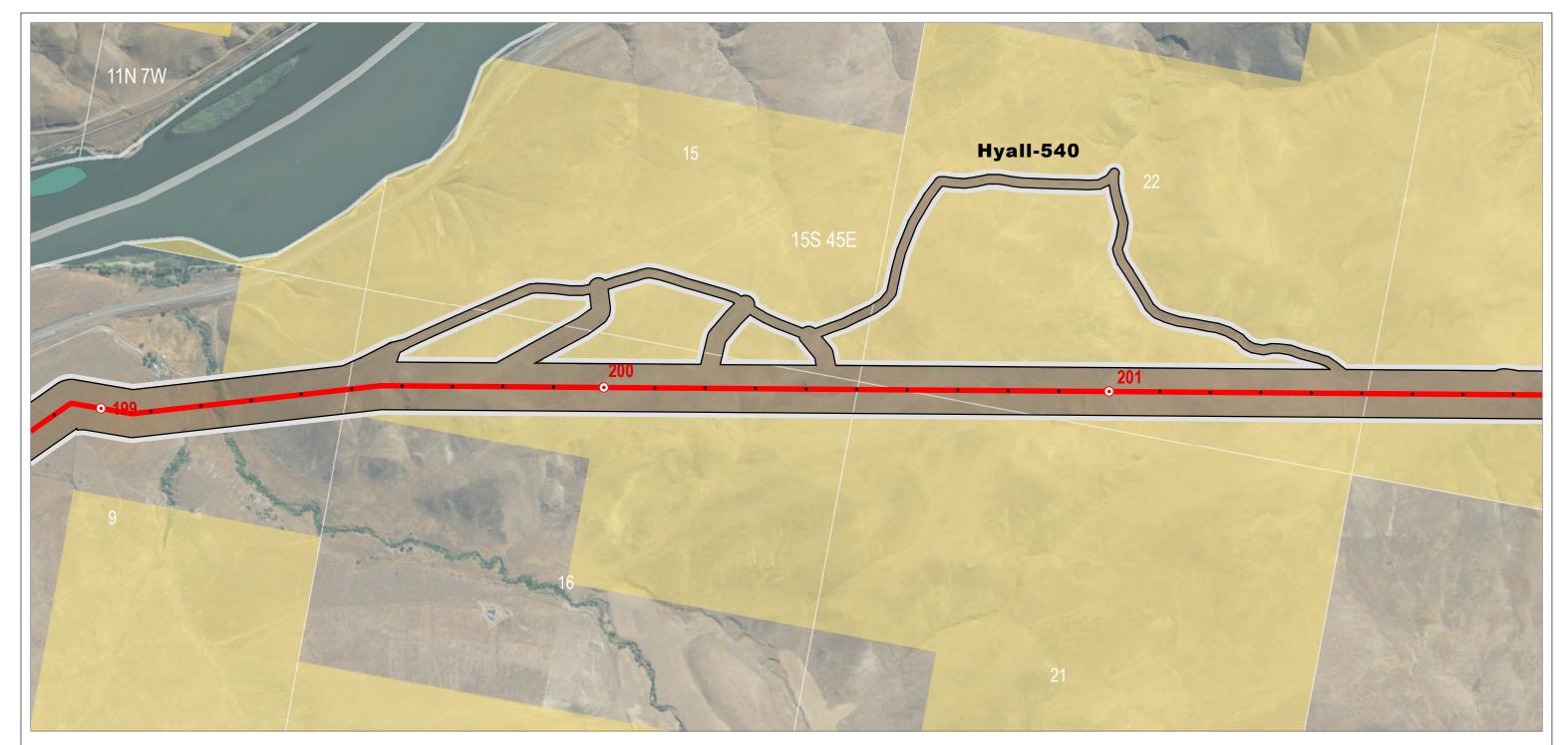
Mileposts



Boardman to Hemingway Transmission Line Project


## Attachment I-1 Soil Mapping Units

Proposed Route Malheur County





 $\label{eq:linear} Z:\lineardman_Hemingway\end{tabular} Reports\002\_Oregon\_Energy\_Siting\_Council\03\_Final ASC\Exhibits\Soils\Maps\Attachment\_I_1_Mapbook.mxd$ 



#### Land Status

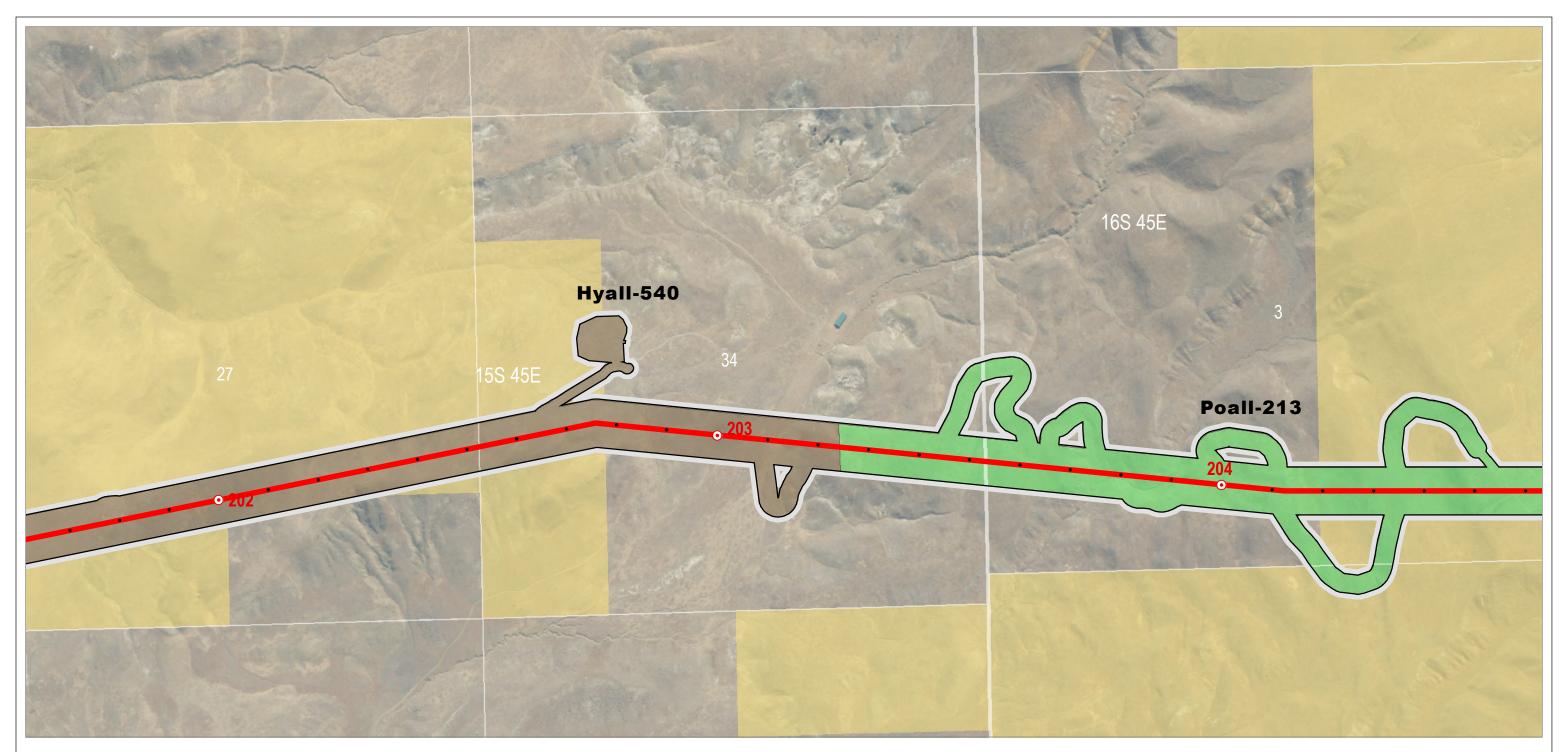
- Bureau of Land Management
- Fish and Wildlife Service



Boardman to Hemingway Transmission Line Project

## Attachment I-1 Soil Mapping Units

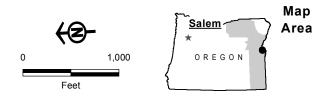
Proposed Route Malheur County



STATSGO Soil Factors

Hyall

Poall



Source(s): BLM, IPC, ODFW, ODOT, NPS, USDA, USFS, USGS, Ventyx, Esri, DigitalGlobe, GeoEys, Earthstar Geographics, CNES/Airbus DS, AEX, Getmapping, Aerogrid, IGN, IGP, swisstopo

Z:\UtilServ\Boardman\_Hemingway\Reports\002\_Oregon\_Energy\_Siting\_Council\03\_Final ASC\Exhibits\I\_Soils\Maps\Attachment\_I\_1\_Mapbook.mxd



#### Land Status

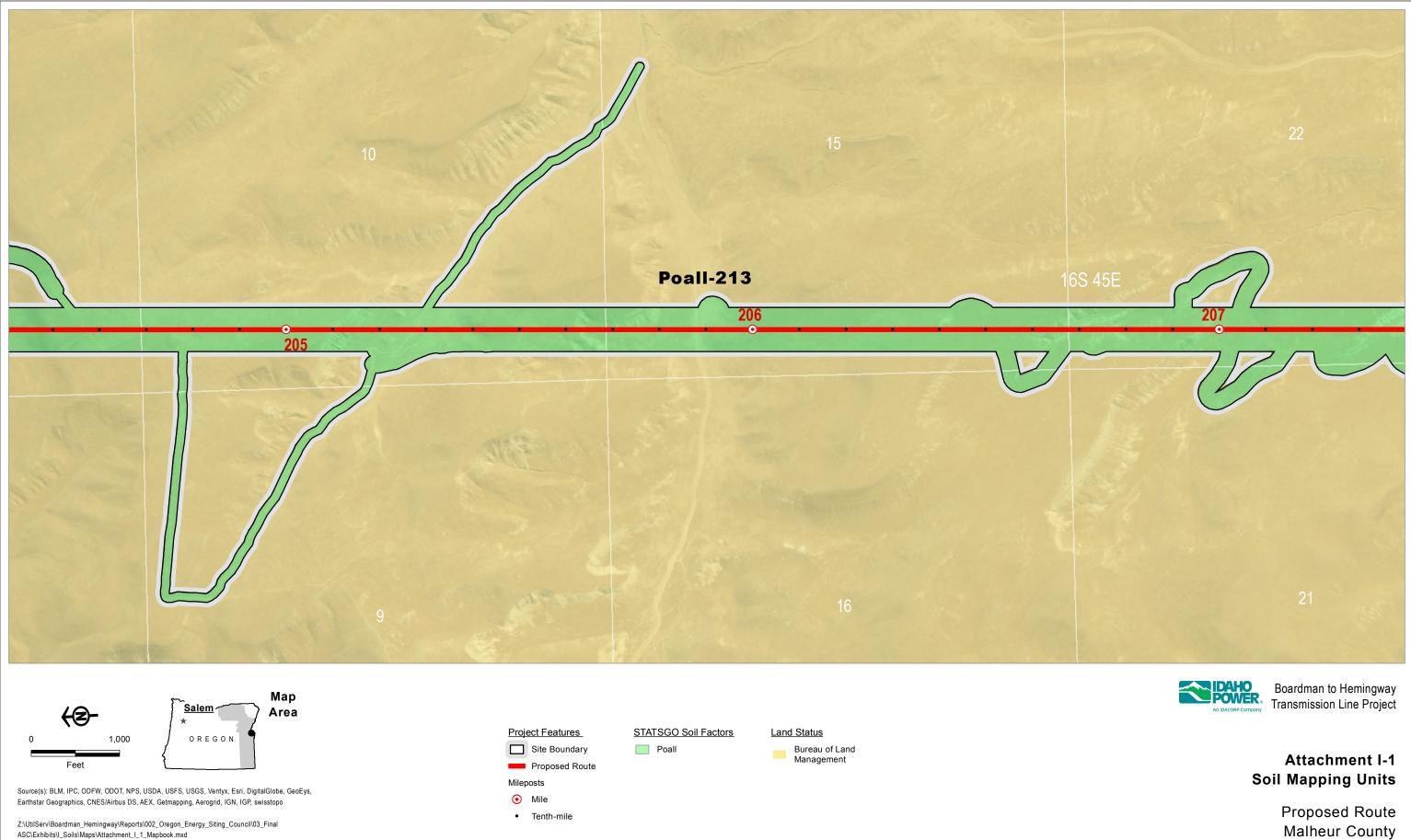
- Bureau of Land Management
- Private



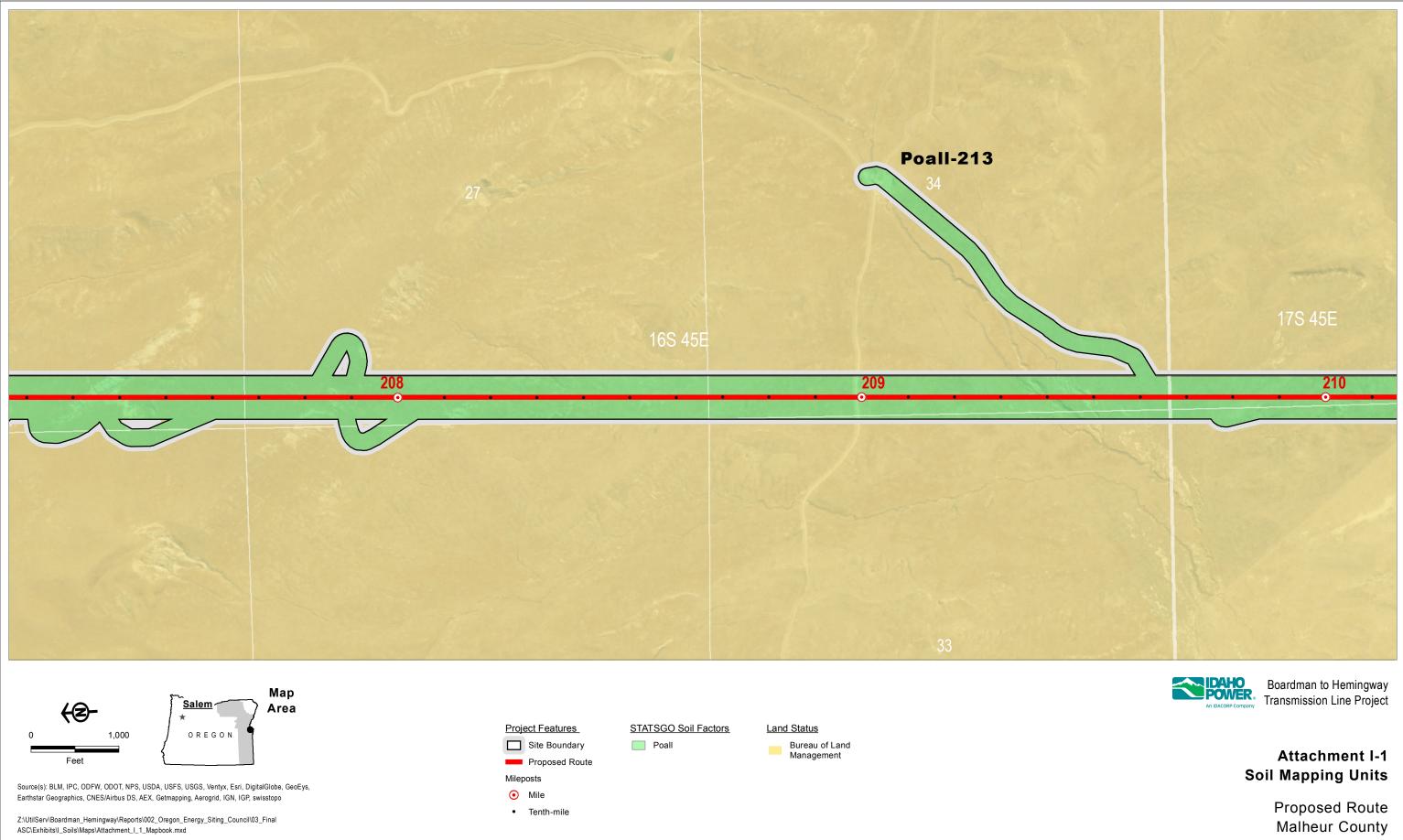
Boardman to Hemingway Transmission Line Project

## Attachment I-1 Soil Mapping Units

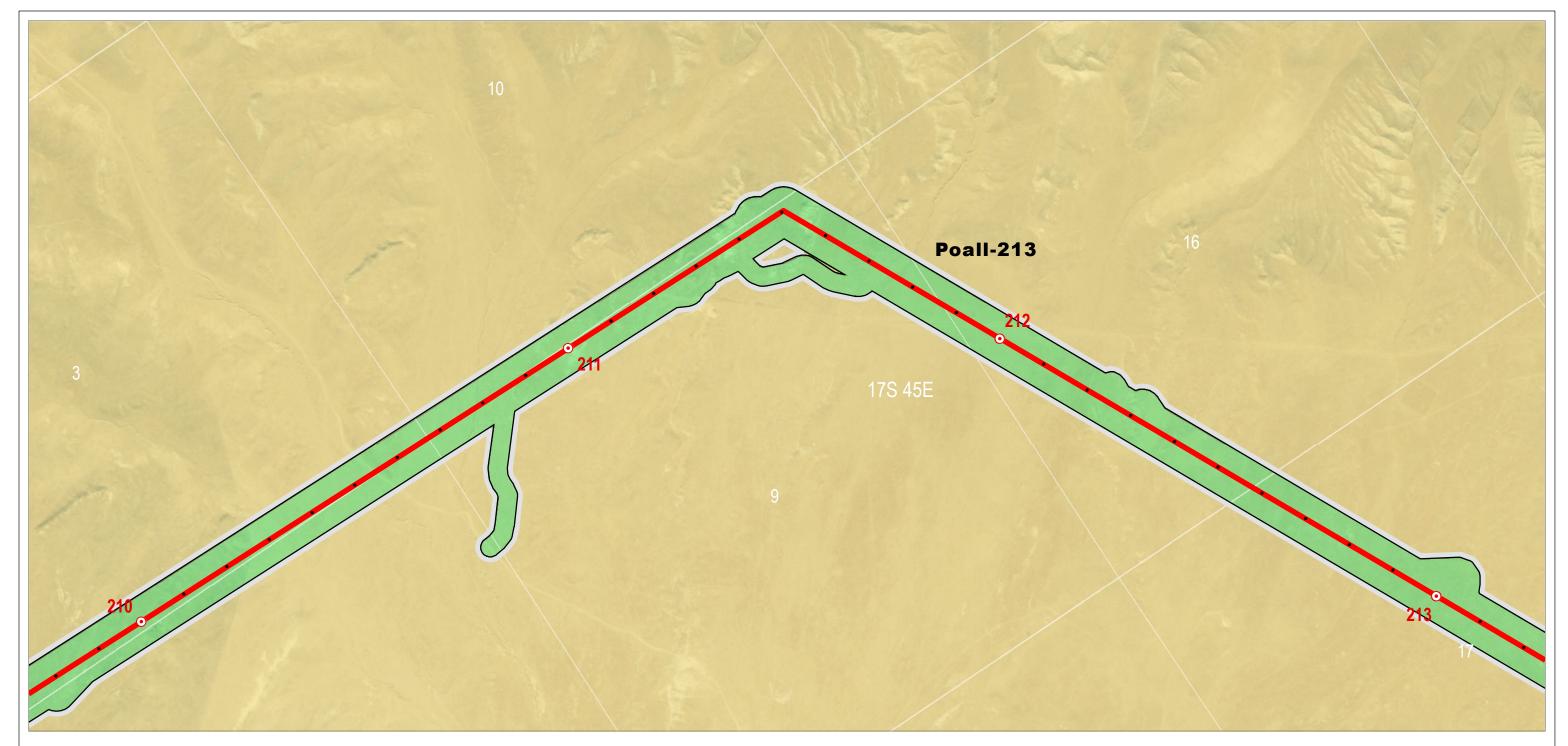
Proposed Route Malheur County

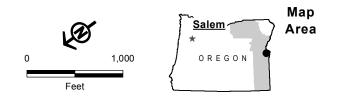


Malheur County



June 2017





 $\label{eq:linear} Z:\lineardman_Hemingway\end{tabular} Reports\002\_Oregon\_Energy\_Siting\_Council\03\_Final ASC\Exhibits\Soils\Maps\Attachment\_I_1_Mapbook.mxd$ 

Project Features	STATSGO Soil Factors
Site Boundary	Poall
Proposed Route	
Mileposts	
<ul> <li>Mile</li> </ul>	

Tenth-mile

#### Land Status

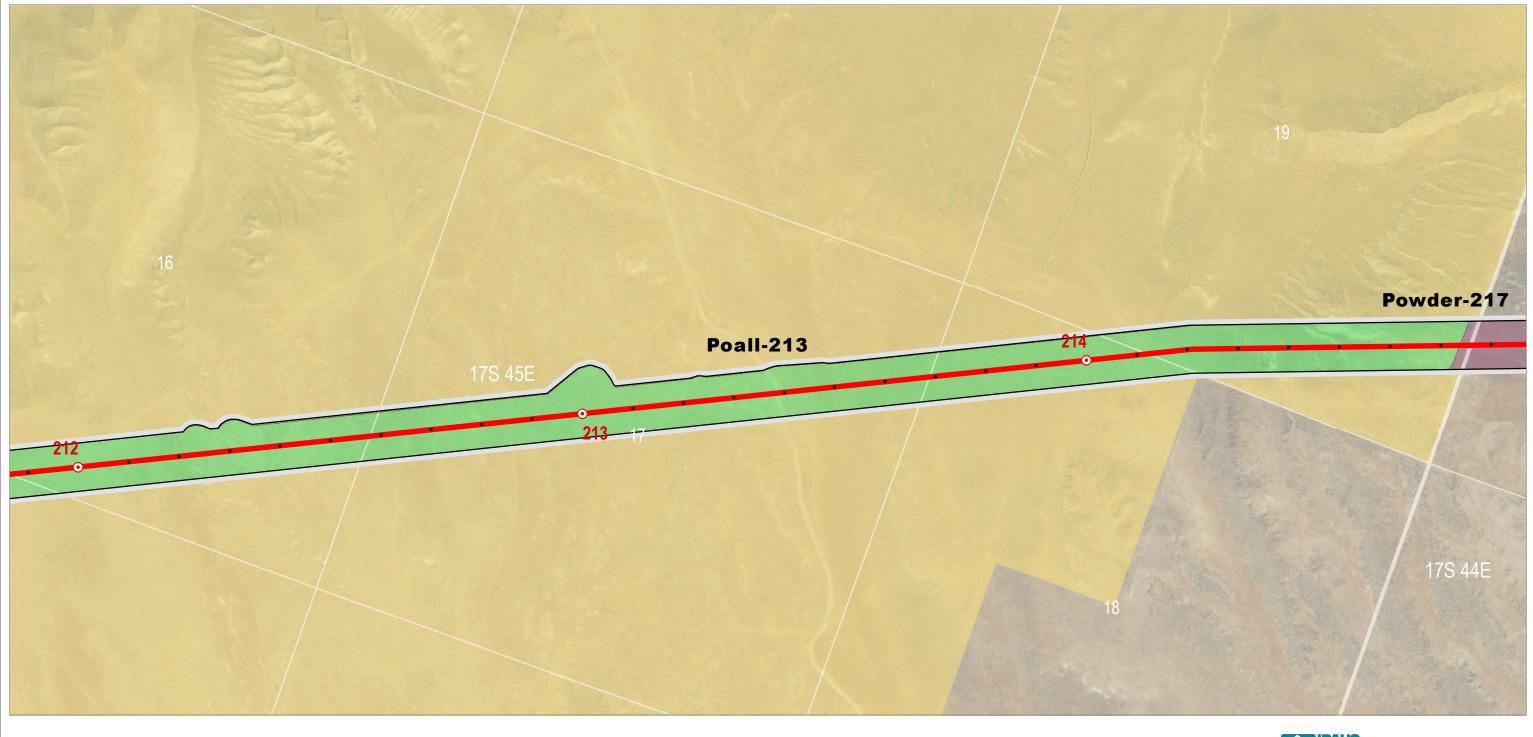
Bureau of Land Management

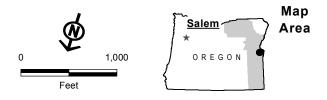


Boardman to Hemingway Transmission Line Project


## Attachment I-1 Soil Mapping Units

Proposed Route Malheur County





Z:\UtilServ\Boardman\_Hemingway\Reports\002\_Oregon\_Energy\_Siting\_Council\03\_Final ASC\Exhibits\I\_Soils\Maps\Attachment\_I\_1\_Mapbook.mxd



#### Land Status

Bureau of Land Management

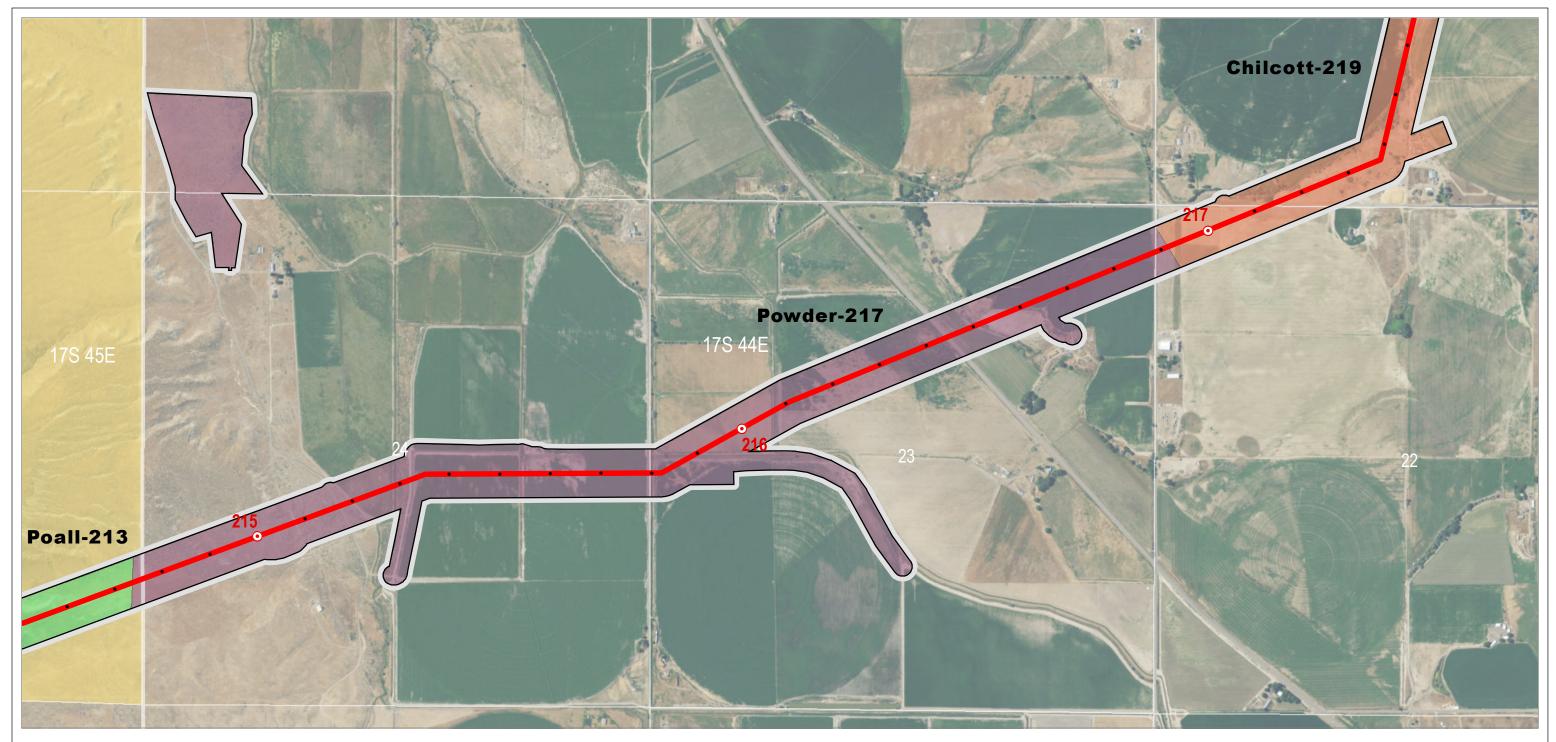


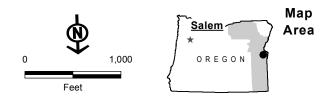


Boardman to Hemingway Transmission Line Project

## Attachment I-1 Soil Mapping Units

Proposed Route Malheur County





Z:\UtilServ\Boardman\_Hemingway\Reports\002\_Oregon\_Energy\_Siting\_Council\03\_Final ASC\Exhibits\\_Soils\Maps\Attachment\_I\_1\_Mapbook.mxd



#### Land Status

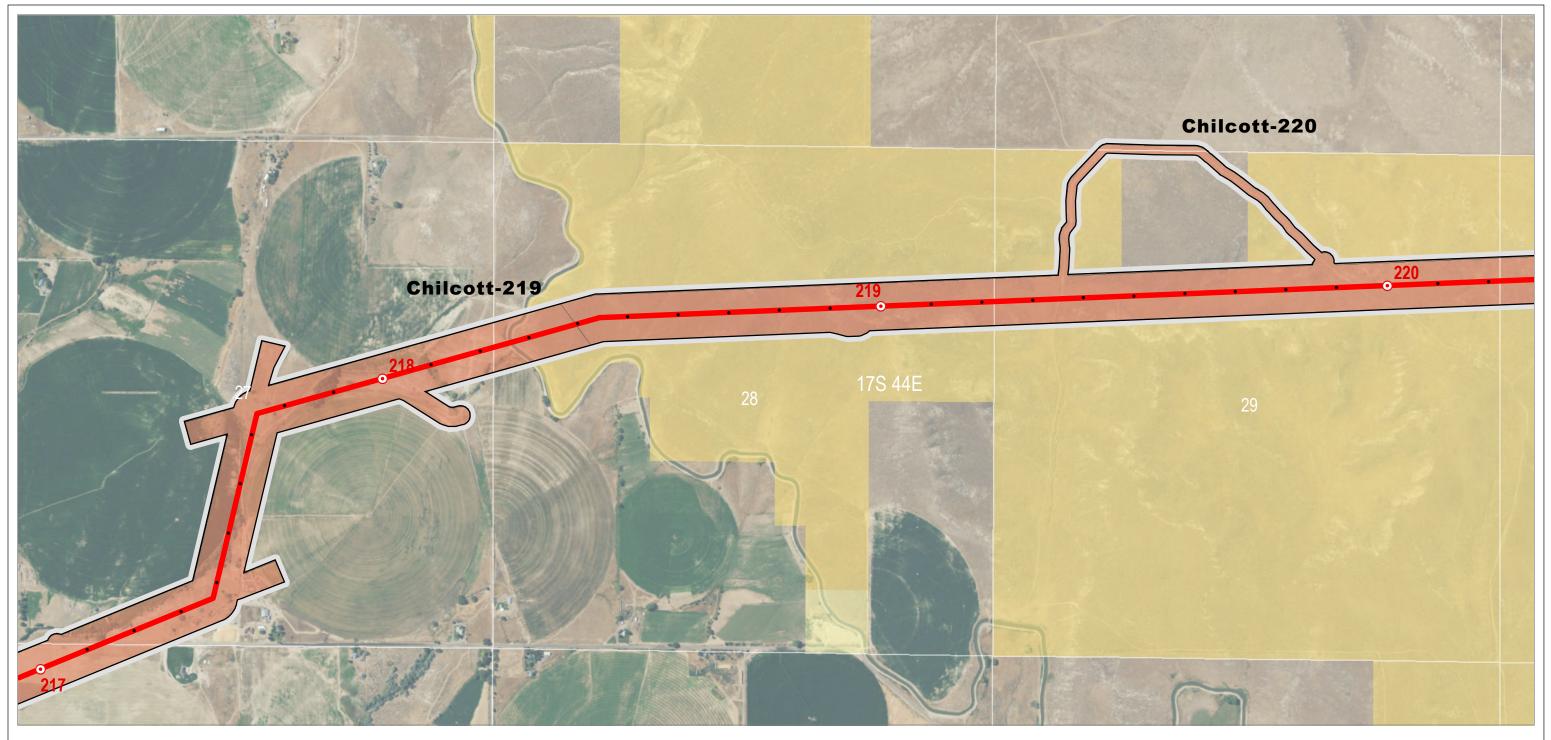
- Bureau of Land Management
- Private

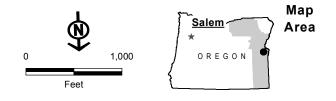


Boardman to Hemingway Transmission Line Project

## Attachment I-1 Soil Mapping Units

Proposed Route Malheur County





Z:\UtilServ\Boardman\_Hemingway\Reports\002\_Oregon\_Energy\_Siting\_Council\03\_Final ASC\Exhibits\I\_Soils\Maps\Attachment\_I\_1\_Mapbook.mxd



#### Land Status

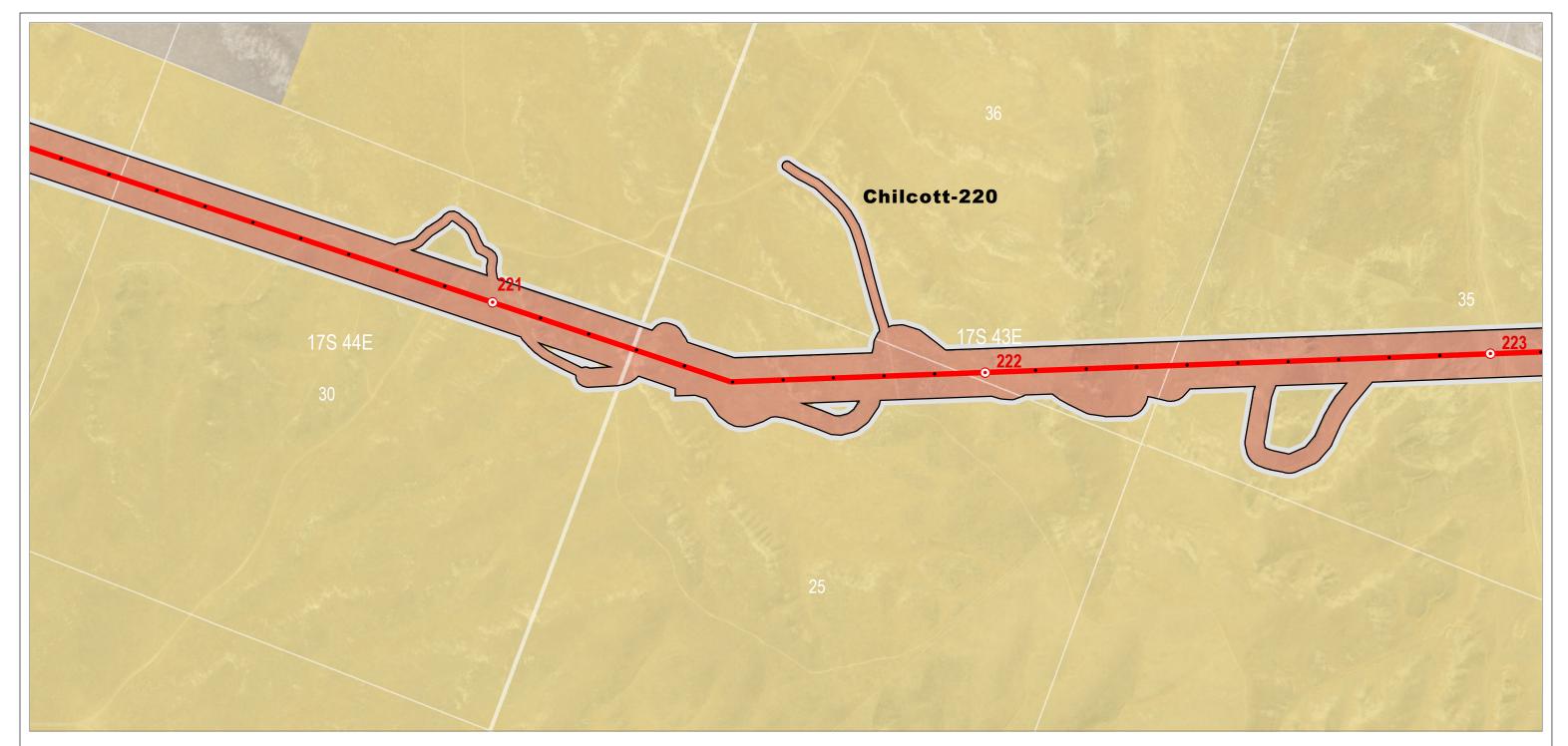
- Bureau of Land Management
- Bureau of Reclamation
- Private



Boardman to Hemingway Transmission Line Project

## Attachment I-1 Soil Mapping Units

Proposed Route Malheur County





 $\label{eq:linear} Z:UtilServ|Boardman_Hemingway|Reports|002_Oregon_Energy_Siting_Council\03_Final ASC|Exhibits|I_Soils|Maps|Attachment_I_1_Mapbook.mxd$ 

## Project Features STATSGO Soil Factors Site Boundary Chilcott Proposed Route Mileposts Mile Mile

Tenth-mile

Land Status

Private

Bureau of Land Management

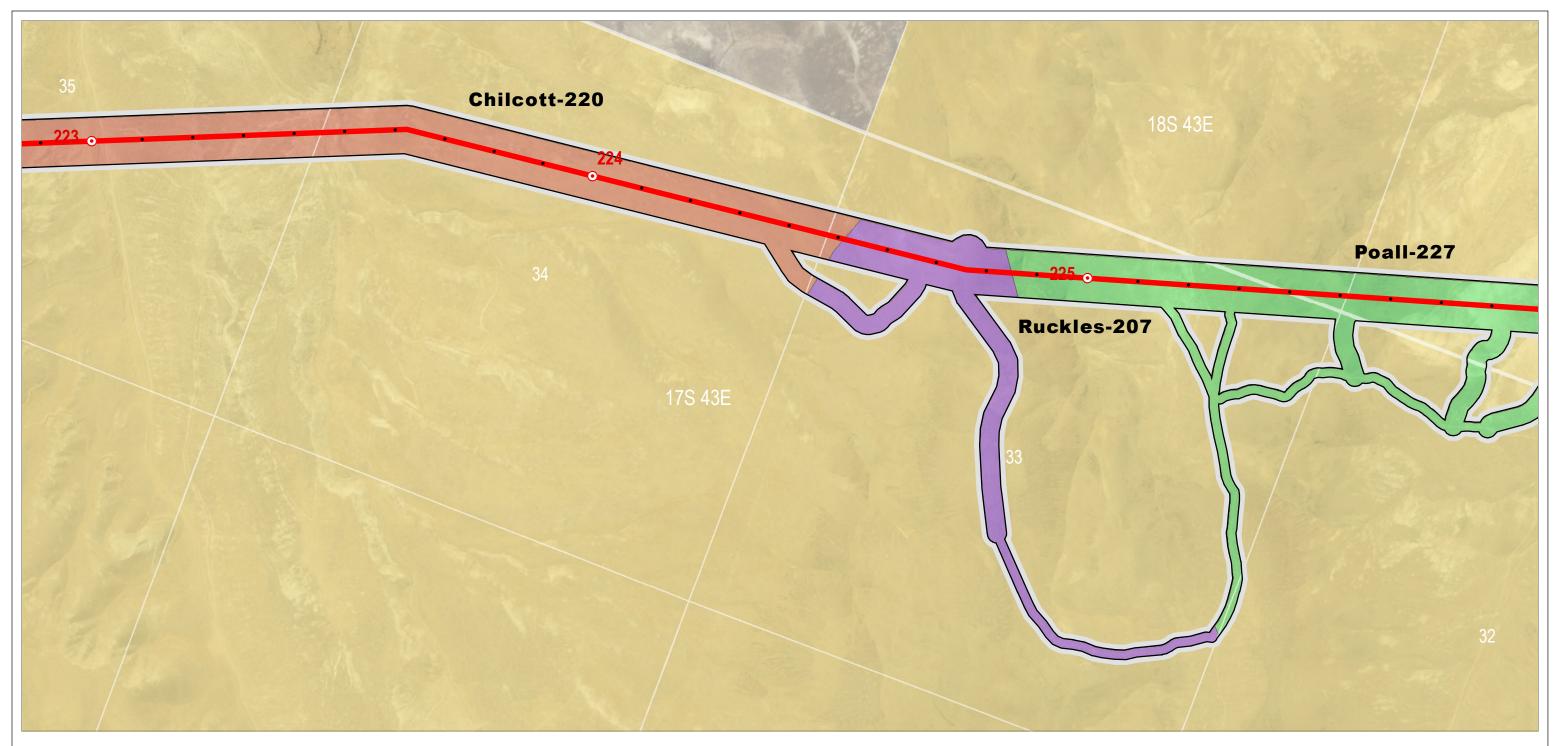
June 2017

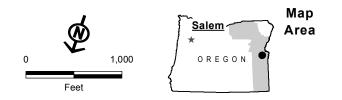


Boardman to Hemingway Transmission Line Project

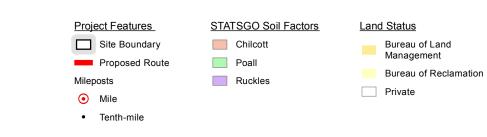
## Attachment I-1 Soil Mapping Units

Proposed Route Malheur County





Z:\UtilServ\Boardman\_Hemingway\Reports\002\_Oregon\_Energy\_Siting\_Council\03\_Final ASC\Exhibits\\_Soils\Maps\Attachment\_I\_1\_Mapbook.mxd

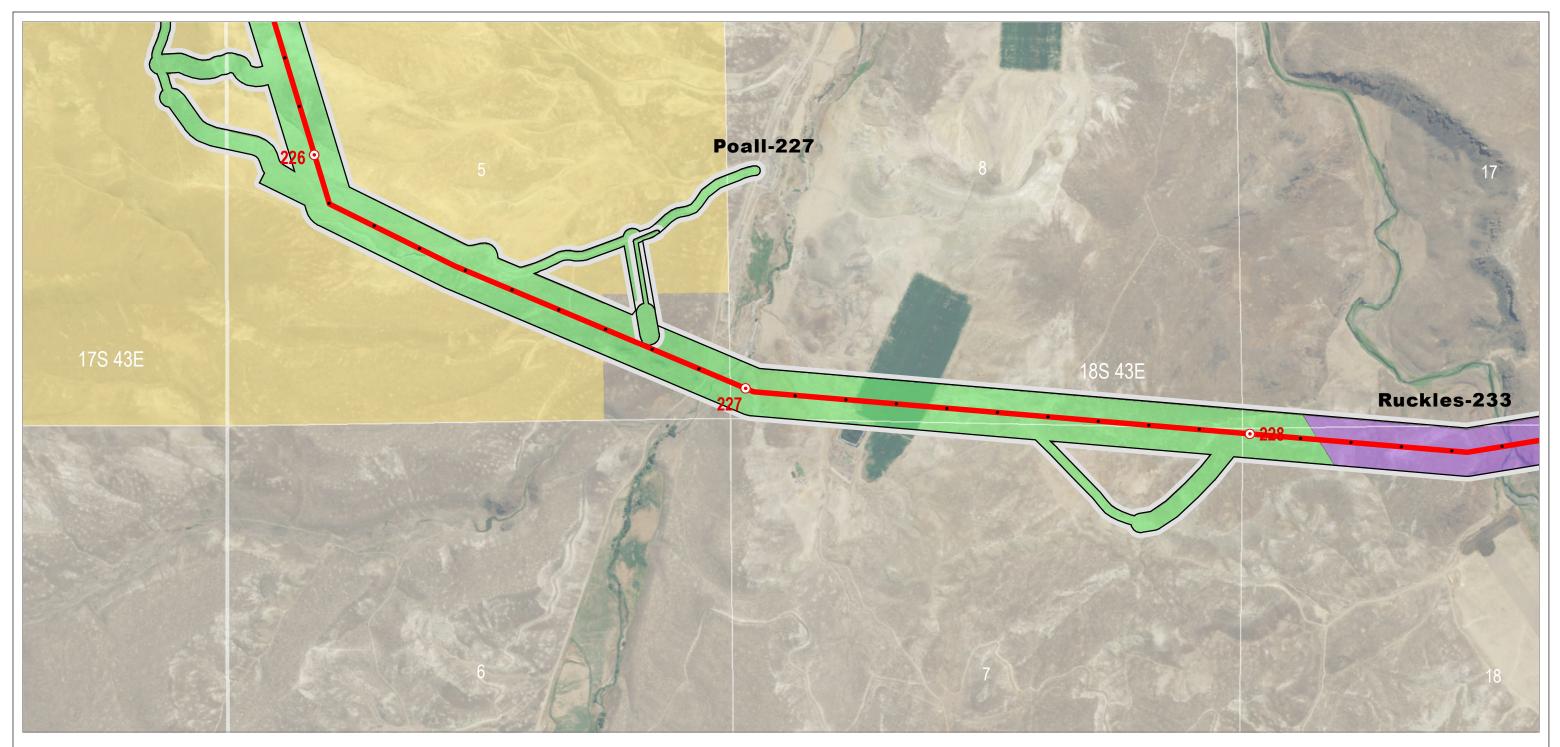




Boardman to Hemingway Transmission Line Project

## Attachment I-1 Soil Mapping Units

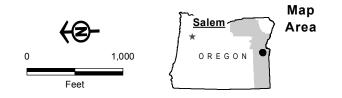
Proposed Route Malheur County



STATSGO Soil Factors

Poall

Ruckles



Source(s): BLM, IPC, ODFW, ODOT, NPS, USDA, USFS, USGS, Ventyx, Esri, DigitalGlobe, GeoEys, Earthstar Geographics, CNES/Airbus DS, AEX, Getmapping, Aerogrid, IGN, IGP, swisstopo

 $\label{eq:linear} Z:\lineardman_Hemingway\end{tabular} Reports\002\_Oregon\_Energy\_Siting\_Council\03\_Final ASC\Exhibits\Soils\Maps\Attachment\_I_1_Mapbook.mxd$ 



#### Land Status

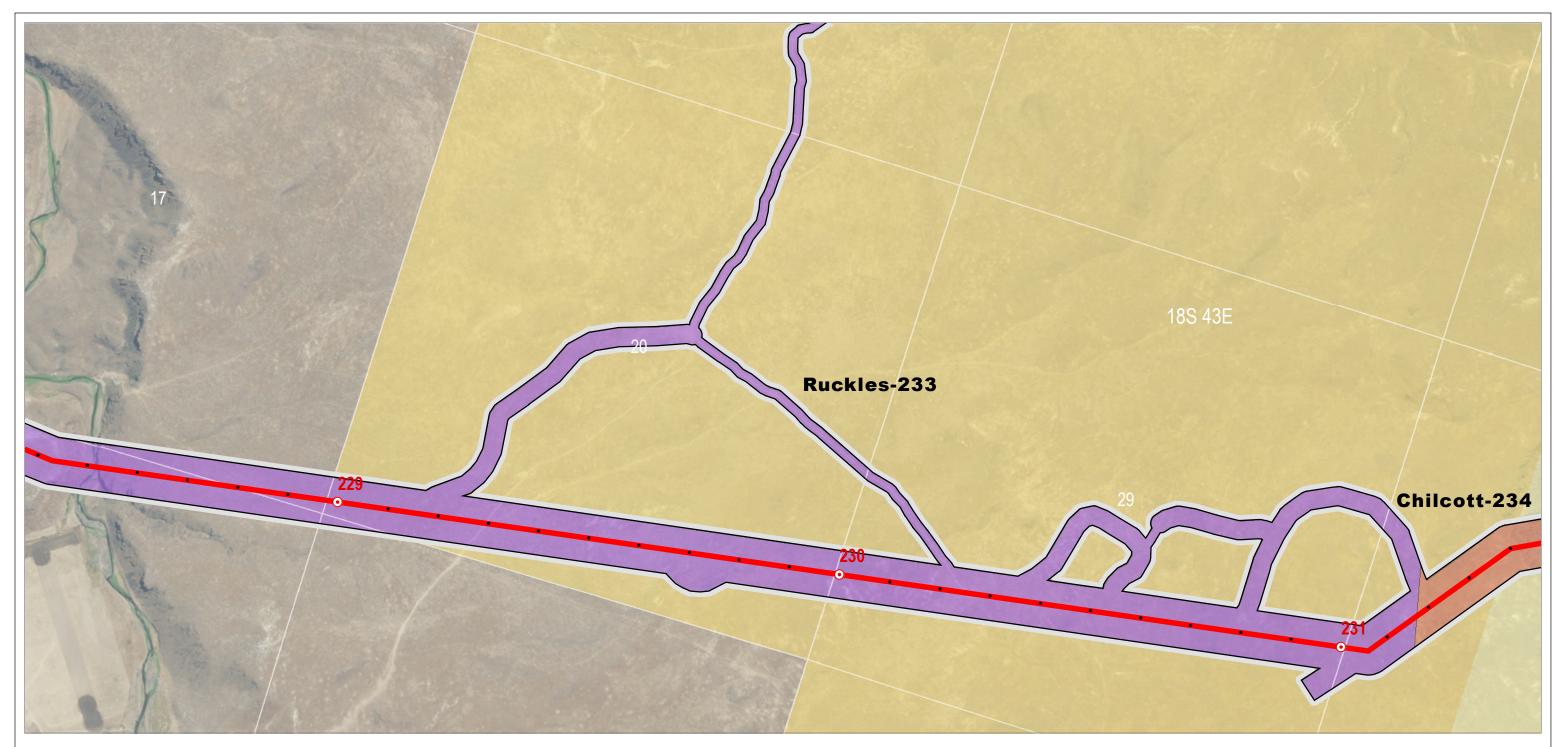
- Bureau of Land Management
- Private

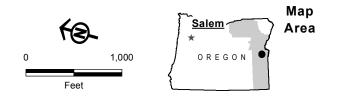


Boardman to Hemingway Transmission Line Project

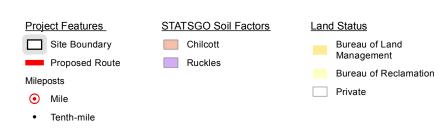
## Attachment I-1 Soil Mapping Units

Proposed Route Malheur County





 $\label{eq:linear} Z:UtilServ|Boardman_Hemingway|Reports|002_Oregon_Energy_Siting_Council\03_Final ASC|Exhibits|I_Soils|Maps|Attachment_I_1_Mapbook.mxd$ 

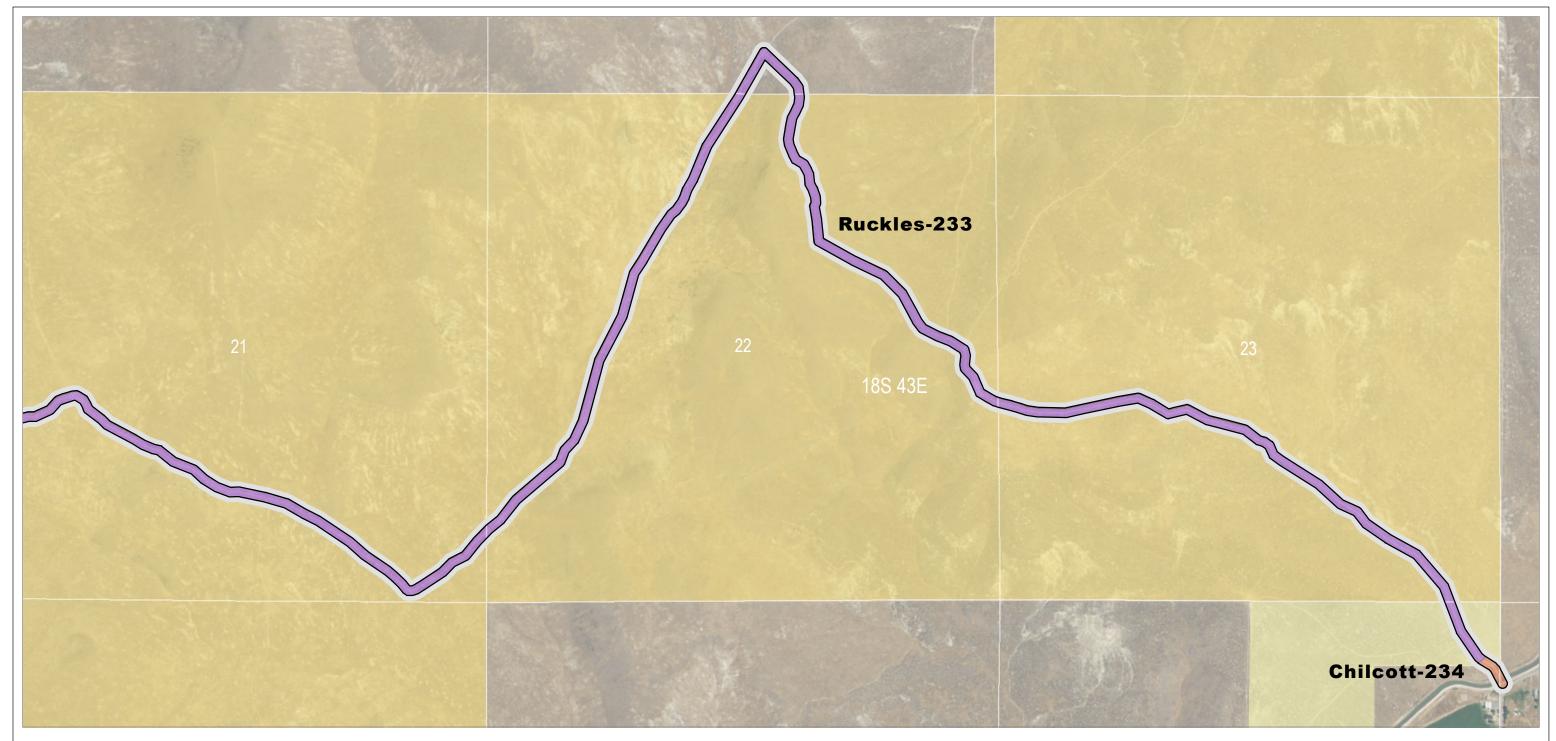


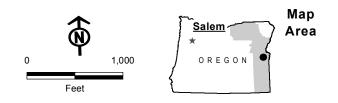


Boardman to Hemingway Transmission Line Project

## Attachment I-1 Soil Mapping Units

Proposed Route Malheur County





Z:\UtilServ\Boardman\_Hemingway\Reports\002\_Oregon\_Energy\_Siting\_Council\03\_Final ASC\Exhibits\I\_Soils\Maps\Attachment\_I\_1\_Mapbook.mxd

Project Features Site Boundary

Chilcott Ruckles

STATSGO Soil Factors

#### Land Status

- Bureau of Land Management Bureau of Reclamation
- Private

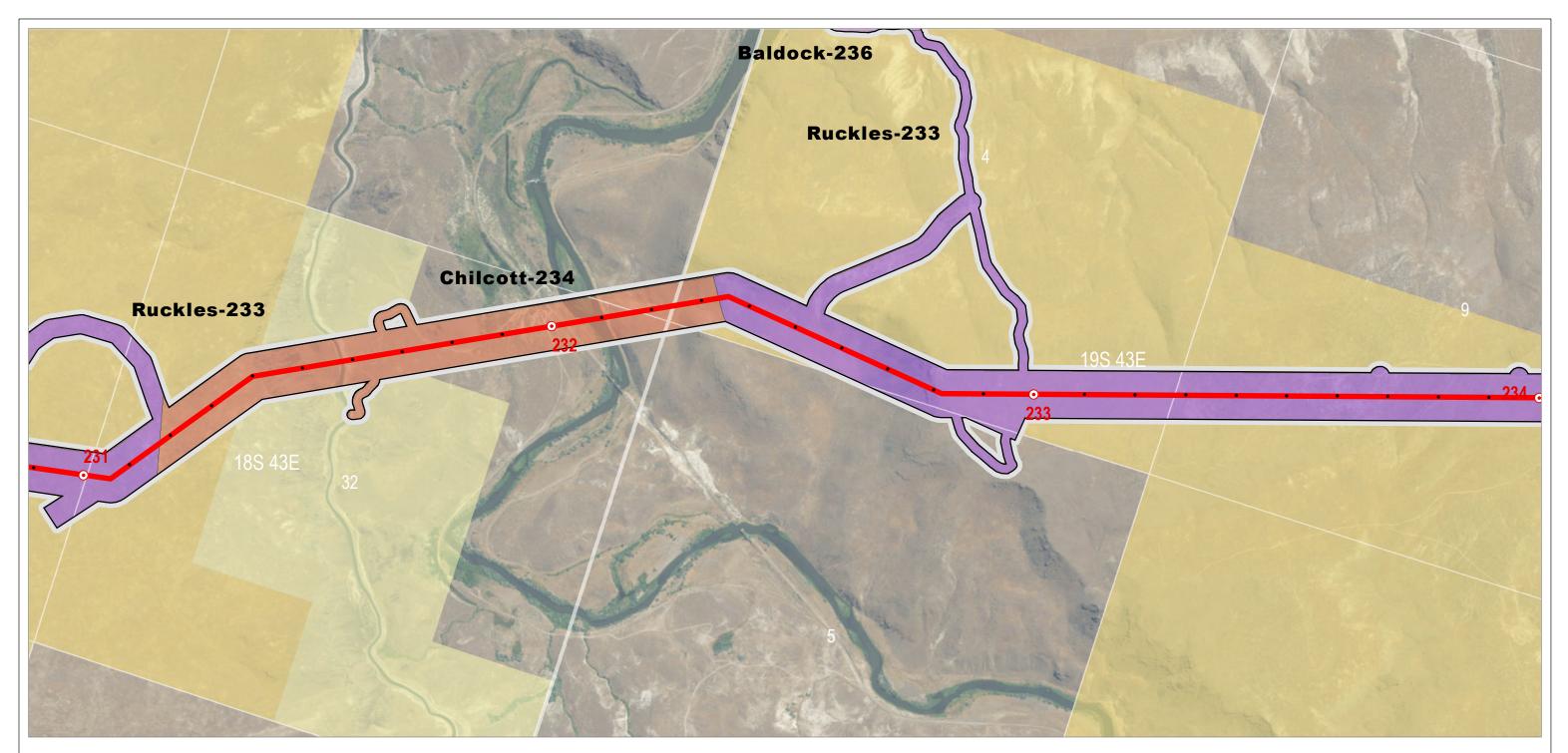
June 2017

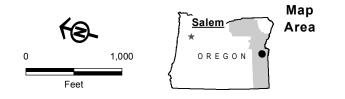


Boardman to Hemingway Transmission Line Project

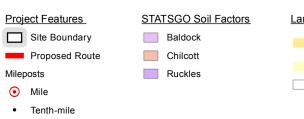
## Attachment I-1 Soil Mapping Units

Proposed Route Malheur County





Z:\UtilServ\Boardman\_Hemingway\Reports\002\_Oregon\_Energy\_Siting\_Council\03\_Final ASC\Exhibits\I\_Soils\Maps\Attachment\_I\_1\_Mapbook.mxd



#### Land Status

- Bureau of Land Management
- Bureau of Reclamation

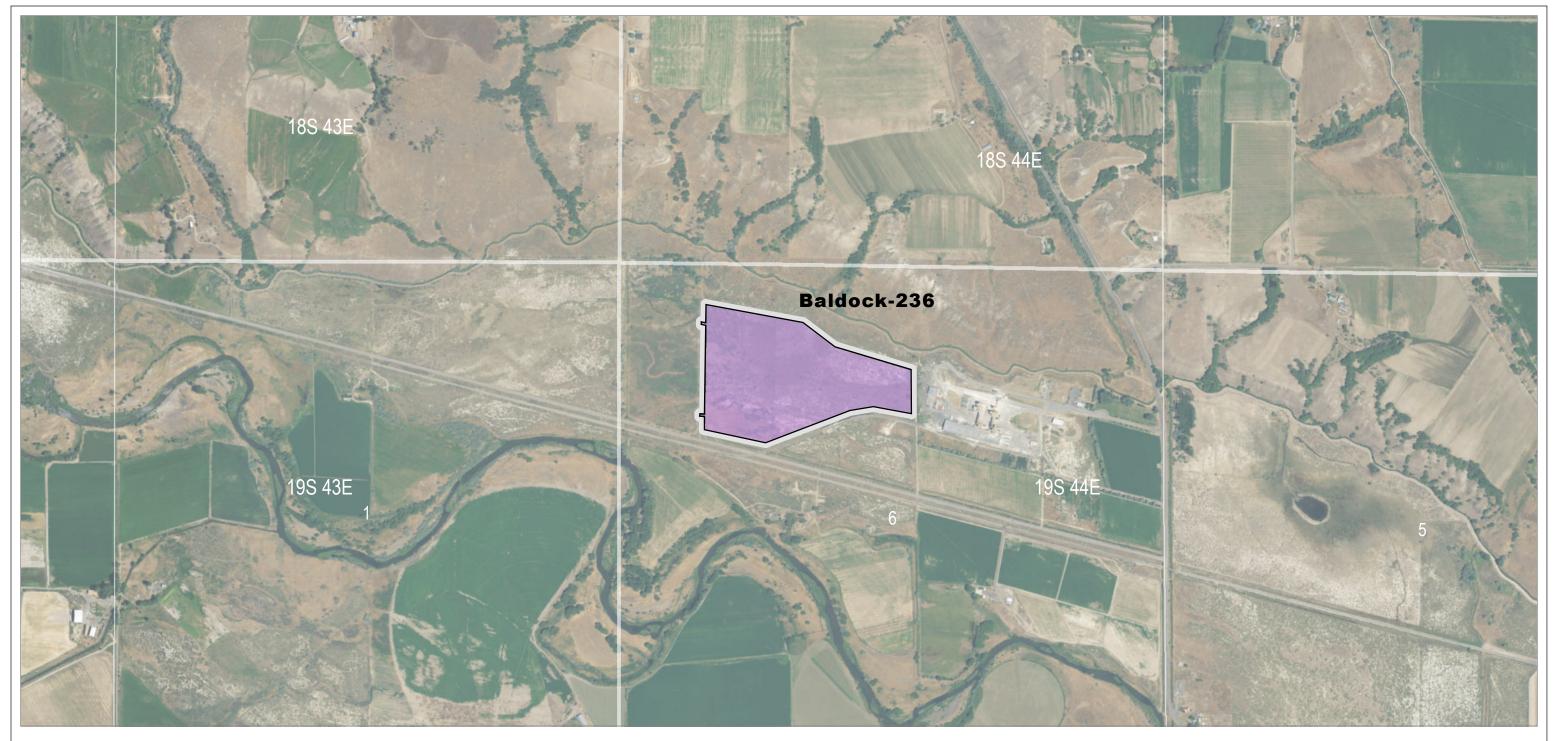
#### Private

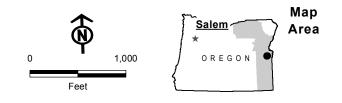


Boardman to Hemingway Transmission Line Project

## Attachment I-1 Soil Mapping Units

Proposed Route Malheur County





Z:\UtilServ\Boardman\_Hemingway\Reports\002\_Oregon\_Energy\_Siting\_Council\03\_Final ASC\Exhibits\I\_Soils\Maps\Attachment\_1\_1Mapbook.mxd

June 2017



STATSGO Soil Factors

Baldock

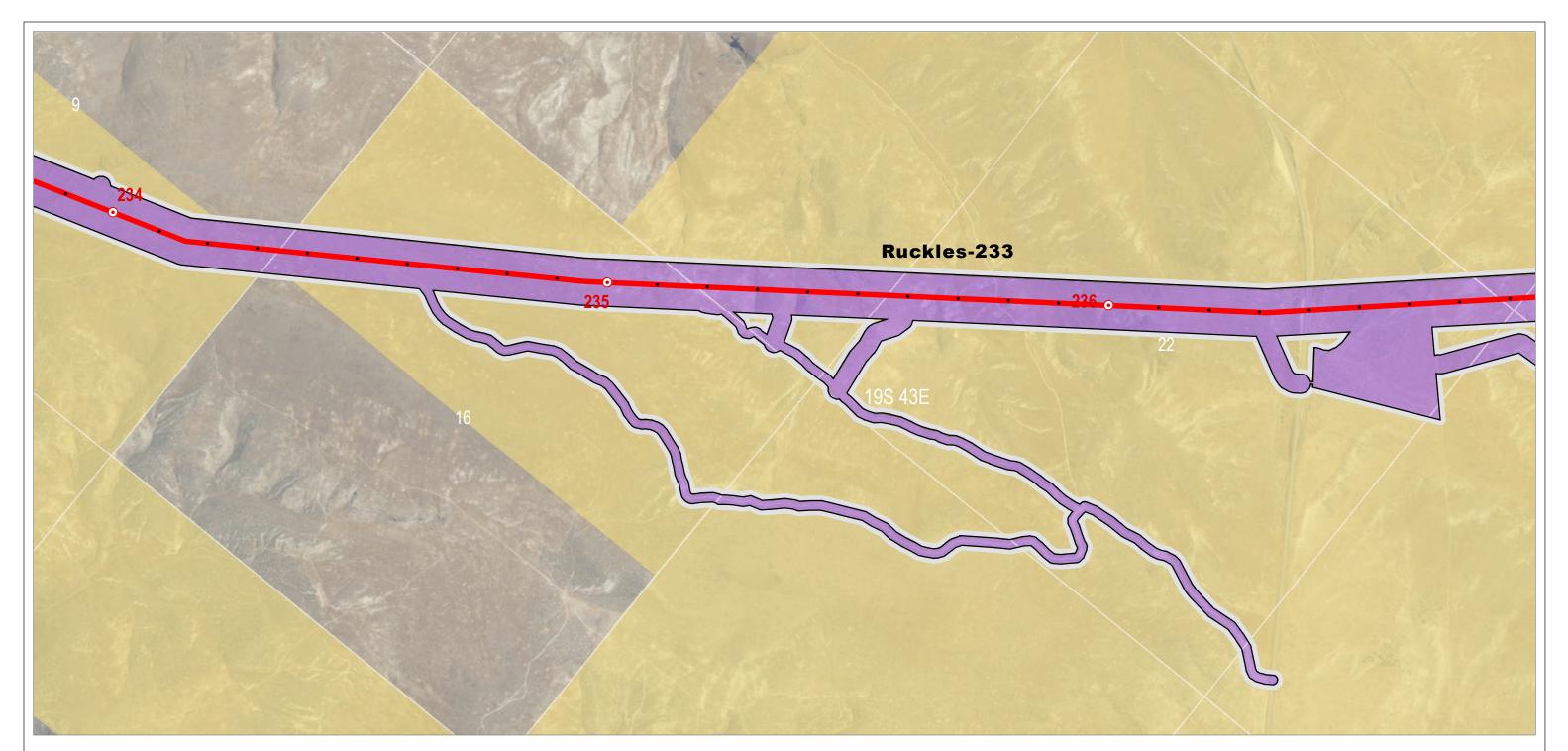
Land Status
Private



Boardman to Hemingway Transmission Line Project

## Attachment I-1 Soil Mapping Units

Proposed Route Malheur County





 $\label{eq:linear} Z:\lineardman_Hemingway\end{tabular} Reports\002\_Oregon\_Energy\_Siting\_Council\03\_Final ASC\Exhibits\Soils\Maps\Attachment\_I_1_Mapbook.mxd$ 

#### Project Features Site Boundary Ruckles Proposed Route Mileposts

Mile

Tenth-mile

#### STATSGO Soil Factors

Bureau of Land Management

Private

Land Status

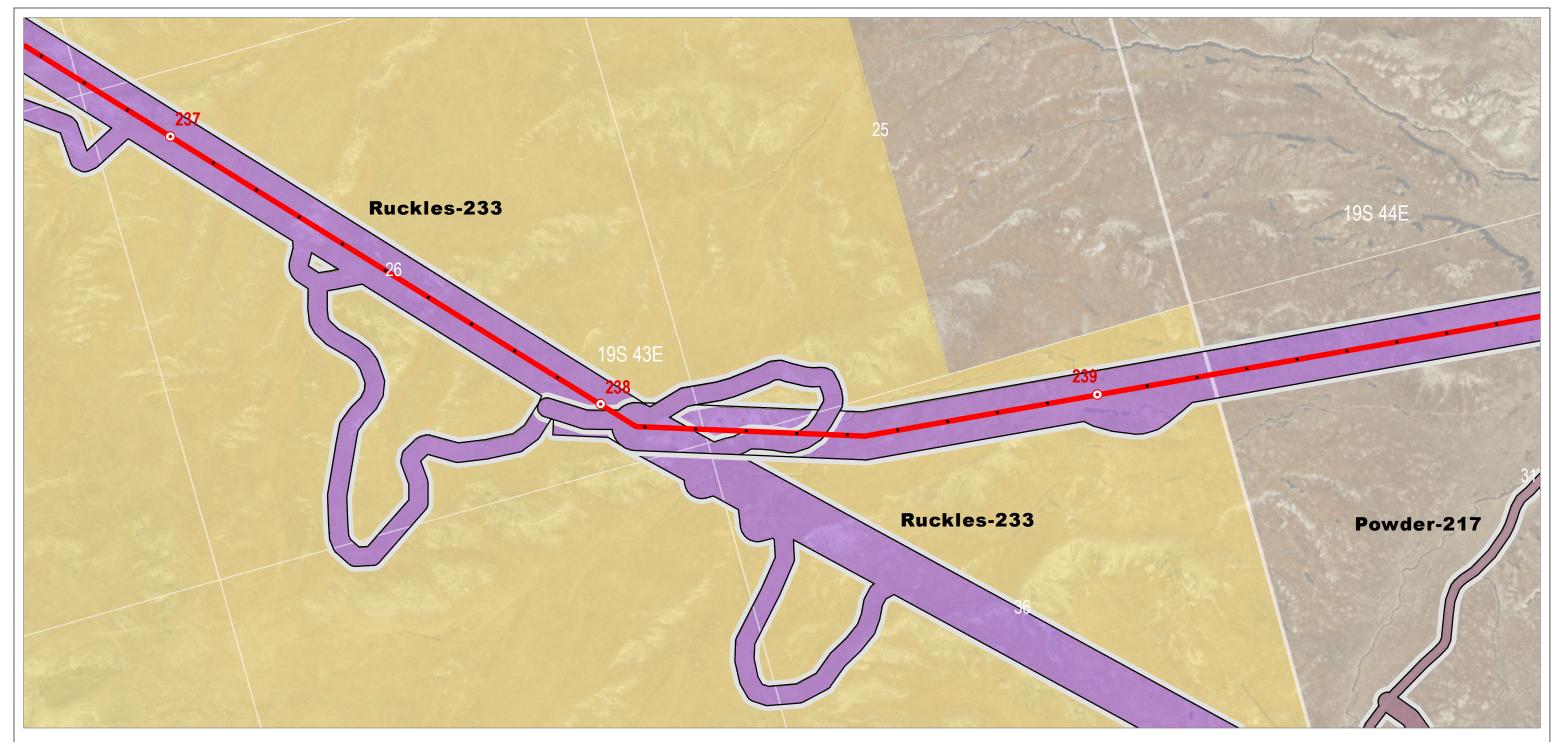
June 2017

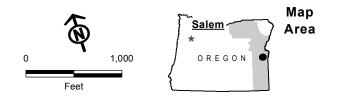


Boardman to Hemingway Transmission Line Project

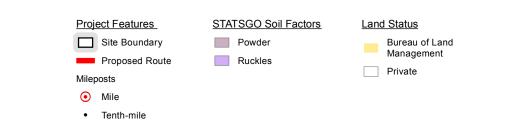
## Attachment I-1 Soil Mapping Units

Proposed Route Malheur County





Z:\UtilServ\Boardman\_Hemingway\Reports\002\_Oregon\_Energy\_Siting\_Council\03\_Final ASC\Exhibits\\_Soils\Maps\Attachment\_I\_1\_Mapbook.mxd

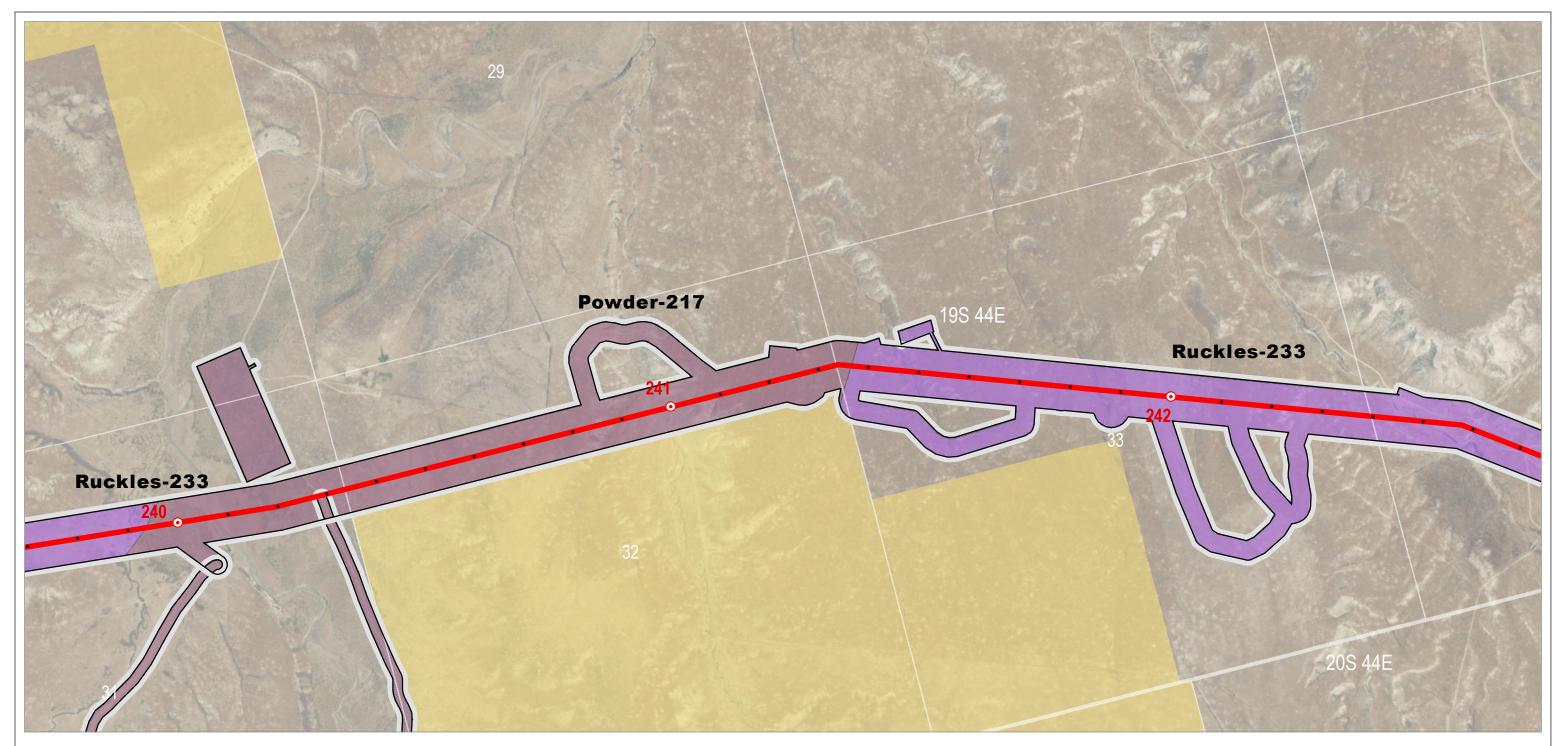


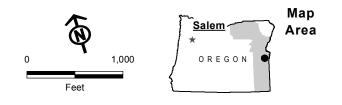


Boardman to Hemingway Transmission Line Project

## Attachment I-1 Soil Mapping Units

Proposed Route Malheur County





Z:\UtilServ\Boardman\_Hemingway\Reports\002\_Oregon\_Energy\_Siting\_Council\03\_Final ASC\Exhibits\\_Soils\Maps\Attachment\_I\_1\_Mapbook.mxd



#### Land Status

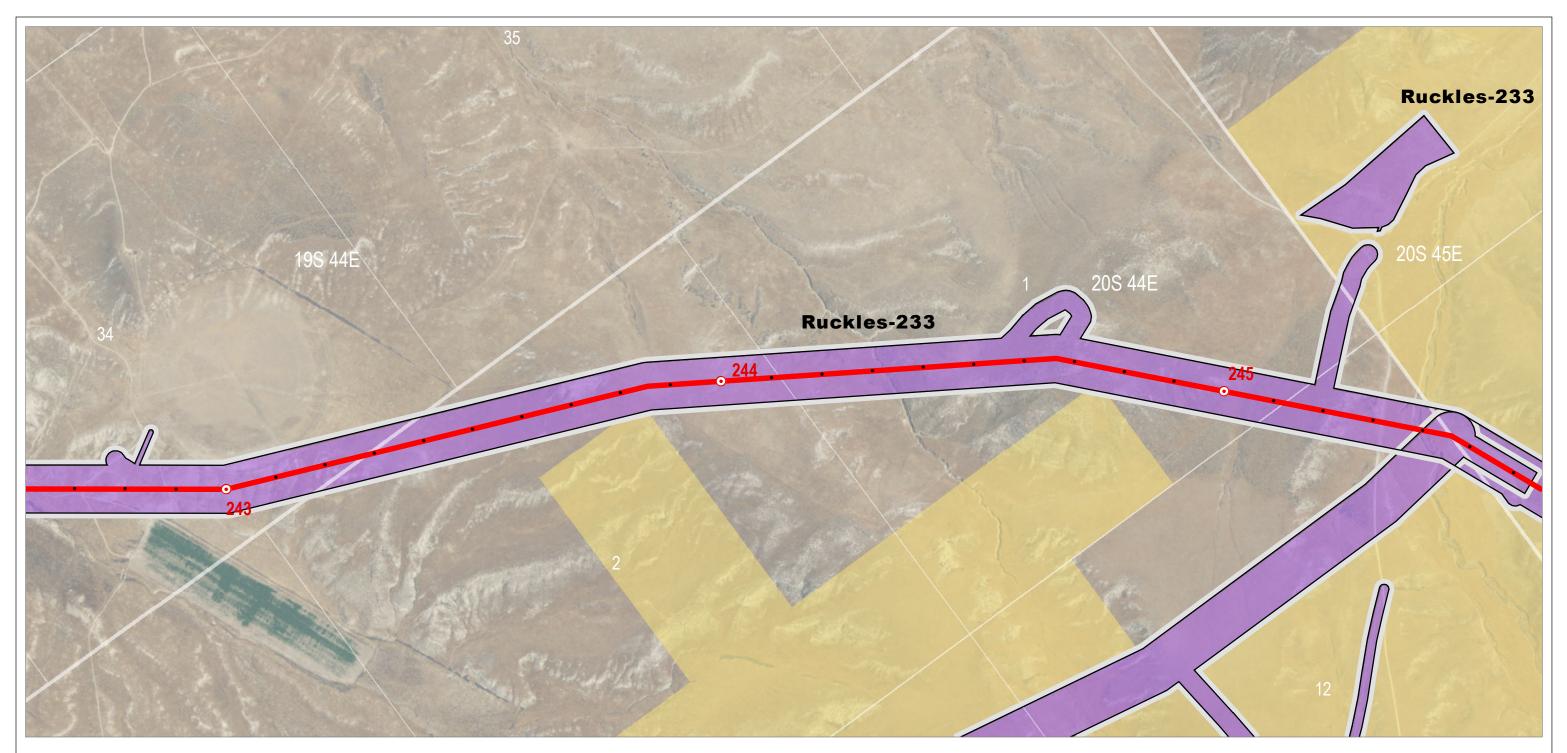
- Bureau of Land Management
- Private



Boardman to Hemingway Transmission Line Project

## Attachment I-1 Soil Mapping Units

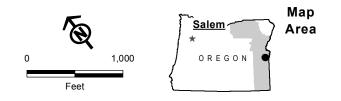
Proposed Route Malheur County



Land Status

Private

Bureau of Land Management



Source(s): BLM, IPC, ODFW, ODOT, NPS, USDA, USFS, USGS, Ventyx, Esri, DigitalGlobe, GeoEys, Earthstar Geographics, CNES/Airbus DS, AEX, Getmapping, Aerogrid, IGN, IGP, swisstopo

Z:\UtilServ\Boardman\_Hemingway\Reports\002\_Oregon\_Energy\_Siting\_Council\03\_Final ASC\Exhibits\\_Soils\Maps\Attachment\_I\_1\_Mapbook.mxd

## Project Features STATSGO Soil Factors Site Boundary Ruckles Proposed Route Nileposts Mile Mile

Tenth-mile

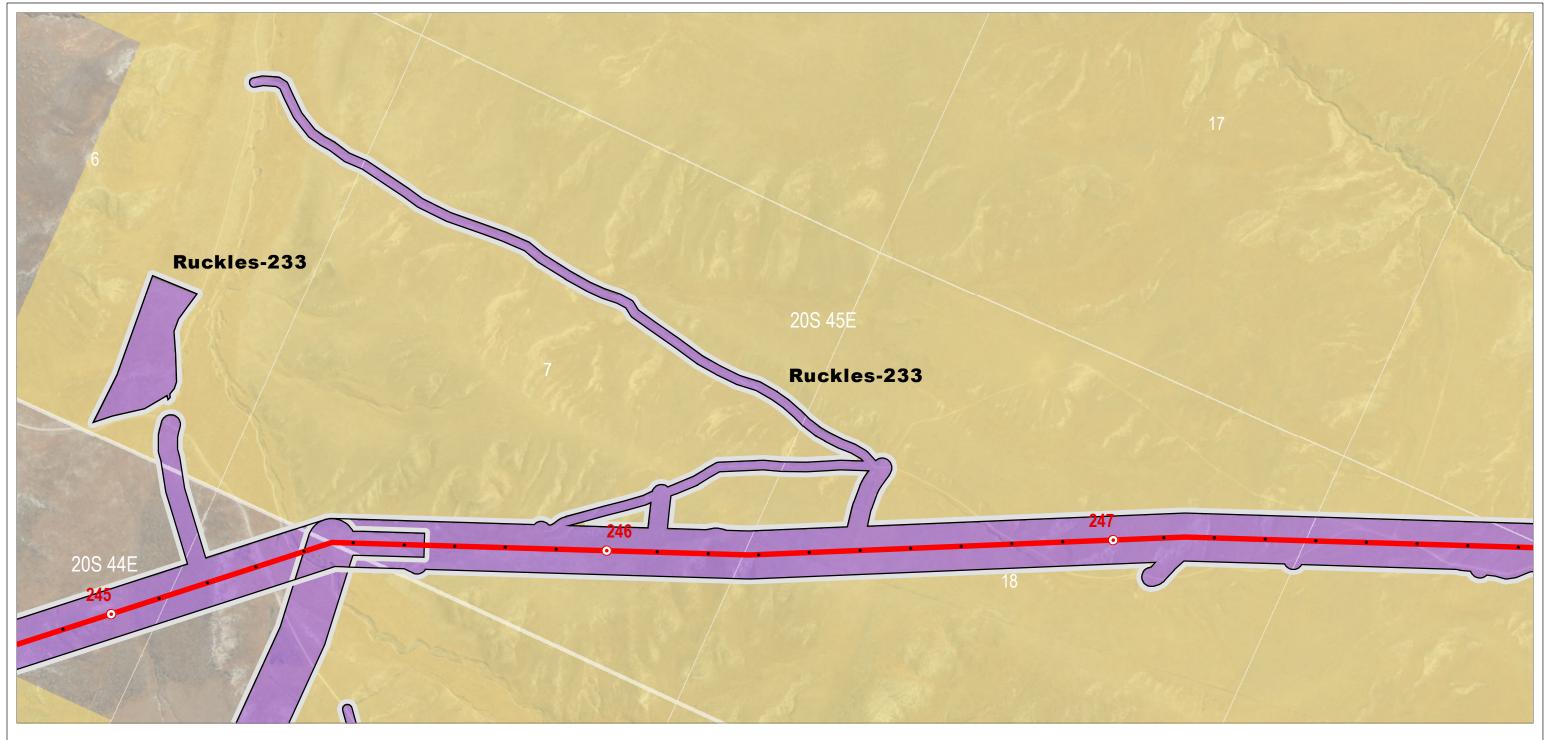
#### June 2017



Boardman to Hemingway Transmission Line Project

## Attachment I-1 Soil Mapping Units

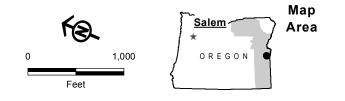
Proposed Route Malheur County



Land Status

Private

Bureau of Land Management



Source(s): BLM, IPC, ODFW, ODOT, NPS, USDA, USFS, USGS, Ventyx, Esri, DigitalGlobe, GeoEys, Earthstar Geographics, CNES/Airbus DS, AEX, Getmapping, Aerogrid, IGN, IGP, swisstopo

Z:\UtilServ\Boardman\_Hemingway\Reports\002\_Oregon\_Energy\_Siting\_Council\03\_Final ASC\Exhibits\\_Soils\Maps\Attachment\_I\_1\_Mapbook.mxd

June 2017

## Project Features STATSGO Soil Factors Site Boundary Ruckles Proposed Route Nile

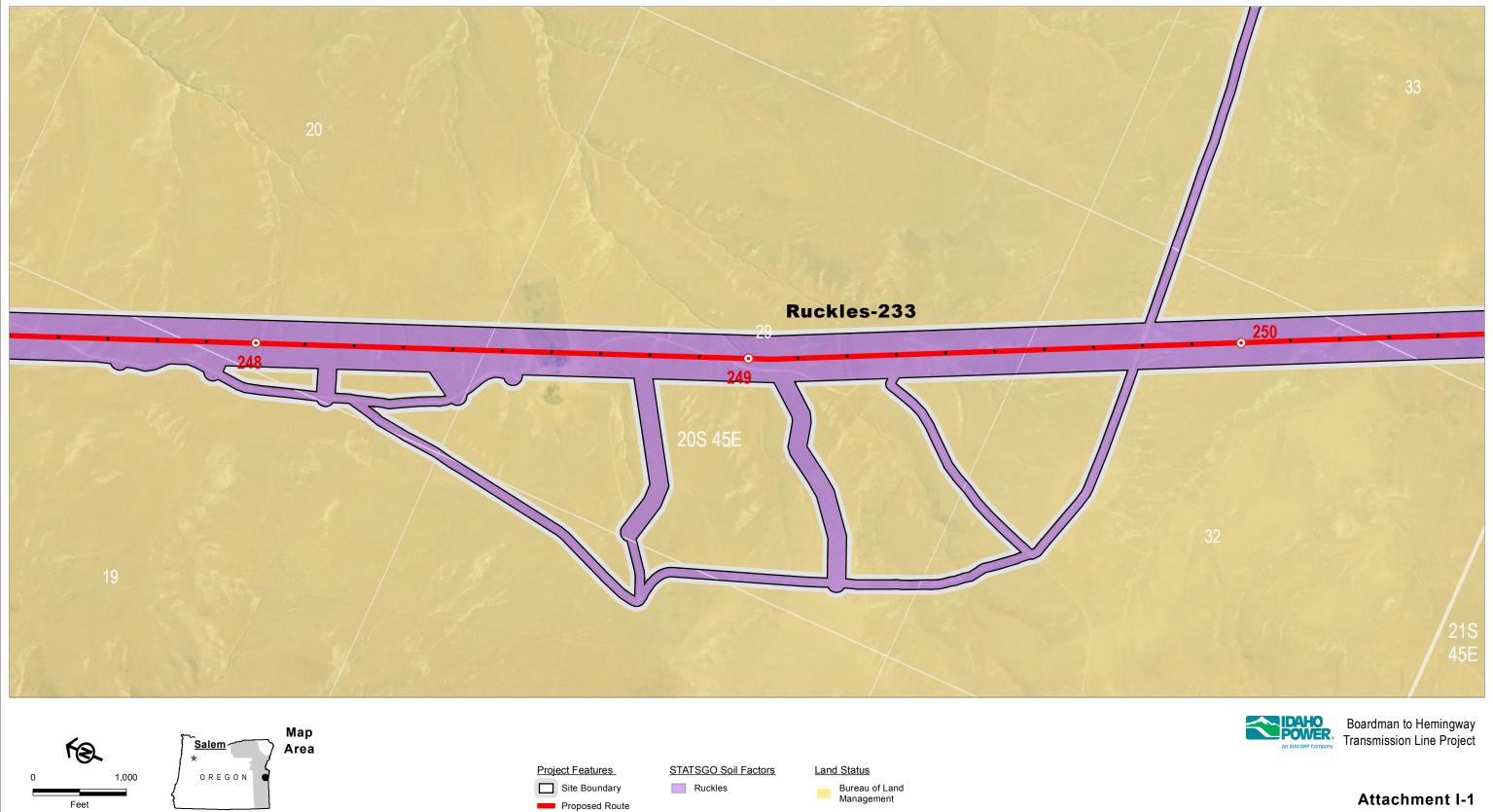
Tenth-mile



Boardman to Hemingway Transmission Line Project

## Attachment I-1 Soil Mapping Units

Proposed Route Malheur County



Mileposts

Mile

Tenth-mile

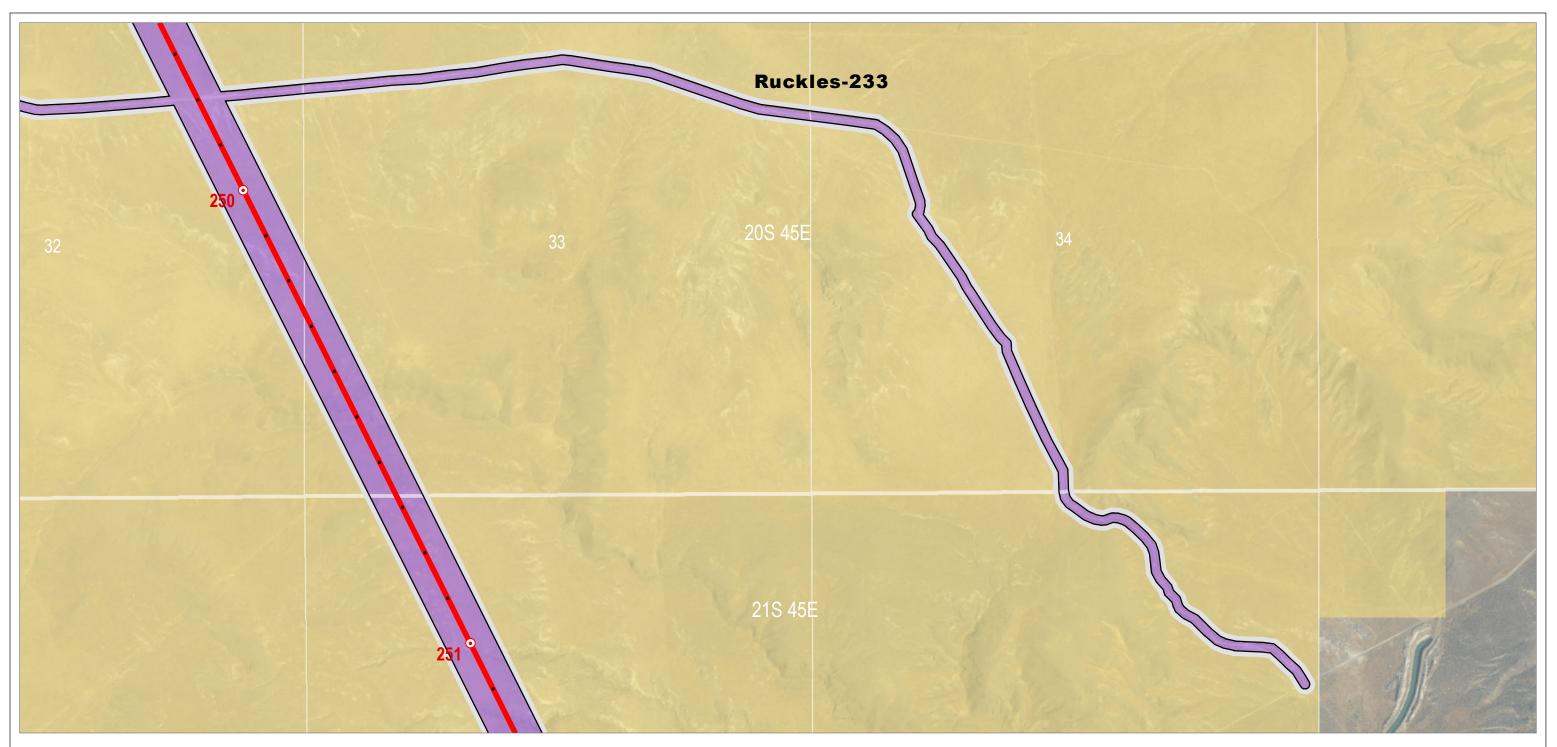
Source(s): BLM, IPC, ODFW, ODOT, NPS, USDA, USFS, USGS, Ventyx, Esri, DigitalGlobe, GeoEys, Earthstar Geographics, CNES/Airbus DS, AEX, Getmapping, Aerogrid, IGN, IGP, swisstopo

Z:\UtilServ\Boardman\_Hemingway\Reports\002\_Oregon\_Energy\_Siting\_Council\03\_Final ASC\Exhibits\I\_Soils\Maps\Attachment\_I\_1\_Mapbook.mxd

June 2017

## Attachment I-1 Soil Mapping Units

Proposed Route Malheur County





Z:\UtilServ\Boardman\_Hemingway\Reports\002\_Oregon\_Energy\_Siting\_Council\03\_Final ASC\Exhibits\I\_Soils\Maps\Attachment\_I\_1\_Mapbook.mxd

#### Project Features STATSGO Soil Factors Site Boundary Ruckles Proposed Route Mileposts

#### Mile

Tenth-mile

#### Land Status

Bureau of Land Management

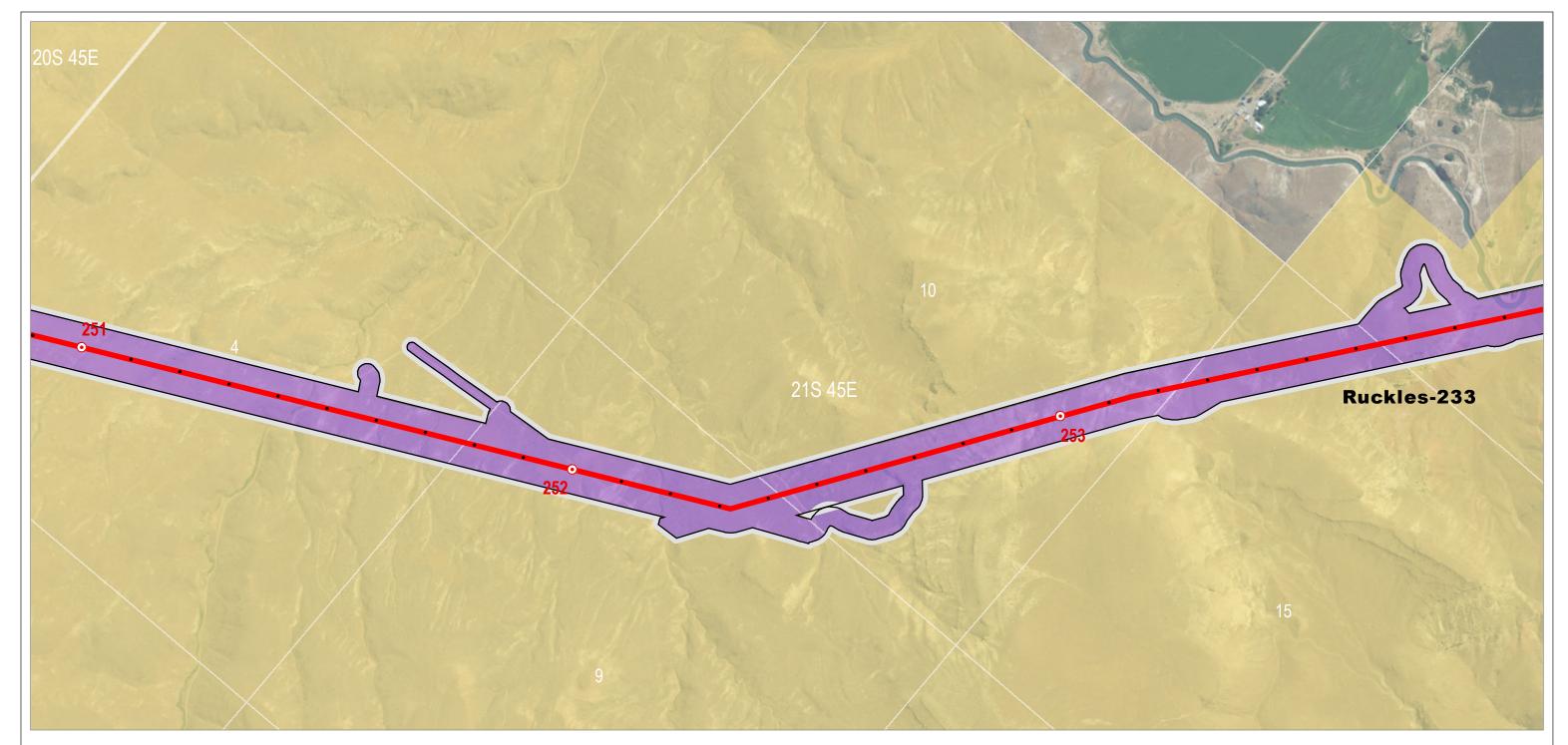
Private

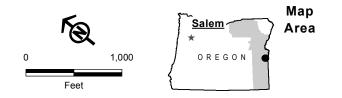


Boardman to Hemingway Transmission Line Project

## Attachment I-1 Soil Mapping Units

Proposed Route Malheur County





 $\label{eq:linear} Z:\lineardman_Hemingway\ensuremath{\columnwidth\columnwidth\c$ 

## Project Features STATSGO Soil Factors Site Boundary Ruckles Proposed Route Nileposts Mile Mile

Tenth-mile

Land Status

Private

Bureau of Land Management

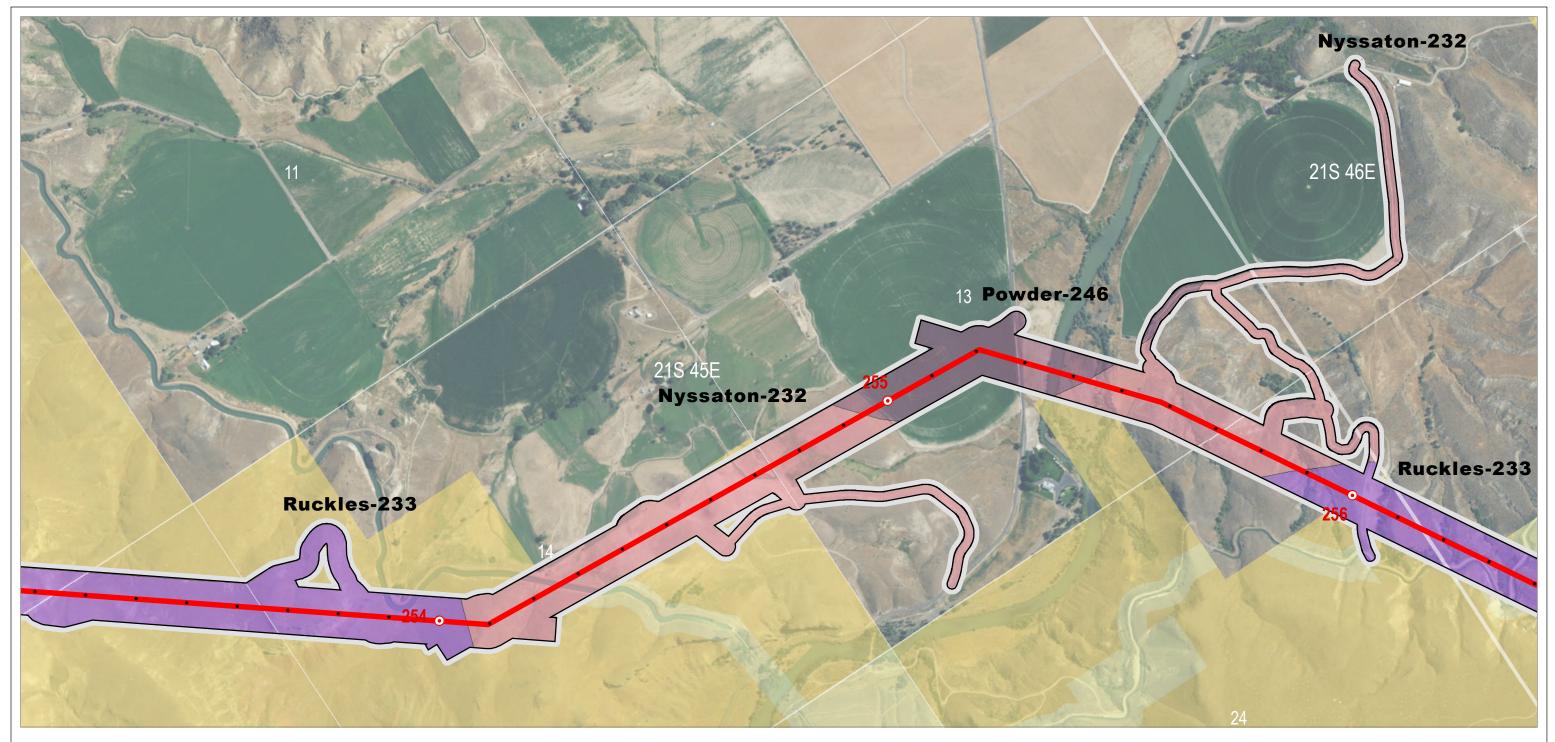
June 2017

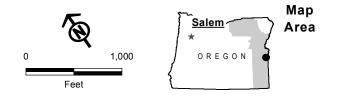


Boardman to Hemingway Transmission Line Project

## Attachment I-1 Soil Mapping Units

Proposed Route Malheur County





Z:\UtilServ\Boardman\_Hemingway\Reports\002\_Oregon\_Energy\_Siting\_Council\03\_Final ASC\Exhibits\I\_Soils\Maps\Attachment\_I\_1\_Mapbook.mxd



#### Land Status

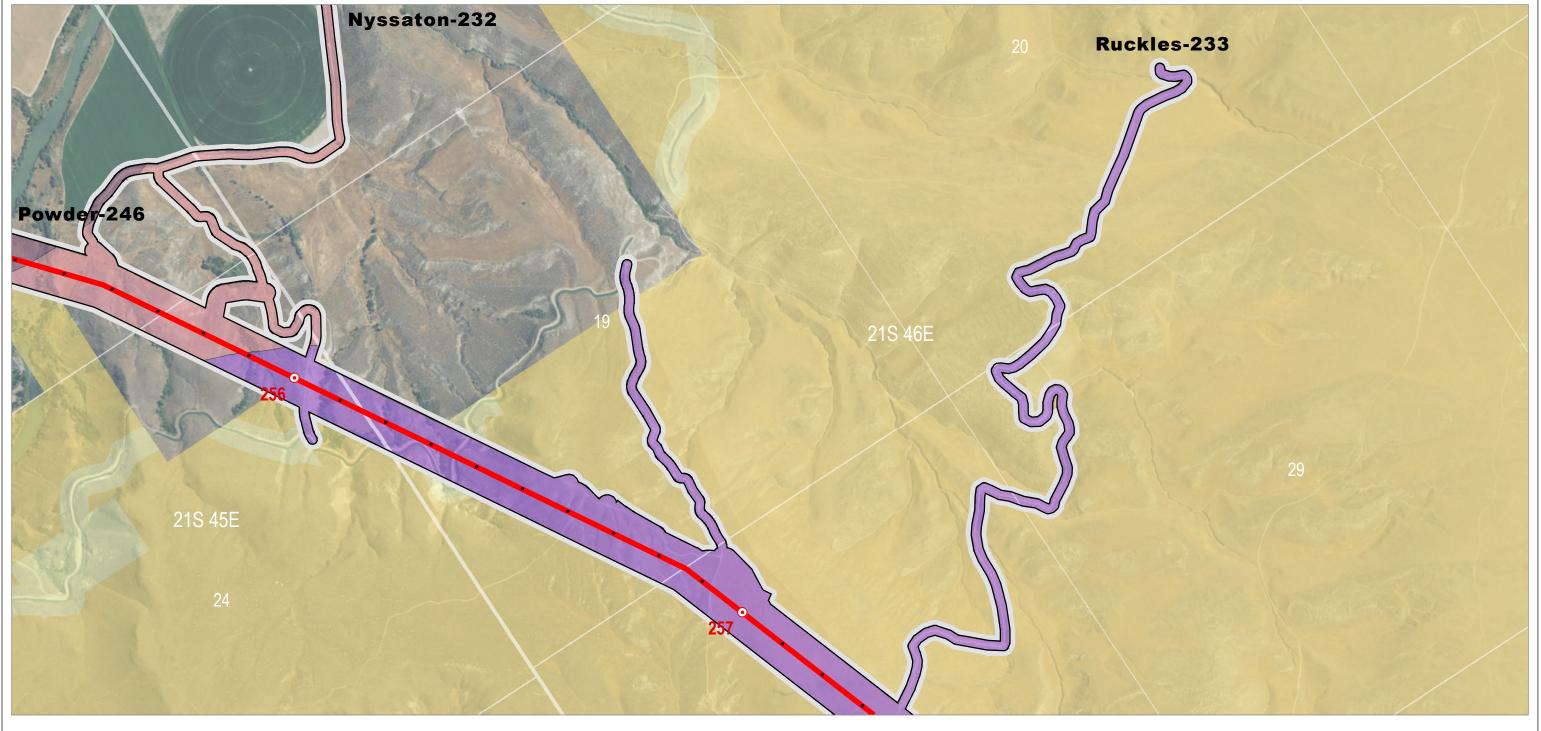
- Bureau of Land Management
- Bureau of Reclamation
- Private

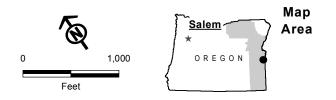


Boardman to Hemingway Transmission Line Project


## Attachment I-1 Soil Mapping Units

Proposed Route Malheur County





Z:\UtilServ\Boardman\_Hemingway\Reports\002\_Oregon\_Energy\_Siting\_Council\03\_Final ASC\Exhibits\I\_Soils\Maps\Attachment\_I\_1\_Mapbook.mxd



#### Land Status

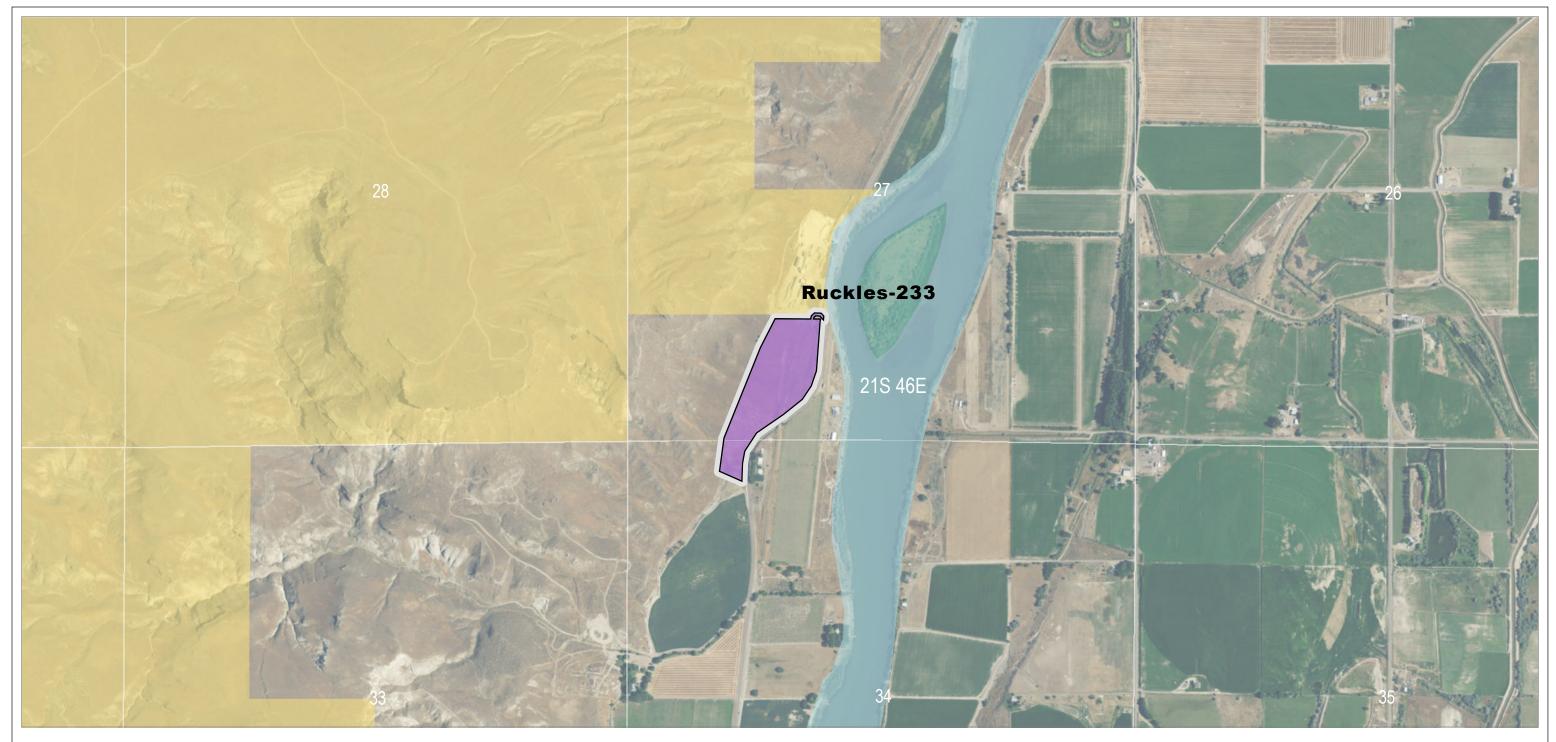
- Bureau of Land Management
- Bureau of Reclamation
- Private



Boardman to Hemingway Transmission Line Project

## Attachment I-1 Soil Mapping Units

Proposed Route Malheur County





 $\label{eq:linear} Z:\lineardman_Hemingway\ensuremath{\columnwidth\columnwidth\c$ 

Project Features
Site Boundary

y STATSGO Soil Factors Ruckles

#### Land Status

- Bureau of Land Management
- Fish and Wildlife Service
- Private
- State or Local

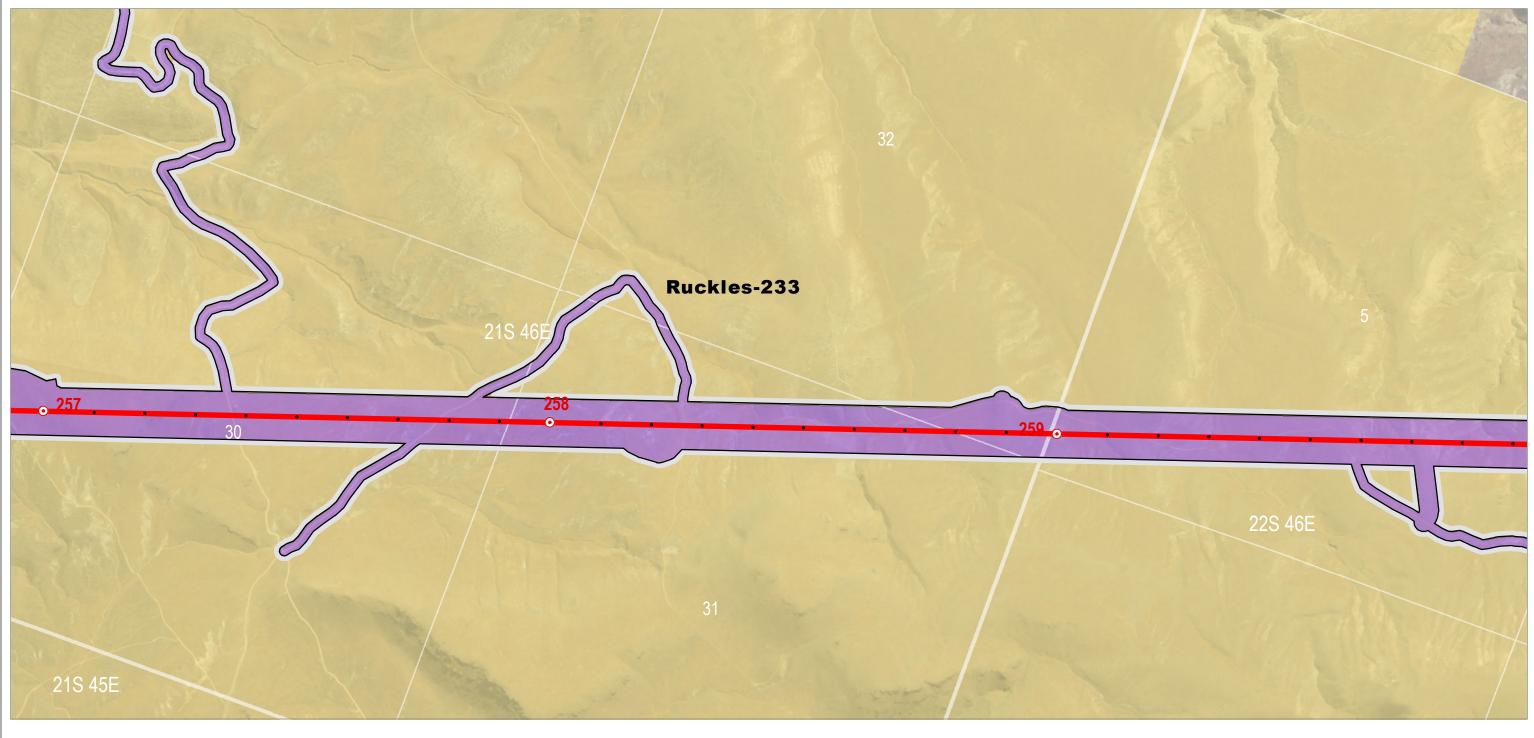
June 2017



Boardman to Hemingway Transmission Line Project

## Attachment I-1 Soil Mapping Units

Proposed Route Malheur County





 $\label{eq:linear} Z:UtilServ|Boardman_Hemingway|Reports|002_Oregon_Energy_Siting_Council\03_Final ASC|Exhibits|I_Soils|Maps|Attachment_I_1_Mapbook.mxd$ 

## Project Features STATSGO Soil Factors Site Boundary Ruckles Proposed Route Nileposts Mile Nile

Land Status

Private

Bureau of Land Management

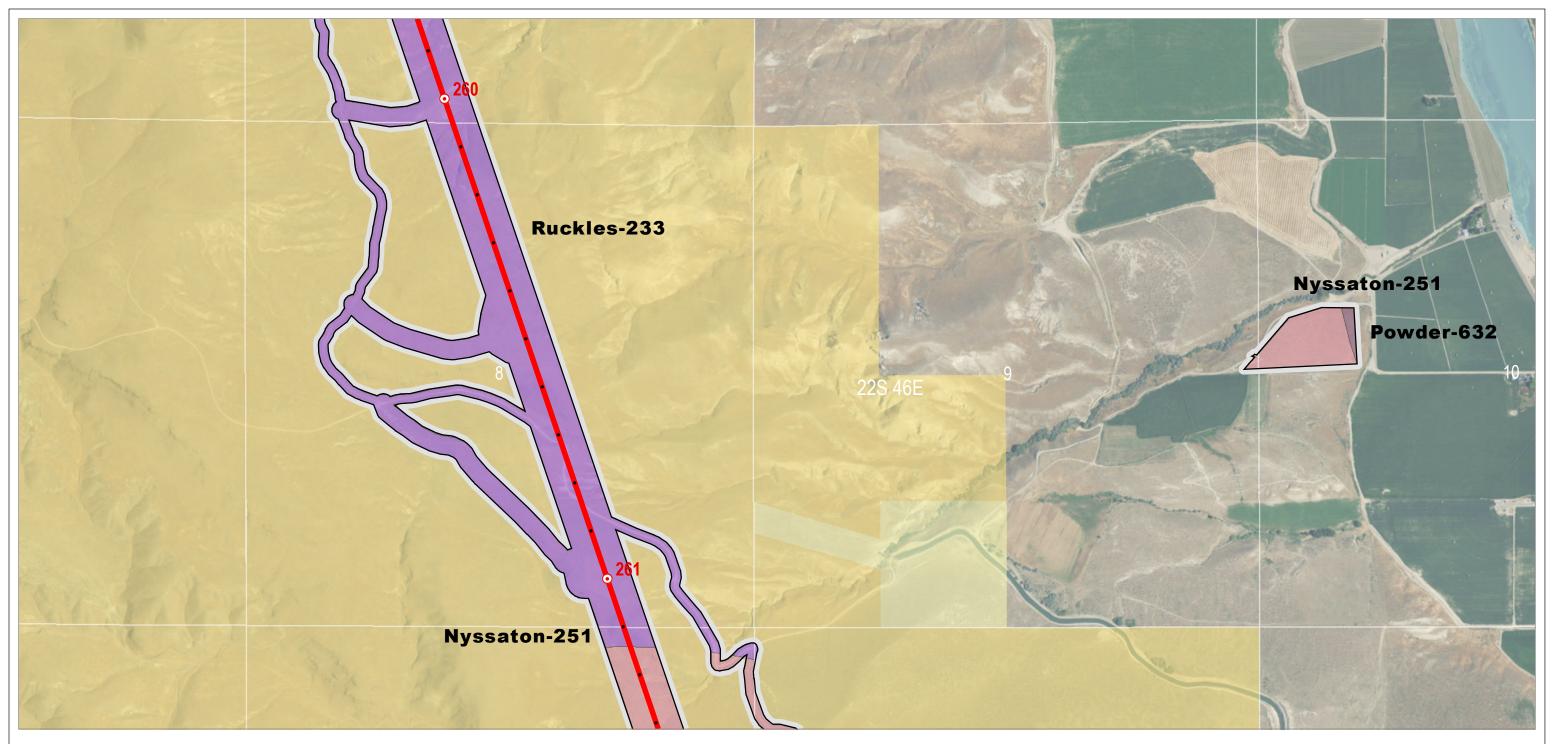
Tenth-mile

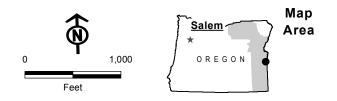


Boardman to Hemingway Transmission Line Project

## Attachment I-1 Soil Mapping Units

Proposed Route Malheur County





Z:\UtilServ\Boardman\_Hemingway\Reports\002\_Oregon\_Energy\_Siting\_Council\03\_Final ASC\Exhibits\\_Soils\Maps\Attachment\_I\_1\_Mapbook.mxd

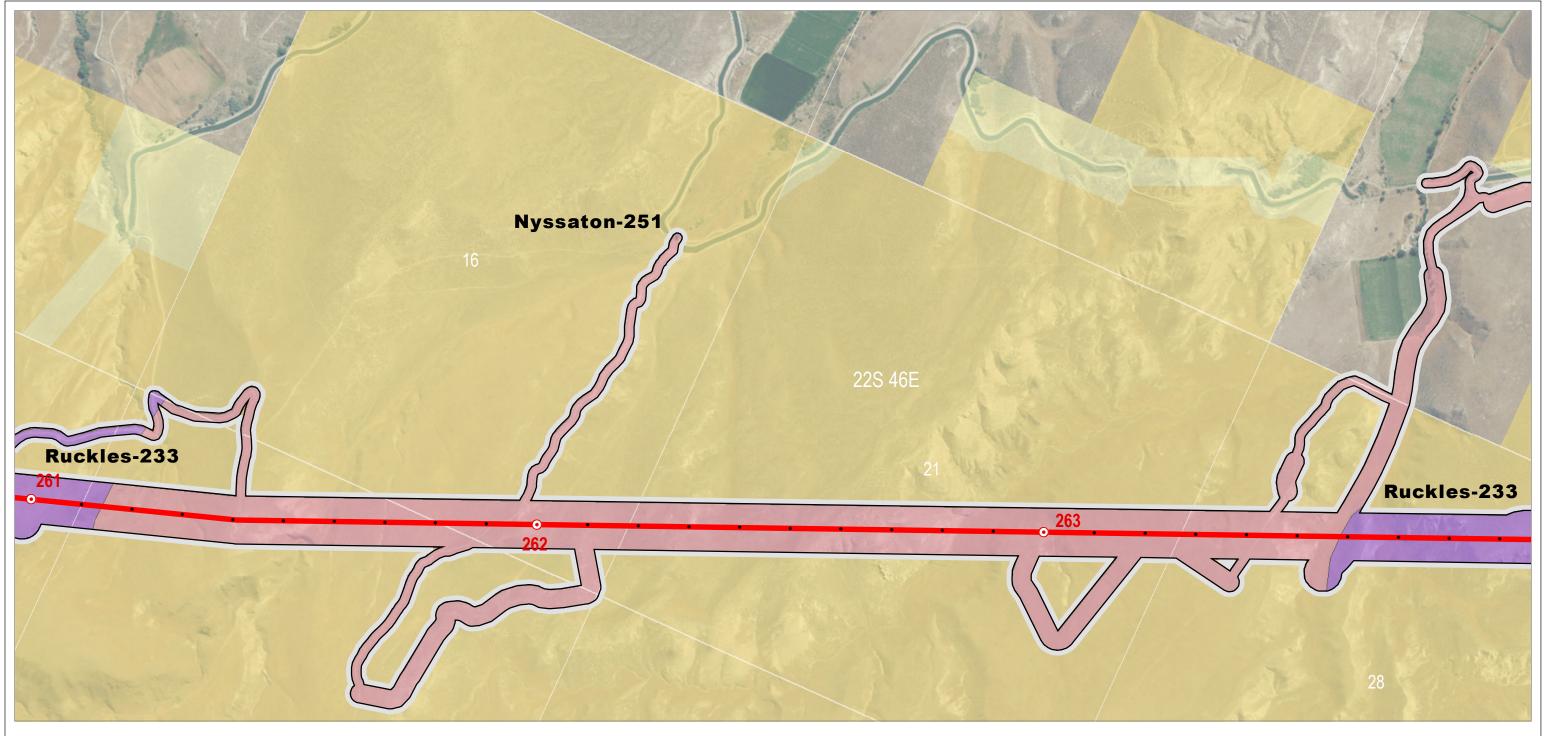




Boardman to Hemingway Transmission Line Project

## Attachment I-1 Soil Mapping Units

Proposed Route Malheur County





Z:\UtilServ\Boardman\_Hemingway\Reports\002\_Oregon\_Energy\_Siting\_Council\03\_Final ASC\Exhibits\\_Soils\Maps\Attachment\_I\_1\_Mapbook.mxd

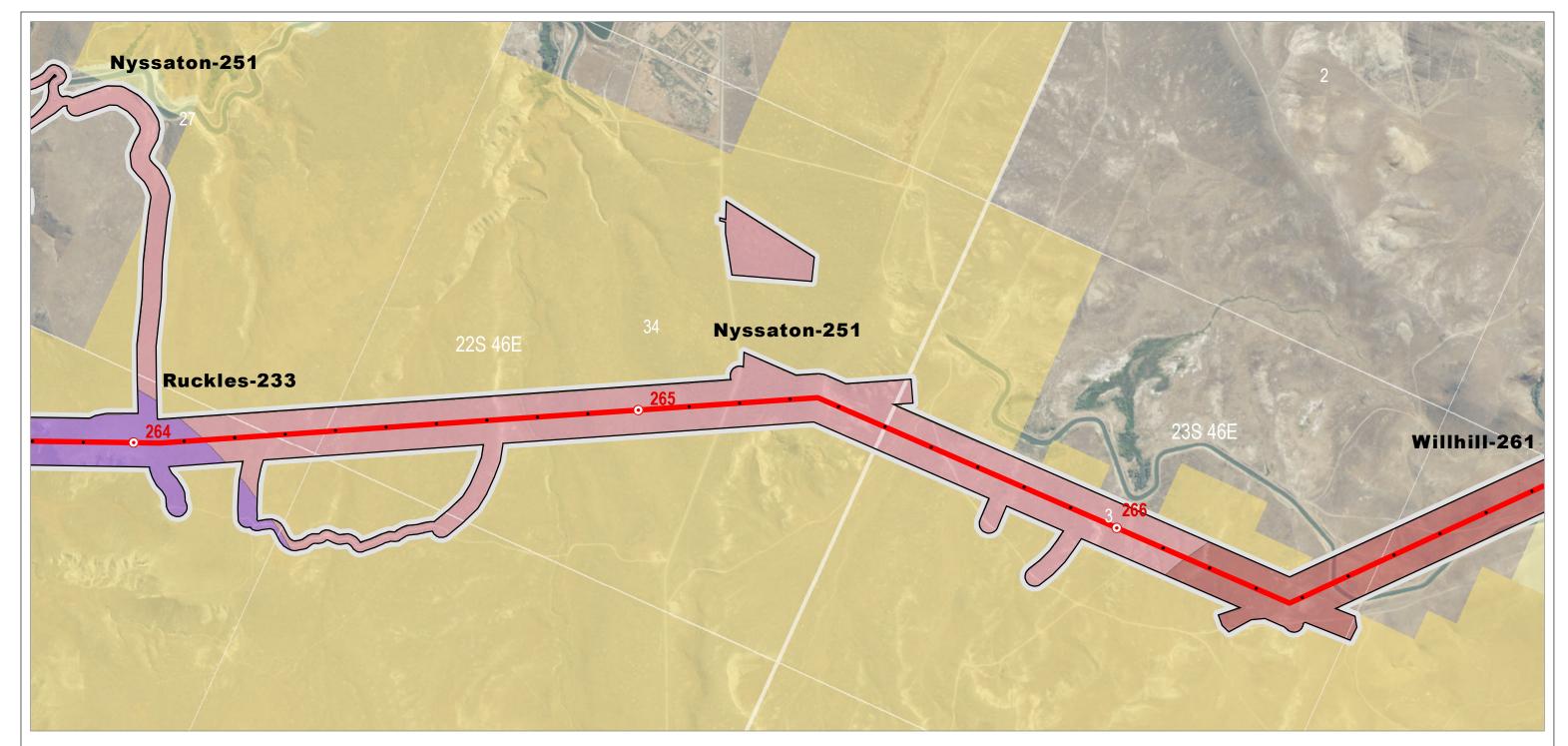
# Project Features STATSGO Soil Factors Land Status Site Boundary Nyssaton Bureau of Land Management Proposed Route Ruckles Bureau of Reclamation Mileosts Private • Tenth-mile Tenth-mile

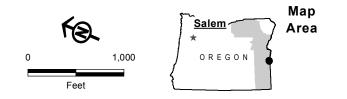


Boardman to Hemingway Transmission Line Project


## Attachment I-1 Soil Mapping Units

Proposed Route Malheur County





Z:\UtilServ\Boardman\_Hemingway\Reports\002\_Oregon\_Energy\_Siting\_Council\03\_Final ASC\Exhibits\I\_Soils\Maps\Attachment\_I\_1\_Mapbook.mxd



#### Land Status

- Bureau of Land Management
- Bureau of Reclamation

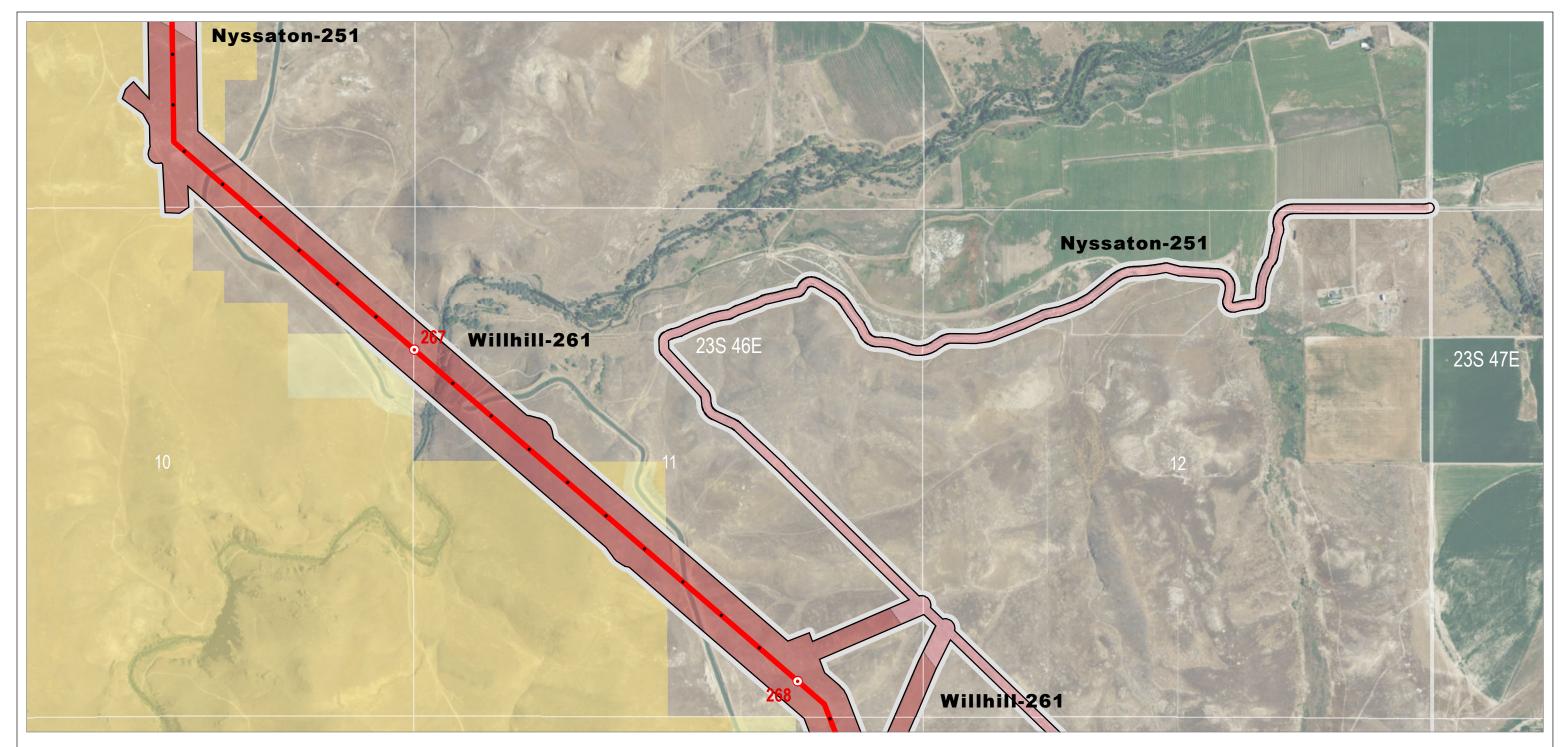
#### Private

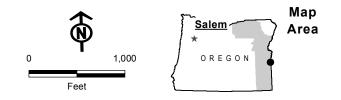


Boardman to Hemingway Transmission Line Project

## Attachment I-1 Soil Mapping Units

Proposed Route Malheur County





Z:\UtilServ\Boardman\_Hemingway\Reports\002\_Oregon\_Energy\_Siting\_Council\03\_Final ASC\Exhibits\\_Soils\Maps\Attachment\_I\_1\_Mapbook.mxd

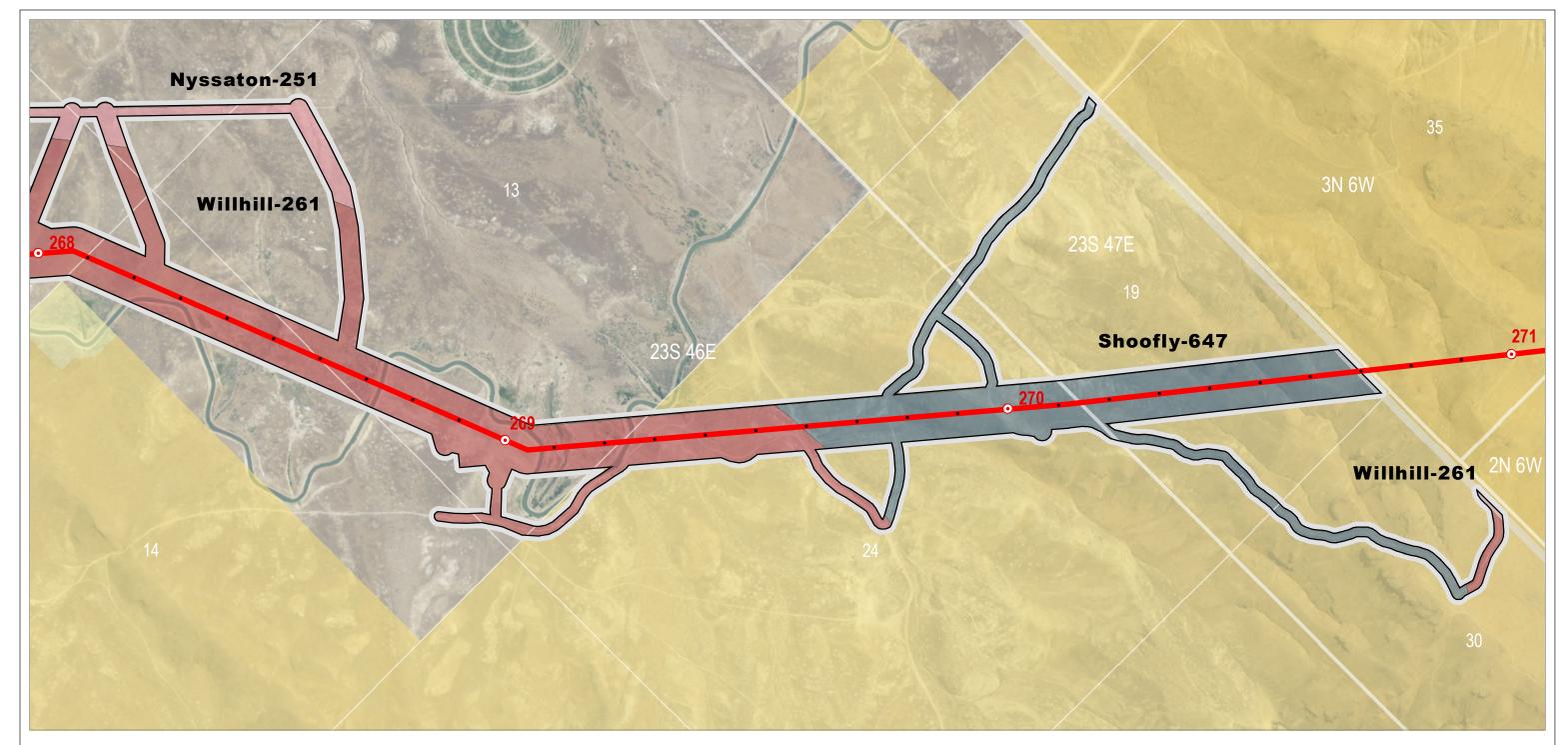


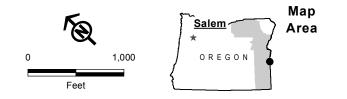


Boardman to Hemingway Transmission Line Project

## Attachment I-1 Soil Mapping Units

Proposed Route Malheur County





Z:\UtilServ\Boardman\_Hemingway\Reports\002\_Oregon\_Energy\_Siting\_Council\03\_Final ASC\Exhibits\\_Soils\Maps\Attachment\_I\_1\_Mapbook.mxd



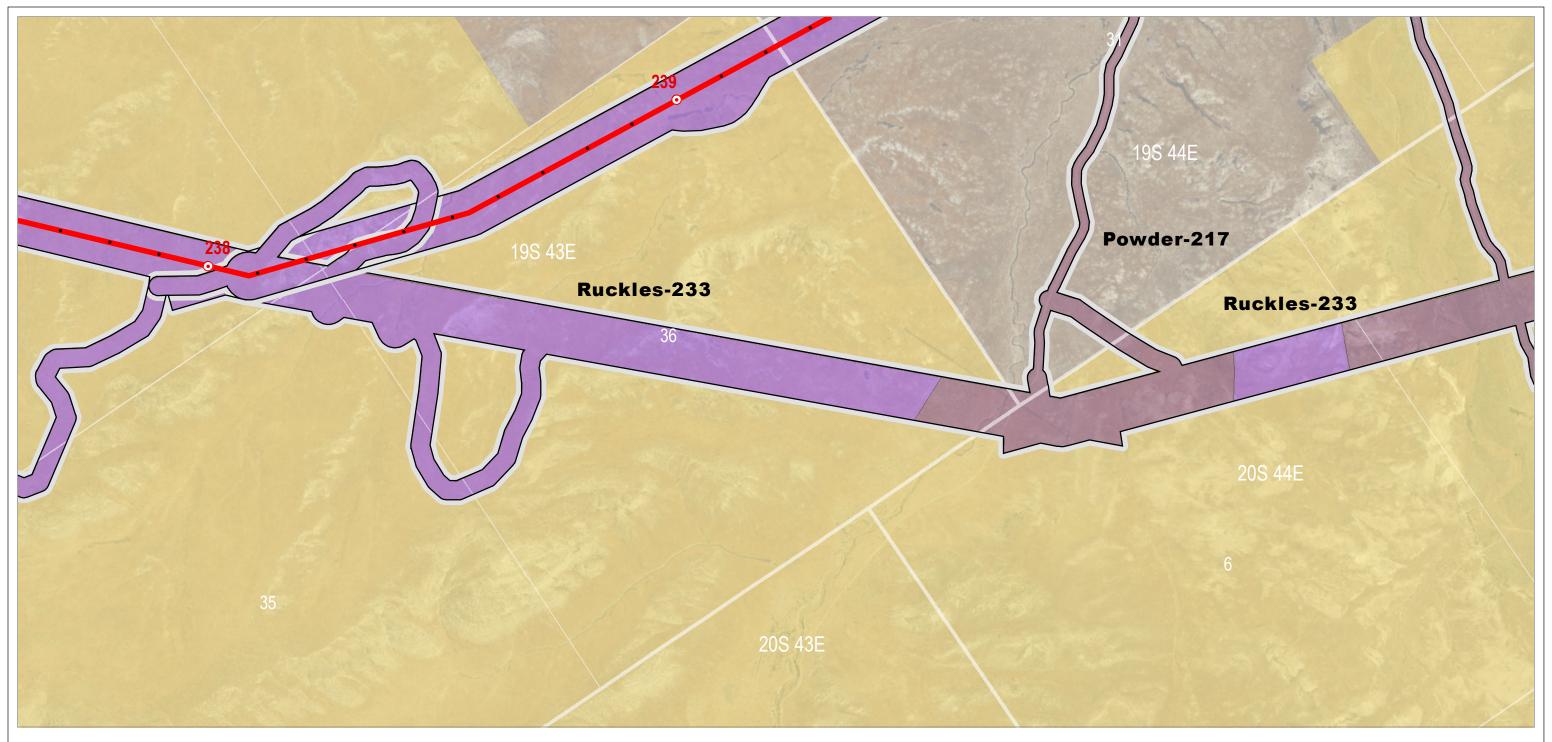
June 2017

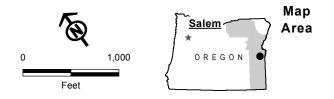


Boardman to Hemingway Transmission Line Project

## Attachment I-1 Soil Mapping Units

Proposed Route Malheur County





Z:\UtilServ\Boardman\_Hemingway\Reports\002\_Oregon\_Energy\_Siting\_Council\03\_Final ASC\Exhibits\\_Soils\Maps\Attachment\_I\_1\_Mapbook.mxd



#### Land Status

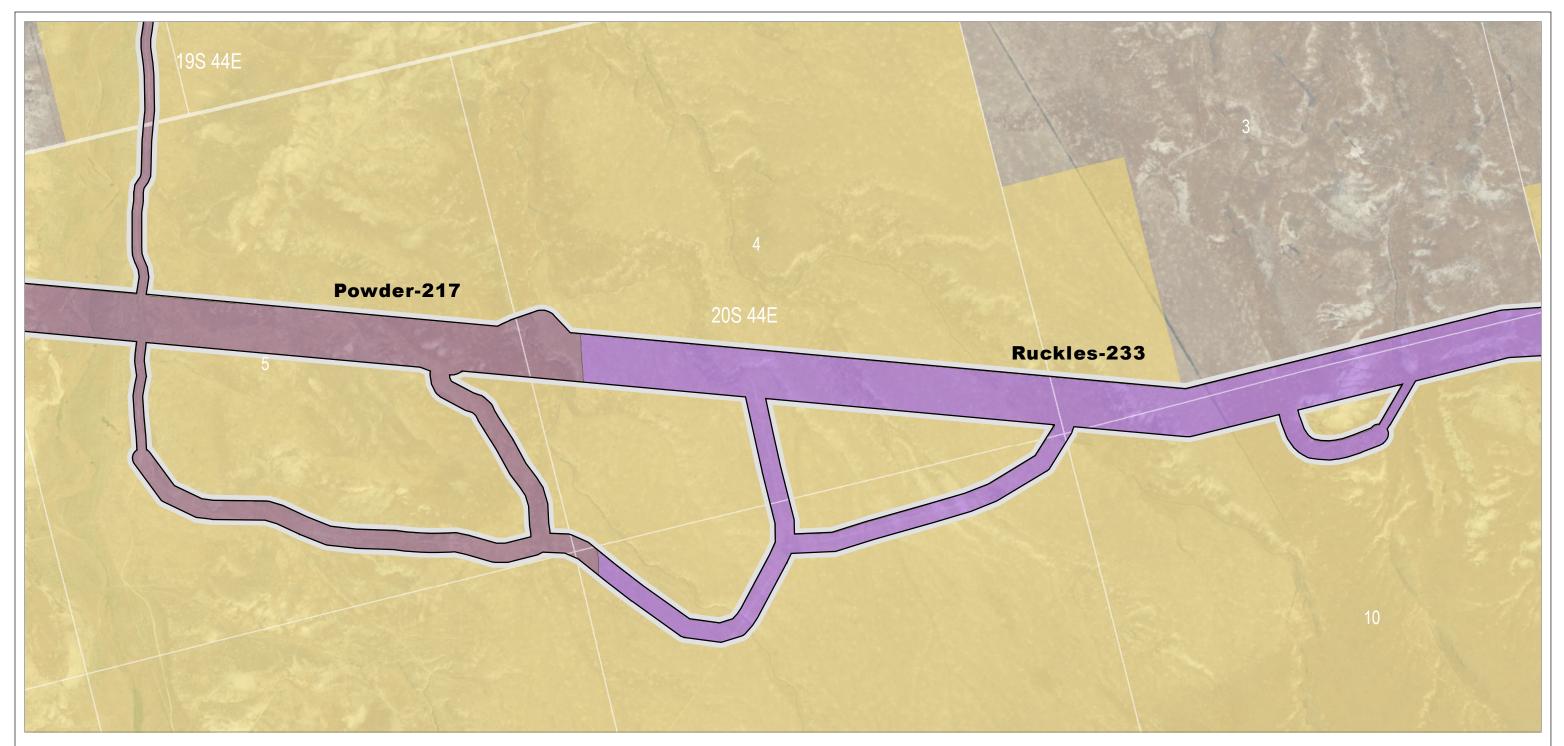
- Bureau of Land Management
- Private

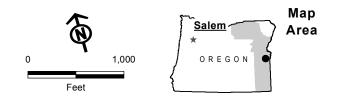


Boardman to Hemingway Transmission Line Project

## Attachment I-1 Soil Mapping Units

Double Mountain Alternative Malheur County





Z:\UtilServ\Boardman\_Hemingway\Reports\002\_Oregon\_Energy\_Siting\_Council\03\_Final ASC\Exhibits\\_Soils\Maps\Attachment\_I\_1\_Mapbook.mxd

Project Features Site Boundary STATSGO Soil Factors

Powder

Ruckles

Land Status

Bureau of Land Management

Private

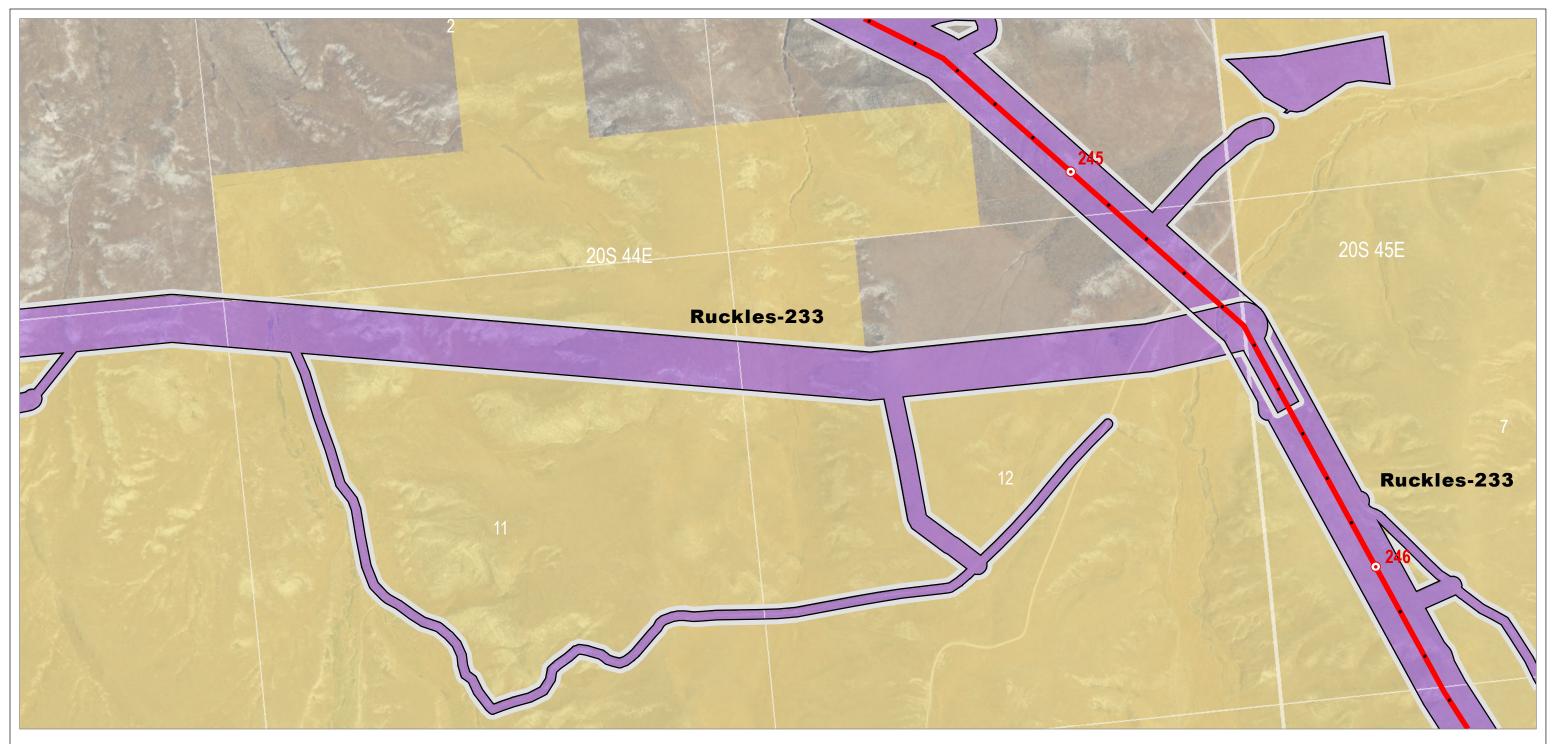
June 2017



Boardman to Hemingway Transmission Line Project

#### Attachment I-1 Soil Mapping Units

Double Mountain Alternative Malheur County





Z:\UtilServ\Boardman\_Hemingway\Reports\002\_Oregon\_Energy\_Siting\_Council\03\_Final ASC\Exhibits\I\_Soils\Maps\Attachment\_I\_1\_Mapbook.mxd

#### Project Features Site Boundary Ruckles Proposed Route Mileposts

Mile

Tenth-mile

#### STATSGO Soil Factors

#### Land Status

Bureau of Land Management

Private

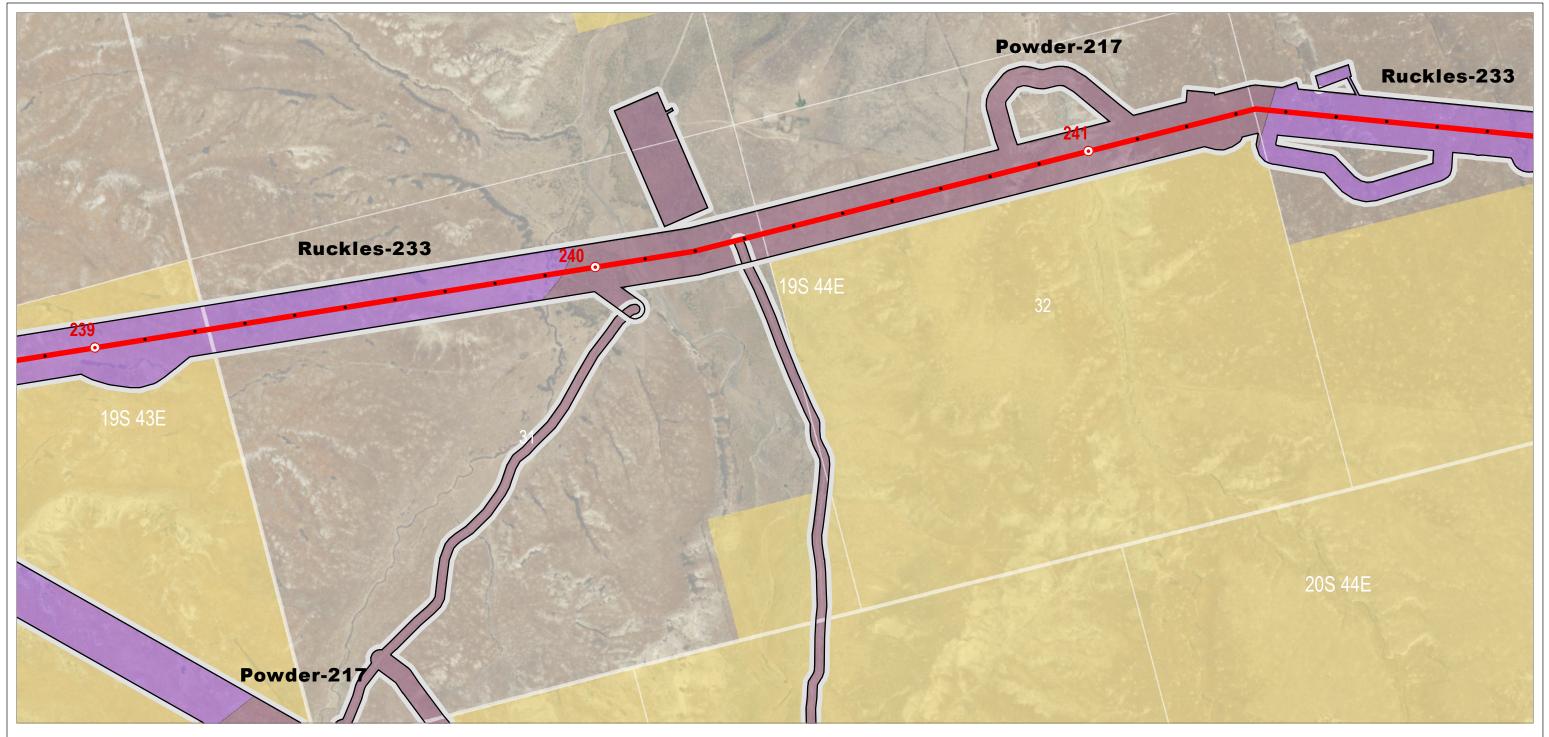
June 2017



Boardman to Hemingway Transmission Line Project

#### Attachment I-1 Soil Mapping Units

Double Mountain Alternative Malheur County



Land Status

Private


Bureau of Land Management



Source(s): BLM, IPC, ODFW, ODOT, NPS, USDA, USFS, USGS, Ventyx, Esri, DigitalGlobe, GeoEys, Earthstar Geographics, CNES/Airbus DS, AEX, Getmapping, Aerogrid, IGN, IGP, swisstopo

Z:\UtilServ\Boardman\_Hemingway\Reports\002\_Oregon\_Energy\_Siting\_Council\03\_Final ASC\Exhibits\\_Soils\Maps\Attachment\_I\_1\_Mapbook.mxd

June 2017

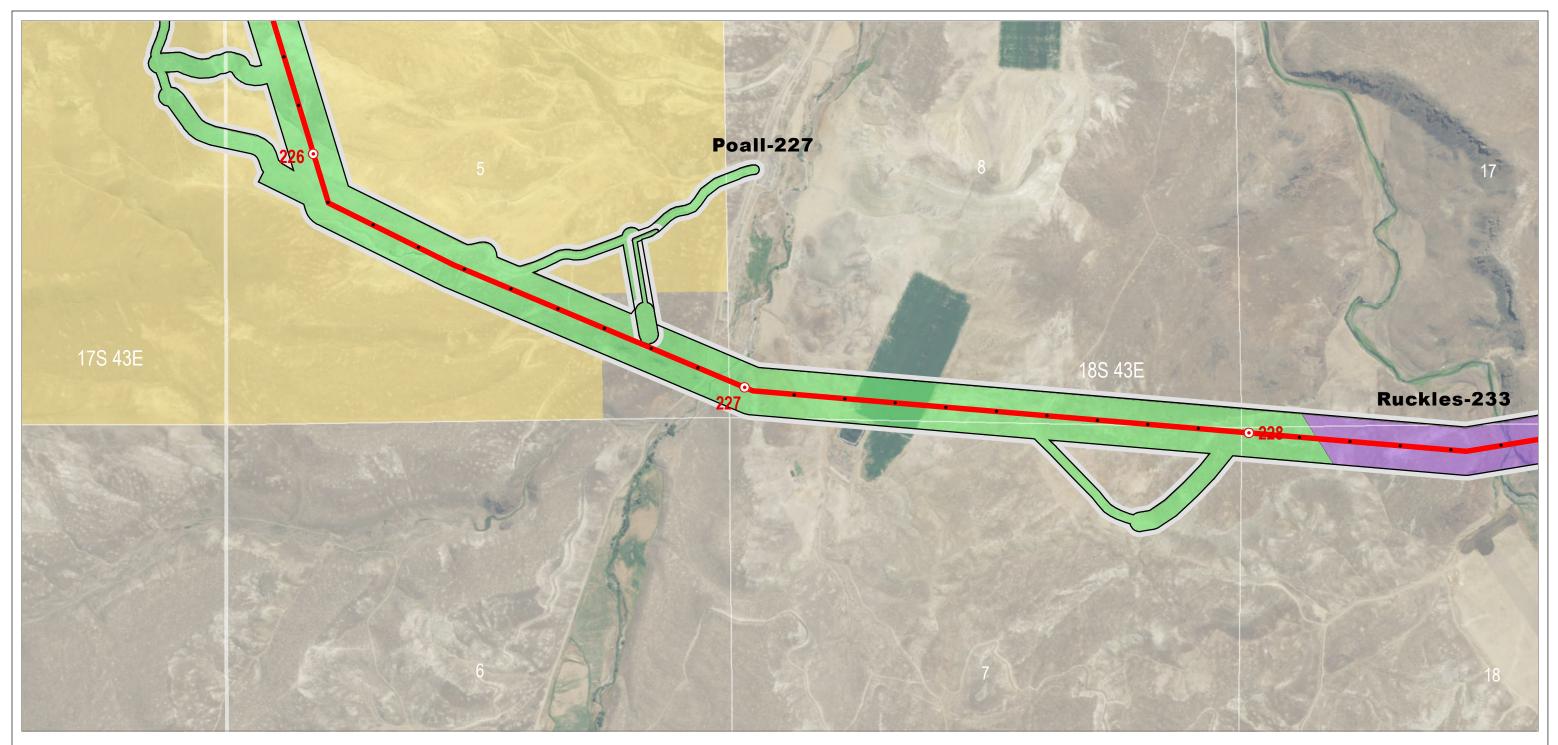




Boardman to Hemingway Transmission Line Project

## Attachment I-1 Soil Mapping Units

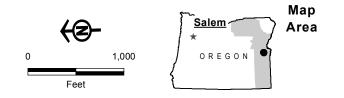
Double Mountain Alternative Malheur County



STATSGO Soil Factors

Poall

Ruckles



Source(s): BLM, IPC, ODFW, ODOT, NPS, USDA, USFS, USGS, Ventyx, Esri, DigitalGlobe, GeoEys, Earthstar Geographics, CNES/Airbus DS, AEX, Getmapping, Aerogrid, IGN, IGP, swisstopo

Z:\UtilServ\Boardman\_Hemingway\Reports\002\_Oregon\_Energy\_Siting\_Council\03\_Final ASC\Exhibits\L\_Soils\Maps\Attachment\_L\_1\_Mapbook.mxd



Land Status

Bureau of Land Management

Private



Boardman to Hemingway Transmission Line Project

## Attachment I-1 Soil Mapping Units

Double Mountain Alternative Malheur County

## ATTACHMENT I-2 TABLE OF SOIL MAPPING UNITS

#### Table I-2-1. Soil Properties by Soil Map Unit

			Extent (%								Depth to
_			of survey	Acres in	Wind		<b>.</b>		Stony/	_	Bedrock
County	Soil ID	Soil Name	area)	Boundary	Erodibility	K Factor	Slope %	T Factor	Rocky	Droughty	(inches)
	Proposed Total Length - Morrow County										
	42	Quincy	12.96%	406.21	2	0.32	3	5	No	Yes	74
	43	Warden	8.06%	252.53	3	0.55	4	5	No	Yes	58
	44	Ritzville	20.52%	643.14	5	0.49	19	5	No	No	38
	45	Morrow	38.78%	1215.14	6	0.37	4	2	No	No	25
	46	Hermiston	4.15%	130.10	5	0.37	2	5	No	No	NA
	47	Lickskillet	14.43%	452.27	8	0.32	23	1	Yes	Yes	25
	81	Warden	0.03%	1.07	3	0.55	4	5	No	Yes	58
	83	Warden	0.88%	27.46	3	0.55	4	5	No	Yes	58
	86	Warden	0.18%	5.63	3	0.55	4	5	No	Yes	58
		Total Acres	100.00%	3133.55							
Morrow	West of Bombing Range Road Alternative 1 - Morrow County										
	78	Warden	59.72%	58.97	3	0.55	4	5	No	Yes	58
	80	Warden	1.09%	1.07	3	0.55	4	5	No	Yes	58
	84	Warden	5.71%	5.63	3	0.55	4	5	No	Yes	58
	8	Warden	33.49%	33.07	3	0.55	4	5	No	Yes	58
	Total Acres 100.00% 98.75										
	West of Bombing Range Road Alternative 2 - Morrow County										
	82	Warden	29.83%	27.46	3	0.55	4	5	No	Yes	58
	9	Warden	0.00%	0.00	3	0.55	4	5	No	Yes	58
	79	Warden	64.05%	58.97	3	0.55	4	5	No	Yes	58
	85	Warden	6.12%	5.63	3	0.55	4	5	No	Yes	58
		Total Acres	100.00%	92.06							
	Proposed Total Length - Umatilla County										
Umatilla	28	Gurdane	32.15%	1077.79	6	0.43	16	2	No	No	15
	29	Quincy	1.12%	37.68	2	0.32	3	5	No	Yes	74
	30	Hall Ranch	23.19%	777.46	7	0.37	24	3	Yes	Yes	41
	31	Morrow	29.66%	994.45	6	0.37	4	2	No	No	25
	32	Tolo	10.91%	365.60	5	0.43	53	5	No	No	38
	33	Hermiston	2.62%	87.86	5	0.37	2	5	No	No	NA
	34	Pilot Rock	0.34%	11.45	5	0.43	4	2	No	No	NA
		Total Acres	100.00%	3352.29							

County	Soil ID	Soil Name	Extent (% of survey area)	Acres in Boundary	Wind Erodibility	K Factor	Slope %	T Factor	Stony/ Rocky	Droughty	Depth to Bedrock (inches)	
	35	Total Length - Union Cour Hall Ranch	1 <b>ty</b> 36.10%	1085.63	7	0.37	24	3	Yes	Yes	41	
	36	Gwinly	28.32%	851.60	8	0.37	24	1	Yes	Yes	38	
	30	La Grande	4.07%	122.39	6 6	0.37	4 1	5	No	No	NA	
	37	Ruckles	22.50%	676.49	8	0.28	7	5	Yes	Yes	41	
	38	Coughanour	22.30%	85.09	6 6	0.33	5	3	No	No	A I	
	<u> </u>	Wingville	0.84%	25.40	6	0.37	5 1	5	No	No	NA	
	40	Coughanour	1.28%	38.54	6	0.28	5	3	No	No	NA	
	71	Hot Lake	2.61%	78.51	6 4L	0.37	5 1	5	No	No	33	
	73	Gwinly	1.01%	30.35	4L 8	0.32	24	1	Yes	Yes	38	
	73	La Grande	0.36%	10.72	6 0	0.37	24	5	No	No	NA	
Union	75	Ruckles	0.36%	2.50	8	0.28	7	5	Yes	Yes	41	
Union	//				õ	0.33	1	I	res	res	41	
	Morganla	Total Acres 100.00% 3007.22 n Lake Alternative - Union County										
	4	Hall Ranch	30.74%	459.97	7	0.37	24	3	Yes	Yes	41	
	5	Gwinly	39.23%	587.05	8	0.37	24	1	Yes	Yes	38	
	6	La Grande	10.69%	159.96	6	0.28	1	5	No	No	NA	
	7	Klicker	11.19%	167.44	6	0.32	24	2	Yes	Yes	43	
	70	Hot Lake	5.25%	78.51	4L	0.32	1	5	No	No	33	
	70	Gwinly	2.03%	30.35	8	0.37	24	1	Yes	Yes	38	
	74	La Grande	0.72%	10.72	6	0.28	1	5	No	No	NA	
	74	Ruckles	0.12%	2.50	8	0.20	7	1	Yes	Yes	41	
	70	Total Acres	100.00%	1496.50	0	0.00	1	•	100	105	71	
	Proposed T	fotal Length - Baker Cour										
	10	Ruckles	9.93%	541.27	8	0.33	7	1	Yes	Yes	41	
	11	Wingville	4.33%	235.80	6	0.28	1	5	No	No	NA	
	12	Ateron	3.13%	170.72	8	0.43	7	1	Yes	Yes	43	
	13	Ateron	18.36%	1000.34	8	0.43	7	1	Yes	Yes	43	
	14	Ruckles	0.94%	51.23	8	0.33	7	1	Yes	Yes	41	
	15	Ateron	6.55%	356.82	8	0.43	7	1	Yes	Yes	43	
	16	Coughanour	2.69%	146.36	6	0.37	5	3	No	No	NA	
	17	Coughanour	3.16%	172.34	6	0.37	5	3	No	No	NA	
<b>D</b> 1	18	Ateron	2.10%	114.28	8	0.43	7	1	Yes	Yes	43	
Baker	19	Hyall	3.22%	175.28	8	0.32	48	5	Yes	Yes	74	
	20	Ruckles	0.85%	46.27	8	0.33	7	1	Yes	Yes	41	
	21	Hyall	16.20%	882.54	8	0.32	48	5	Yes	Yes	74	

County	Soil ID	Soil Name	Extent (% of survey area)	Acres in Boundary	Wind Erodibility	K Factor	Slope %	T Factor	Stony/ Rocky	Droughty	Depth to Bedrock (inches)	
-	22	Durkee	4.15%	226.10	7	0.28	7	2	Yes	Yes	43	
	23	Ruckles	2.67%	145.37	8	0.33	7	1	Yes	Yes	41	
	24	Snaker	15.16%	825.75	8	0.32	40	1	Yes	Yes	41	
	25	Hyall	0.39%	21.22	8	0.32	48	5	Yes	Yes	74	
	26	Ruckles	1.96%	106.58	8	0.33	7	1	Yes	Yes	41	
	27	Hyall	4.22%	230.16	8	0.32	48	5	Yes	Yes	74	
	Total Acres 100.00% 5448.41											
	Proposed	Total Length - Malheur Co	ounty									
	48	Ruckles	0.80%	47.24	8	0.33	7	1	Yes	Yes	41	
	49	Poall	14.19%	835.71	3	0.43	7	3	No	Yes	4	
	50	Powder	4.74%	278.90	4L	0.37	1	5	No	No	77	
	51	Chilcott	1.70%	100.00	5	0.49	4	2	No	No	NA	
	52	Chilcott	7.19%	423.33	5	0.49	4	2	No	No	NA	
	53	Poall	4.24%	249.39	3	0.43	7	3	No	Yes	4	
	54	Nyssaton	1.98%	116.53	4L	0.49	1	5	No	No	77	
	55	Ruckles	39.47%	2323.68	8	0.33	7	1	Yes	Yes	41	
	56	Chilcott	1.26%	74.21	5	0.49	4	2	No	No	NA	
	57	Baldock	0.84%	49.63	4L	0.32	1	5	No	No	77	
	58	Powder	0.57%	33.60	4L	0.37	1	5	No	No	77	
	59	Nyssaton	7.57%	445.95	4L	0.49	1	5	No	No	77	
	60	Willhill	4.17%	245.27	6	0.31	14	2	Yes	Yes	30	
Malheur	61	Hyall	8.47%	498.80	8	0.32	48	5	Yes	Yes	74	
	62	Powder	0.02%	0.99	4L	0.37	1	5	No	No	77	
	63	Shoofly	1.55%	90.98	6	0.33	2	1	Yes	No	35	
	65	Powder	0.27%	15.80	4L	0.37	1	5	No	No	77	
	67	Poall	0.05%	2.85	3	0.43	7	3	No	Yes	4	
	69	Ruckles	0.93%	54.71	8	0.33	7	1	Yes	Yes	41	
		Total Acres	100.00%	5887.56								
	Double Mo	ountain Alternative										
	68	Ruckles	8.02%	54.71	8	0.33	7	1	Yes	Yes	41	
	66	Poall	0.42%	2.85	3	0.43	7	3	No	Yes	4	
	64	Powder	2.32%	15.80	4L	0.37	1	5	No	No	77	
	1	Powder	26.98%	183.97	4L	0.37	1	5	No	No	77	
	2	Poall	0.00%	0.01	3	0.43	7	3	No	Yes	4	
	3	Ruckles	62.26%	424.59	8	0.33	7	1	Yes	Yes	41	
		Total Acres	100.00%	681.94								

# ATTACHMENT I-3 1200-C PERMIT APPLICATION AND DRAFT EROSION AND SEDIMENT CONTROL PLAN



May 3, 2012

Ms. Jackie Ray Oregon Department of Environmental Quality 700 SE Emigrant, Suite 330 Pendleton, OR 97801

Dear Ms. Ray:

Idaho Power Company (IPC) proposes to construct an overhead, high-voltage transmission line, known as the Boardman to Hemingway Transmission Line Project (Project), from near Boardman, Oregon through Morrow, Umatilla, Union, Baker and Malheur counties and into southwest Idaho. We are currently in the permitting phase of the Project that is occurring on two parallel paths. Idaho Power is pursuing a site certificate from the Oregon Energy Facility Siting Council (EFSC) as administered by the Oregon Department of Energy (Department). A federal Environmental Impact Statement (EIS) is also under development. The US Department of Interior, Bureau of Land Management (BLM) is the lead federal agency for the EIS process.

The requirements of the EFSC certificate are found in Oregon Administrative Rules OAR 345, division 021. As part of the required soils analysis (OAR 345-021-0010(i), Exhibit I) the EFSC relies, in part, on meeting soil protection standards by a determination that the Project can be expected to receive a National Pollutant Discharge Elimination System (NPDES) 1200-C permit for stormwater discharge. OAR 345-021-0000(7) allows the applicant to submit the application for the site certificate prior to applying for the federally delegated permit, but requires a copy of the federally delegated permit be submitted to the department to support their completeness finding. An initial corridor alignment has been studied and forms the basis for the preliminary Application for Site Certificate, 1200-C permit, and other ancillary permits, however, the final alignment may be modified as the EIS and EFSC processes proceed. The final 1200-C permit cannot be completed until the two decision bodies concur on the final alignment.

The purpose of this letter is to transmit the preliminary application for a 1200-C stormwater permit for the construction of the Project. IPC is submitting this preliminary application including a preliminary Erosion and Sediment Control Plan (ESCP) to facilitate ODOE and ODEQ review of the preliminary Application for Site certification which is scheduled for submittal to ODOE later this year. In absence of a complete ESCP, based on the final alignment, IPC has included an example of the plan format, content, and details that would comprise the plan when submitted.

The basis for this approach was established at a January 12, 2012 project meeting attended by Ms. Krista Ratliff, of DEQ's Bend, Oregon office. In that meeting Pike Energy, LLC, IPC's engineer, had completed preliminary erosion and sediment control

plan (ESCP) drawings that comply with many of the requirements of the 1200-C permit. The result of that meeting was that IPC would present a preliminary 1200-C permit application, including the preliminary ESCP as a means of furthering the EFSC process. During the meeting, it was stated that the EFSC process can proceed without a final 1200-C permit if DEQ prepares a letter to EFSC that both acknowledges the initiation of the permit application process and states the estimated date when DEQ will complete its review and issue a permit decision. IPC understands that the project cannot proceed until the final 1200-C permit is obtained.

Enclosed are two copies of the preliminary 1200-C permit, including the preliminary ESCP, and the permit fee. We would appreciate your review and comments, with the understanding that later tasks may include DEQ production of the letter to EFSC, after this preliminary permit has been reviewed approved by your office.

We appreciate your consideration in this matter.

Sincerely,

odel alemant

Todd Adams Project Manager

Cc: Z Funkhouser, IPC M Bracke, IPC D Dockter, IPC

File #:       NPDES GENERAL PERMIT #1200-C       Date Received:         Application #:       For stormwater discharges to surface waters from construction activities disturbing one acre or more that do not meet automatic coverage requirements.       Date Received:
LLID/RM: construction activities disturbing one acre or more that do not meet automatic coverage requirements.
that do not meet automatic coverage requirements
that do not meet automatic coverage requirements.
River Mile: Check #:
Legal Name Confirmed:  Deposit #:
Notes: Receipt #:
DEQ Notes:
State of Oregon Department of Environmental Quality
Oregon Department of Environmental Quality

A project *may* be eligible for "automatic coverage" under NPDES general permit 1200-CN if stormwater *does not* discharge to a water body with a TMDL or 303(d) listing for sediment or turbidity *and* it meets one of the following criteria (see 1200-CN at <a href="http://www.deg.state.or.us/wq/wqpermit/docs/general/npdes1200cn/1200CNPermit.pdf">http://www.deg.state.or.us/wq/wqpermit/docs/general/npdes1200cn/1200CNPermit.pdf</a>):

1) Disturbs less than one acre and is located in Gresham, Troutdale, or Wood Village.

2) Disturbs less than five acres and is located in Albany, Corvallis, Eugene, Milwaukie, Multnomah Co. (unincorporated areas), Springfield, West Linn, or Wilsonville.

3) Disturbs less than five acres and is within the jurisdictions of Clackamas Co. Water Environment Services [Gladstone, areas within Clackamas Co. Service Dist. #1 (excluding Happy Valley), and areas within the Surface Water Management Agency of Clackamas Co. (including Rivergrove)], Clean Water Services (Banks, Beaverton, Cornelius, Durham, Forest Grove, Hillsboro, King City, North Plains, Sherwood, Tigard, Tualatin, and Washington Co. within Urban Growth Boundary), or Rogue Valley Sewer Services (Central Point, Phoenix, Talent, and portions of Jackson Co. in NPDES MS4 permit area).

#### Please answer all questions.

			A. PROJECT		FORMATION				
1.	Idaho Power	r Company		2.	Zach Funkhouser				
	Applicant (entity	/ legally responsible	for permit)		Invoice Contact Na	ame (if different from	n applicant)		
	Zach Funkhouser				(same as contact address)				
	Contact Nam 1221 West I	e (if different from ap daho Stree				Address			
		Address			City	State	Zip		
	Boise	ID	83702						
	City	State	Zip		Telephone	E-Mail	Address		
	(208) 388-5375	zfunkhouser@	idaho power.com						
	Telephone	E-Ma	il Address						
3.	Pike Energy	Solutions,	LLC	4.	To Be Determined				
A	Architect/Engineering Fir	m (Erosion & Sedim	ent Control Plan)		Applicant's Designated E	rosion and Sedimen	t Control Inspector		
	ŀ	Project Manager			C	ompany Name			
	(503) 937-2000	astoro@	pike.com						
	Telephone	E-Ma	il Address		Telephone	E-Mail	Address		
5.				6.	Nature of Construction A	ctivity			
-	N	ame of Project			Single Family (SIC C	•			
	Boardman to He	mingway Tran	smission Line		Multi-Family Resider	-	!)		
	Addre	ess or Cross Street			Commercial (SIC Co	de 1542)			
					Industrial (SIC Code	1541)			
	City	State	Zip		Highway (SIC Code	1611) <b>T</b> ana ang isa i			
	<i>c</i> ,	• • • • •	—·P		Utilities (SIC Code 1		on Line		
	County				Other (include SIC C	ode):			

A. PROJECT INFORMATION (continued)							
7. Approximate location of center of site: Latitude: 45.012 Longitude: -117.838 **For assistance: DEQ Location Tool at <u>http://deggisweb.deg.state.or.us/llid/llid.html</u> **	<ul> <li>8. Project Size:</li> <li>Total Site Acreage (acres): To Be Determined</li> <li>Total Disturbed Area (acres): 5,228.9</li> </ul>						
<ul> <li>9. Stormwater runoff during construction will flow to:</li> <li>Infiltration device(s)</li> <li>Creek/Stream (provide name):</li> <li>Ditch (provide name of receiving stream for ditch):</li> <li>Municipal storm sewer or drainage system (provide name of received name)</li> <li>Other: See Attached Table A-9</li> </ul>	eceiving stream for system):						
10.Stormwater runoff during construction discharges directly to or the body with a Total Maximum Daily Load (TMDL) or 303(d) listing for							
	//deq12.deq.state.or.us/tmdl/default.aspx or leq.state.or.us/tmdl/default.aspx**						
B. LAND USE COMPA	TIBILITY STATEMENT						
Submit a DEQ Land Use Compatibility Statement (LUCS) form that has been completed by the local land use authority with this application. Attach the <i>original</i> LUCS and, if applicable, written findings by the local authority. DEQ will not process the application unless the local land use authority indicates on the LUCS form that the project is compatible with the local acknowledged comprehensive plan and land use regulations. **A copy of this form may be found at http://www.deq.state.or.us/pubs/permithandbook/generallucs.pdf**							
C. SIGNATURE OF LEGALLY A	UTHORIZED REPRESENTATIVE						
The legally authorized representative <i>must</i> sign the application.							
I hereby certify that the information contained in this application is truagree to pay all permit fees required by Oregon Administrative Rules annually by DEQ to maintain the permit.	e and correct to the best of my knowledge and belief. In addition, I 340-045. This includes a compliance determination fee invoiced						
Vern Porter	VP, Delivery, Engineering and Operations						
Name of Legally Authorized Representative (Type or Print)	Title						
Signature of Legally Authorized Representative	Date						
APPLICATION AN	D FEE SUBMITTAL						
To authorize permit registration, the following must be completed							
<ul> <li>Agent (see list of offices in application instructions, pp. 3-4):</li> <li>DEQ application form signed by the Legally Authorized Represer</li> <li>DEQ LUCS by local land use authority indicating the activity is conserved use regulations. Include the Findings if so stated on the LUCS.</li> <li>Stormwater Erosion and Sediment Control Plan Narrative, if applies</li> <li>Stormwater Erosion and Sediment Control Plan Drawings; full-size</li> <li>The fee for a new application is \$1,586 payable to Oregon DEQ will also invoice you for an annual fee of \$804 if your project need.</li> </ul>	ntative and meeting the signature requirements below. ompatible with local acknowledged comprehensive plan and land licable. zed hard copy and electronic PDF files. and you must submit it with this application. Please note that DEQ ds permit coverage for more than a year. These fees are subject to ables.pdf for current fees. If you are sending your application to a						

# NPDES General Permit 1200-C for Construction Activities Application Instructions

## A. PROJECT INFORMATION

- 1. Enter the legal name of the applicant. Permit coverage will be issued to this entity. This is the person, business, public organization, or other entity responsible for ensuring that erosion and sediment controls are in place and in working order through the life of the project.
  - The name must be a legal, active name registered with the Oregon Department of Commerce, Corporation Division in Salem at 503-378-4752 or <a href="http://egov.sos.state.or.us/br/pkg">http://egov.sos.state.or.us/br/pkg</a> web name srch inq.login, unless otherwise exempted by their rules. If the name of the applicant is not registered with the Corporation Division and the applicant is a business entity, attach legal documents that verify the entity's existence with the application. The applicant may not use an assumed business name.
  - Permit coverage may be transferred from one party to another. For example, a developer may apply for a permit and then transfer the permit to a contractor. Transfer forms are available from DEQ or at <a href="http://www.deq.state.or.us/wq/stormwater/constappl.htm">http://www.deq.state.or.us/wq/stormwater/constappl.htm</a>.
- 2. Provide invoice contact information for billing of DEQ annual permit fee if different from the applicant in #1 above.
- 3. Provide contact information for the Architect or Consulting Engineer who designed the Erosion and Sediment Control Plan (ESCP).
- 4. Provide information on the Erosion and Sediment Control Inspector. This is not a DEQ or DEQ Agent inspector; this is an inspector employed by the applicant. If the inspector has not been selected yet, please provide the name of consultant who prepared the ESCP and their ESC certification. When the inspector is selected, submit to DEQ or to the DEQ Agent, the name, contact information, training and experience (see condition A.12.b.iii of the 1200-C).
- 5. Provide the common name of the project (for example, the name of the subdivision), the location of the site with respect to crossroads in the area, and, if available, a street address.
- 6. Check the box that best describes the nature of the construction activity. If "other" is selected, describe the use and include a Standard Industrial Classification Code (visit <a href="http://www.osha.gov/pls/imis/sicsearch.html">http://www.osha.gov/pls/imis/sicsearch.html</a> for codes).
- Enter latitude and longitude for the approximate center of the site (DEQ Location Tool at http://deqgisweb.deg.state.or.us/llid/llid.html or at http://deqapp1/website/lit/data.asp).
- 8. Provide information on the project size as indicated (based on the total project and not just a single phase).
- 9. Indicate where stormwater runoff during construction will flow. Use your best judgment to determine the name of the receiving water body.
- 10. Indicate whether stormwater runoff during construction will discharge directly to or through a storm sewer or drainage system that discharges to a Total Maximum Daily Load (TMDL) or 303(d) listed water body for turbidity or sedimentation. To make this determination, the following tools are available on DEQ's website:
  - Map and table: <u>http://www.deq.state.or.us/WQ/TMDLs/basinmap.htm</u>
  - Lookup tool: <u>http://deq12.deq.state.or.us/tmdl/default.aspx</u>

## B. LAND USE COMPATIBILITY STATEMENT

Complete as indicated.

## C. SIGNATURE OF LEGALLY AUTHORIZED REPRESENTATIVE

## DEFINITION OF LEGALLY AUTHORIZED REPRESENTATIVE:

Please also provide the information requested in brackets []

- **Corporation** president, secretary, treasurer, vice-president, or any person who performs principal business functions; or a manager of one or more facilities that is authorized in accordance to corporate procedure to sign such documents.
- Partnership General partner [list of general partners, their addresses, and telephone numbers].
- Sole Proprietorship Owner(s) [each owner must sign the application].
- City, County, State, Federal, or other Public Facility Principal executive officer or ranking elected official.
- Limited Liability Company Member [articles of organization].
- Trusts Acting trustee [list of trustees, their addresses, and telephone numbers].

#### (please see 40 CFR §122.22 for more detail, if needed)

# NPDES General Permit 1200-C for Construction Activities Application Instructions

## **APPLICATION AND FEE SUBMITTAL**

Submit this application, Narrative Parts I, II & III (if applicable), LUCS, Erosion and Sediment Control Plan(2 full-sized hard copies and 1 PDF copy), and the applicable fee to the appropriate DEQ regional office or DEQ Agent listed below. Contact the appropriate DEQ regional office or DEQ Agent for the best way to submit the electronic version of the ESCP.

- If you are in an area serviced by a DEQ Agent, check with the DEQ Agent for appropriate fees and make check payable to the DEQ Agent.
- If you are sending your application to DEQ, the fee for a new application is \$1,586 payable to the Oregon DEQ. Please note that DEQ will also invoice you for an annual fee of \$804 if your project needs permit coverage for more than a year. These fees are subject to change; visit <u>http://www.deq.state.or.us/wq/rules/div045/tables.pdf</u> for current fees.

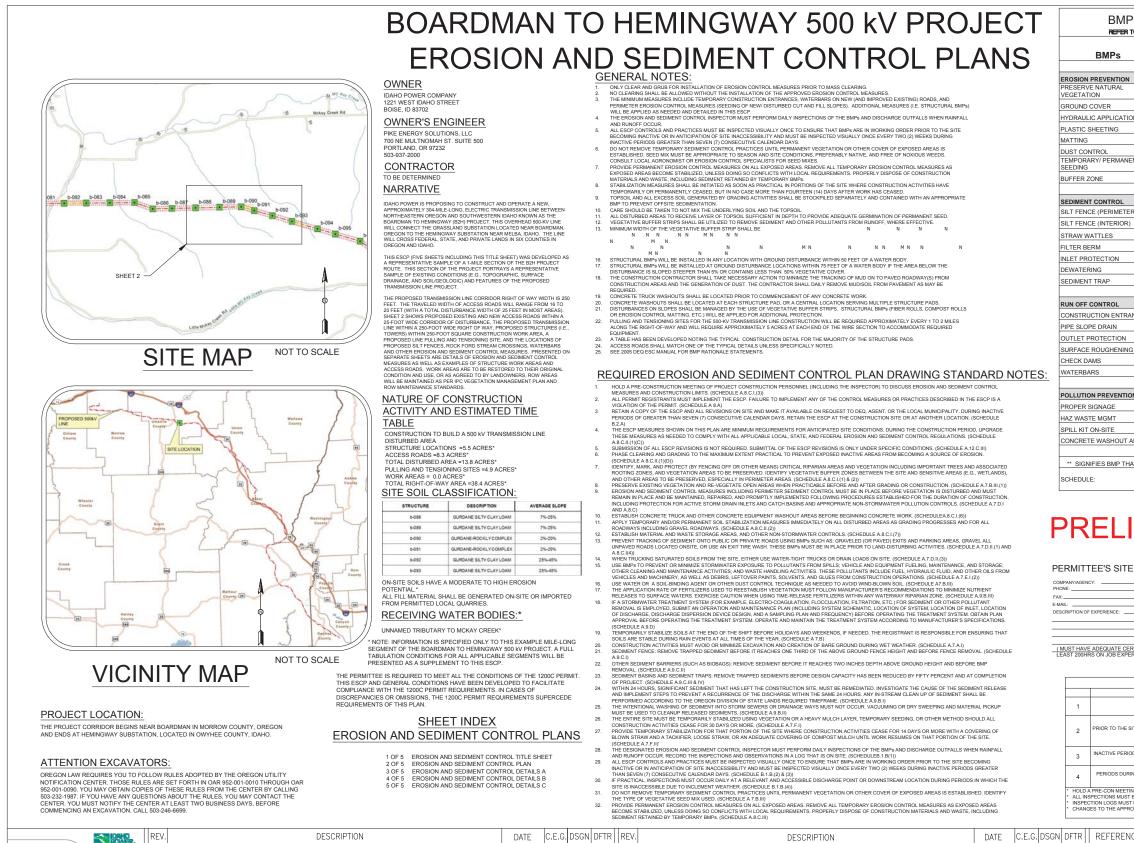
DEQ Northwest Region	<b>DEQ Western Region</b>	DEQ Eastern Region
2020 SW 4th Avenue, Suite 400	165 East 7th Avenue, Suite 100	700 SE Emigrant Avenue, Suite 330
Portland, OR 97201-4987	Eugene, OR 97401	Pendleton, OR 97801
503-229-5438 or 1-800-452-4011	541-687-7326 or 1-800-452-4011	541-278-4605 or 1-800-452-4011
<b>City of Eugene</b>	<b>City of Hermiston</b>	City of Troutdale
99 W. 10th Avenue	215 Gladys Avenue	342 SW 4th Street
Eugene, OR 97401	Hermiston, OR 97838	Troutdale, OR 97060
541-722-5519	541-667-5025	503-674-7270
Clean Water Services 2550 SW Hillsboro Highway Hillsboro, OR 97123 503-681-5101 Includes Banks, Beaverton, Cornelius, Durham, Forest Grove, Gaston, Hillsboro, King City, North Plains, Sherwood, Tigard, Tualatin, and portions of Washington Co.	Rogue Valley Sewer Services 138 West Vilas Road, PO Box 3130 Central Point, OR 97502 541-353-4594 Includes Central Point, Phoenix, Talent, White City and portions of Jackson Co.	Clack Co. Water Environmental Services 150 Beavercreek Road, Suite 430 Oregon City, OR 97045 503-742-4567 Unincorporated Clackamas County and areas within the Cities of Rivergrove and Gladstone

# Insert B-1

Idaho Power Company (IPC) is applying for a Site Certification from the Energy Facility Siting Council (EFSC). IPC has elected to follow "Path B" under ORS 504 (1)(b), which means that the site certificate binds state and local jurisdictions to the EFSC's action and requires them to issue permits, licenses, and certificates for construction and operations of the facility. The substantive criteria identified by each county from their county comprehensive plans and land use ordinances are taken into account as part of the site certification process.

	Corridor			Total	Interm	ittent	Pere	nnial	30	3d
Route/County	Length (miles)	Subbasin Name	Subbasin HUC	Disturbed Area (acres)	Disturbed Area (acres)	% Total Disturbed Area	Disturbed Area (acres)	% Total Disturbed Area	Disturbed Area (acres)	% Total Disturbed Area
Proposed Corric	lor									
Morrow	36.3	Middle Columbia-Lake Wallula	17070101	218.0	18.8	8.6				
		Umatilla	17070103	312.2	103.7	33.2	8.2	2.6	0.1	<0.1
Imatilla		Umatilla	17070103	869.0	76.3	8.8	22.0	2.5	1.1	0.1
Umatilla	49.5	Upper Grande Ronde	17060104	11.7						
		Powder	17050203	193.9	18.6	9.6	4.0	2.1	0.3	0.1
Union	39.8	Umatilla	17070103	4.5						
		Upper Grande Ronde	17060104	592.4	25.4	4.3	10.2	1.7		
Baker		Brownlee Reservoir	17050201	39.6	10.3	25.9	9.2	23.3		
	75.0	Burnt	17050202	648.1	68.7	10.6	66.1	10.2		7.1
		Powder	17050203	532.8	74.4	14.0	7.9	1.5		
		Brownlee Reservoir	17050201	135.4	9.1	6.7	1.2	0.9		
		Bully	17050118	148.8	16.4	11.0	2.9	2.0	1.3	0.9
Malheur	73.8	Lower Malheur	17050117	329.4	59.4	18.0	<0.1	<0.1	2.3	0.7
Maineur	73.0	Lower Owyhee	17050110	251.7	42.4	16.8	2.1	0.8	6.5	2.6
		Middle Snake- Succor	17050103	229.3	51.9	22.6	2.2	1.0		
		Willow	17050119	227.5	20.1	8.8	10.5	4.6	10.5	4.6
Owyhee	23.8	Middle Snake- Succor	17050103	540.0	104.0	19.3	8.1	1.5	6.0	1.1
Total	298.2			5,284.3	699.6	13.2	154.8	2.9	73.7	1.4
Double Mountai	n Alternate									
		Bully	17050118	0.7			<0.1	4.9		
Malheur	7.4	Lower Malheur	17050117	124.9	44.8	35.9				
		Lower Owyhee	17050110	14.7	6.0	41.1				
Total	7.4			140.3	50.9	36.3	<0.1	4.9		

# Table A-9. Stormwater Runoff to Streams



 REV.
 DESCRIPTION
 DATE
 C.E.G.
 DSGN
 DFTR
 REV.

 0
 B2H
 B2H
 EROSION AND SEDIMENT CONTROL
 PLANS
 DRAFT
 10-10-11
 DKR
 KTM
 CAH

 1
 REVISE
 11-22-11
 DKR
 KTM
 KTM
 I

 2
 REVISED FOR DRAFT
 1200-C
 APPLICATION
 3-30-12
 KHK

				OF AVAILABLE BM	
BMPs	CLEARING & GRADING	UTILITY INSTALLATION	FINAL STABILIZATION	"WET WEATHER (OCT. 1 - MAY 31st)"	POTENTIAL DISCHARGE TO TMDL and 303(d)
DREVENTION					
PREVENTION E NATURAL					
ON	** X	x	х	х	х
COVER		x	x	х	x
C APPLICATIONS			x	х	x
HEETING		x		х	х
			х	х	х
TROL	** X	x	x		x
RY/ PERMANENT		x	x	x	x
ONE	** X	x	x	x	x
	^	<u> </u>	~	~	~
CONTROL					
E (PERIMETER)	** X		x	х	x
E (INTERIOR)			X	x	x
ATTLES	x			x	x
RM	X	x		x	x
TECTION	x	x		x	x
ING	x	x		x	x
TRAP	x	x		x	x
	~	~		~	, A
CONTROL					
CTION ENTRANCE	** X	x	x	х	x
E DRAIN	x	x	х	x	x
ROTECTION	x	x	x	х	x
ROUGHENING	x	x	x	х	x
MS	x	x	х	х	x
RS	** X	x	x	х	x
N PREVENTION					
IGNAGE	** X	x	x	х	x
E MGMT	** X	x	x	х	x
DN-SITE	** X	x	x	х	x
E WASHOUT AREA		x	x	x	x
FIES BMP THAT WILL	BE INSTALLED	PRIOR TO ANY	GROUND DISTUR	BING ACTIVITY.	
	YEARS	YEARS	YEARS	YEARS	YEARS
E:	1-2	1-3	2-3	1-3	1-3

# PRELIMINARY

PERMITTEE'S SITE INSPECTOR:

EXPERIENCE: \_\_\_\_\_

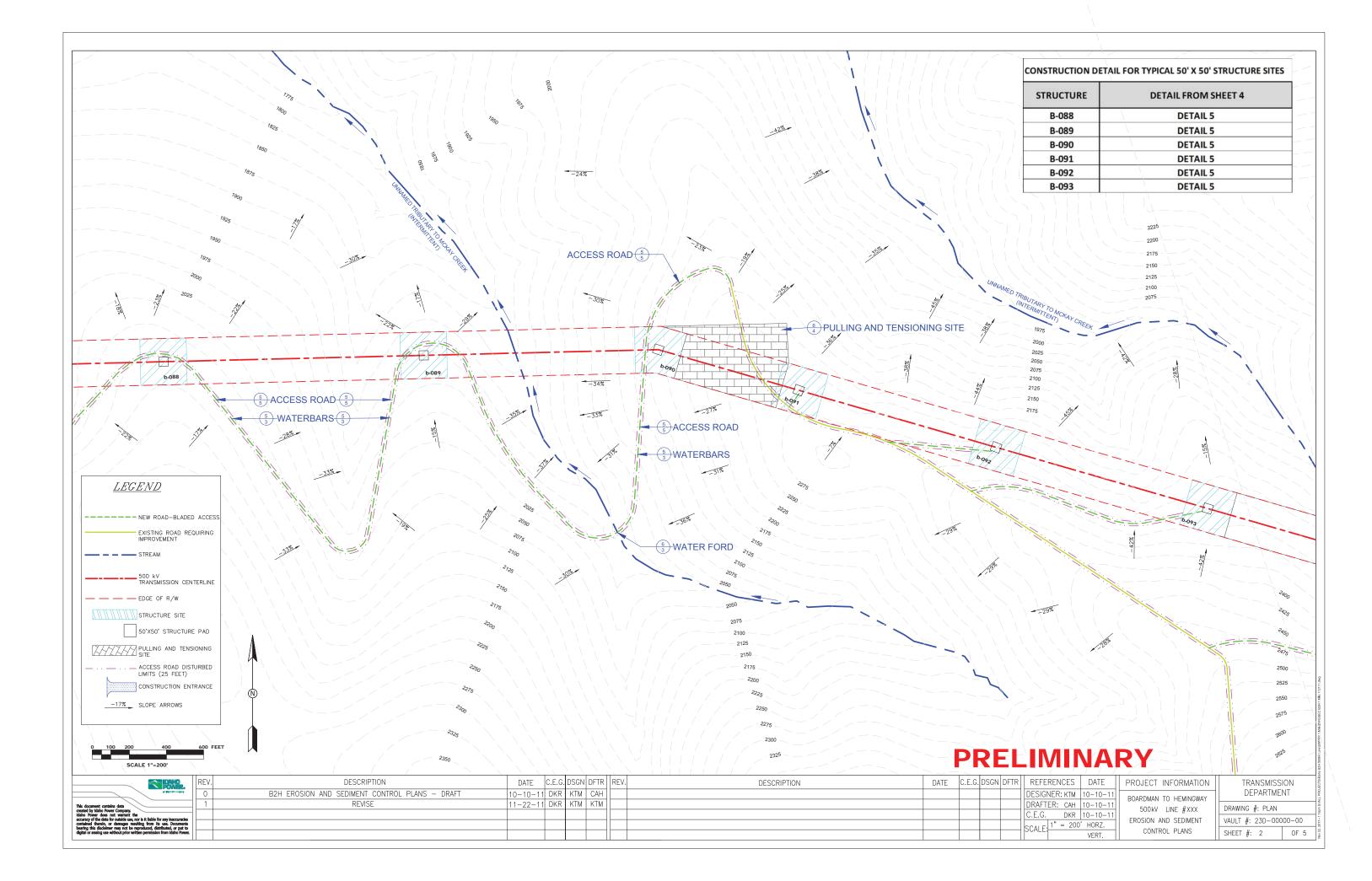
(MUST HAVE ADEQUATE CERTIFICATION OR TRAINING IN EROSION CONTROL OR AT LEAST 200HRS ON JOB EXPERIENCE SPECIFIC TO EROSION CONTROL )


INSPECTION FREQUENCY:										
SITE O			M FREQUENCY	_						
	VE PERIOD	DAILY WHEN STORMWAT FROM SNOWMELT, IS OCC								
	NG INACTIVE OR IN ANTICIPATION IACCESSIBILITY.	ONCE TO ENSURE THAT EROSION AND SEDIMENT CONTROL MEASURES ARE IN WORKING ORDER. ANY NECESSARY MAINTENANCE AND REPAIR MUST BE MADE PRIOR TO LEAVING THE SITE.								
INACTIVE PERIODS GREATER THAN SEVEN (7) CONSECUTIVE ONCE EVERY TWO (2) WEEKS AND AFTER STORMS CALENDAR DAYS.										
PERIODS DURING WHICH THE SITE IS ACCESSIBLE DUE TO INCLEMENT WEATHER. INCLEMENT WEATHER.										
PRE-CON MEETING OF PROJECT CONSTRUCTION PERSONNEL THAT INCLUDES THE EC INSPECTOR. SPECTIONS MUST BE MADE IN ACCORDANCE WITH DEG 1200 C PERMIT REQUIREMENTS. TOIN LOGS MUST BE KPTI IN ACCORDANCE WITH DEG 1200 C PERMIT REQUIREMENTS. SES TO THE APPROVED ESC PLAN MUST BE SUBMITTED TO DEQ IN THE FORM OF AN ACTION PLAN.										
REFERENCES I	DATE PROJECT	INFORMATION	TRANSMISS	ION						
DESIGNER: KTM 10		TO HEMINGWAY	DEPARTMENT							
DRAFTER: CAH 10-10-11 500		LINE #XXX	DRAWING #: TITLE S	SHEET						
	D-10-11 EROSION A	AND SEDIMENT	VAULT #: 23D-000	00-00						
SCALE:	HORZ. CONTR	ROL PLANS	SHEET #: 1	0F 5						

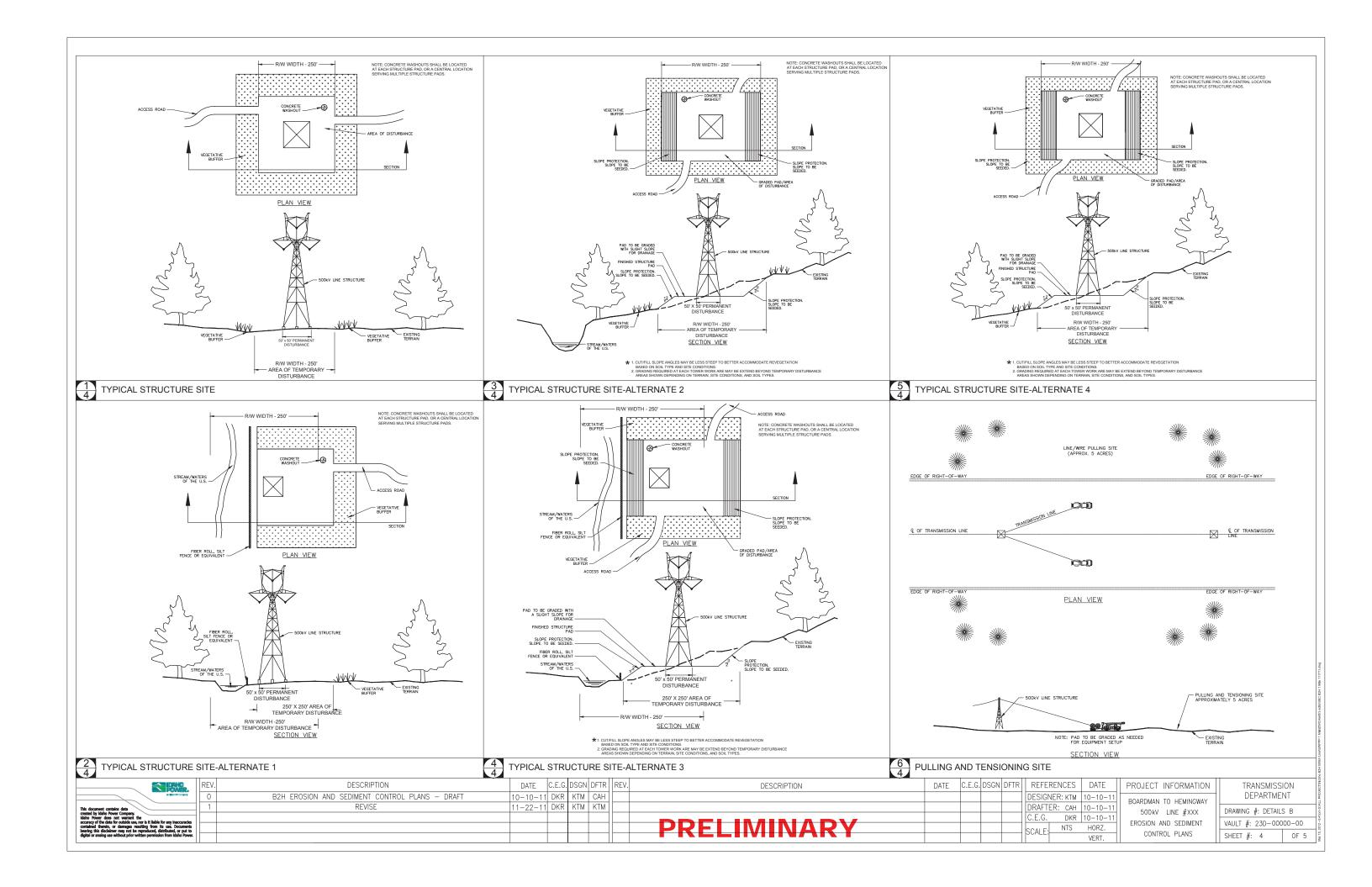
INITIAL

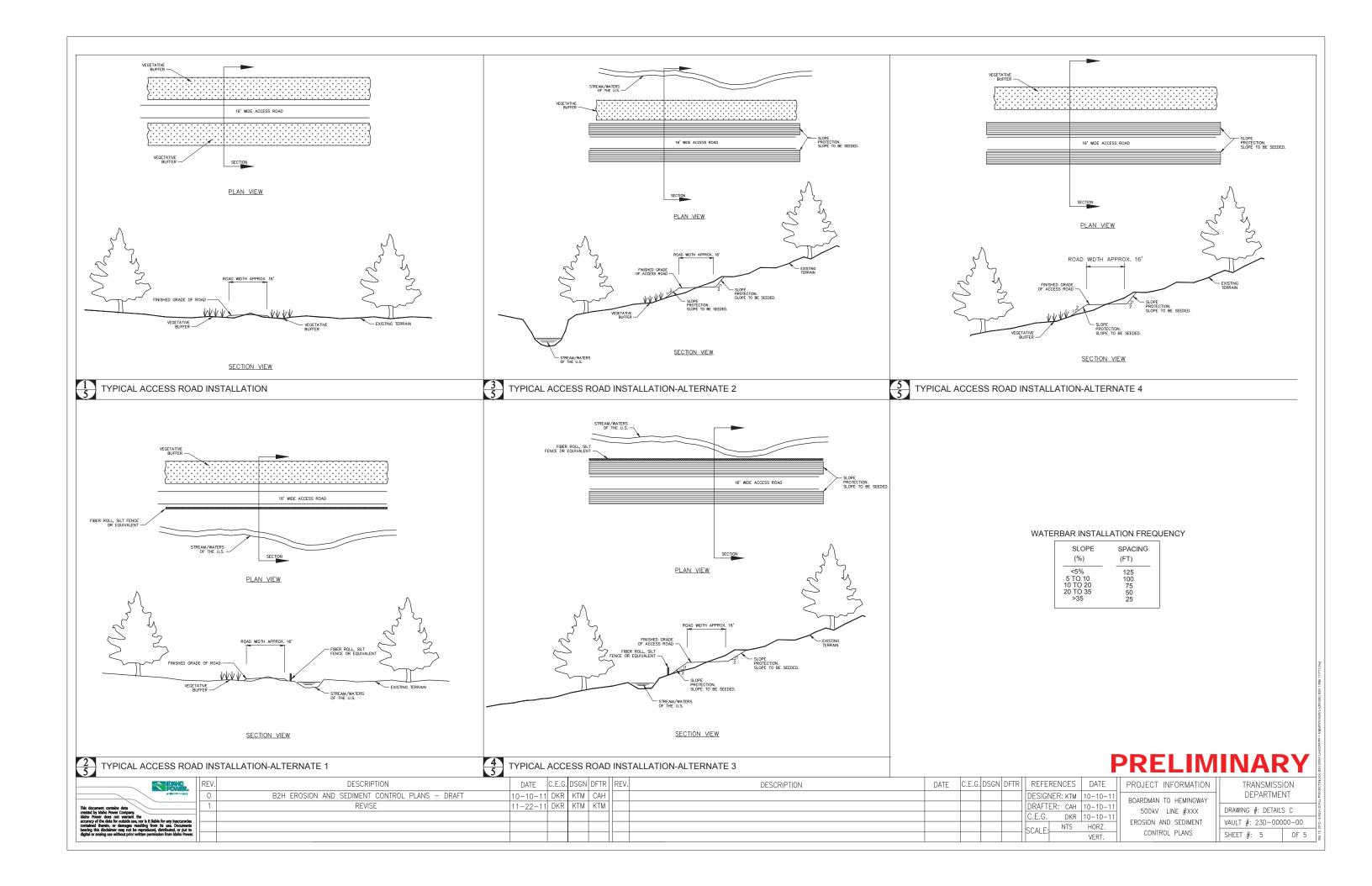
HAND WRITTEN INITIALS OF

ROSION CONTROL PLAN DESIGNER









# ATTACHMENT I-4 ODEQ 1200-C PERMIT ACKNOWLEDGEMENT



# Department of Environmental Quality

Eastern Region Bend Office 475 NE Bellevue Drive, Suite 110 Bend, OR 97701 (541) 388-6146 FAX (541) 388-8283 TTY 711

December 27<sup>th</sup>, 2012

Sue Oliver Energy Facility Analyst Oregon Department of Energy 395 E. Highland Ave. Hermiston, OR 97838

Re:

Confirmation of Permit Application for Boardman to Hemingway Transmission Line Project 1200-C Construction Stormwater Permit Substation near Boardman to Hemingway substation near Melba, ID

Dear Ms. Oliver:

On November 30<sup>th</sup> 2012, the Department of Environmental Quality received a National Pollutant Discharge Elimination System (NPDES) 1200-C permit application for stormwater discharge from the construction of Boardman to Hemingway Transmission Line Project (B2H). The application was submitted to Jackie Ray, Eastern Region Water Quality Permit Coordinator, in DEQ's Pendleton office. Payment for the permit application was received and processed by Ms. Ray on December 10<sup>th</sup>, 2012.

Now that payment has been received, the permit application is complete with the exception of a site certification from the Oregon Department of Energy (ODOE) and final review of revisions to the Erosion and Sediment Control Plan (ESCP). The permit application will be approved once the final alignment is determined; a final ESCP meets the permit requirements and pending the determination by the Energy Facility Siting Council that the B2H Project meets Oregon's land use standards.

I have given the ESCP a preliminary review. While the preliminary ESCP is incomplete pending some additional information, I expect that DEQ will be able to issue the NPDES 1200-C construction stormwater permit for the B2H Project within two to three weeks of receiving the site certificate from ODOE and receiving the final version of the ESCP.

Should you have any questions about the content of this letter, please contact me at 541-633-2033 or <u>ratliff.krista@deq.state.or.us</u>.

Sincerely,

Krista Ratliff Natural Resource Specialist, Stormwater DEQ - Eastern Region 475 NE Bellevue Dr Suite 110 Bend, OR 97701