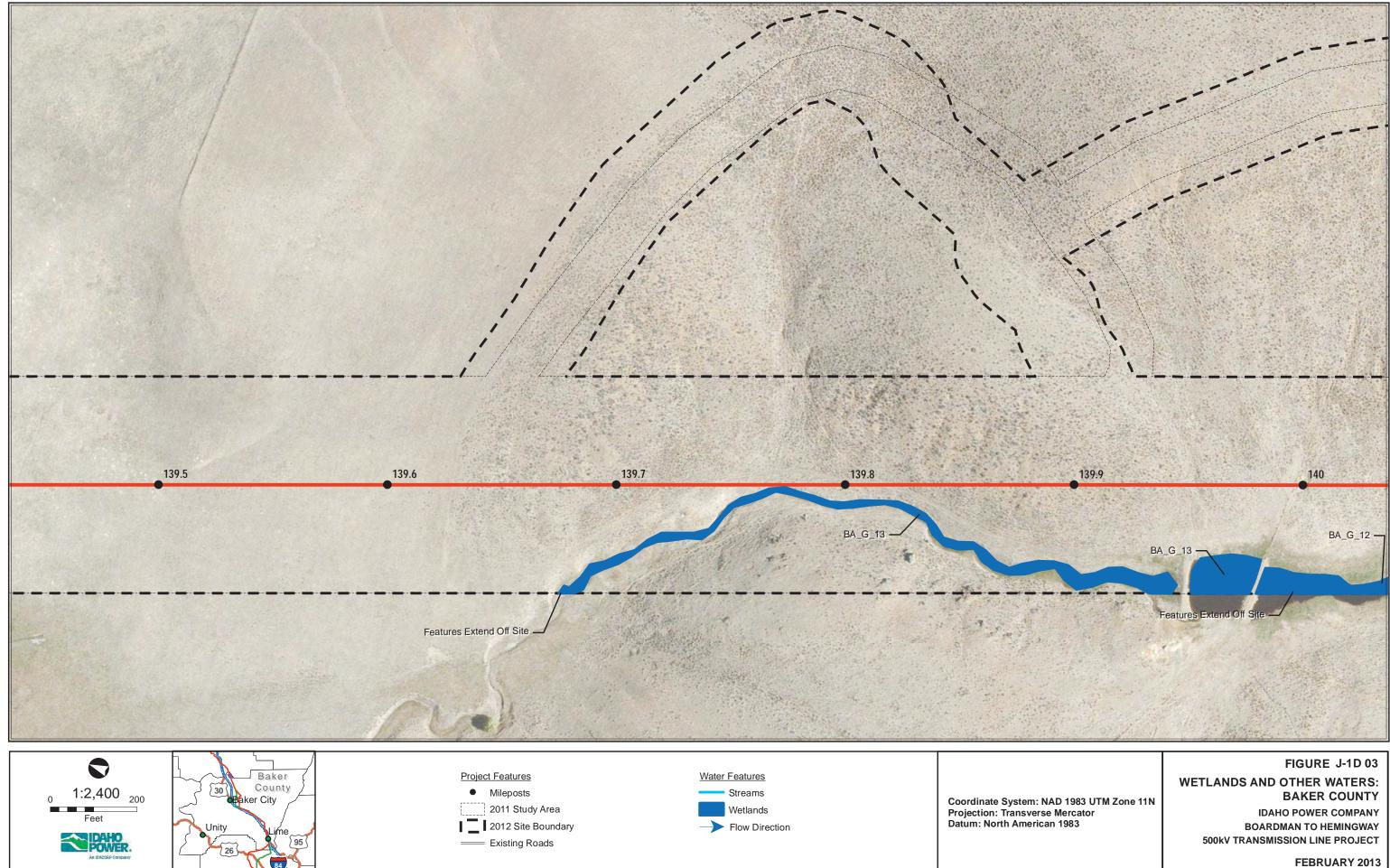
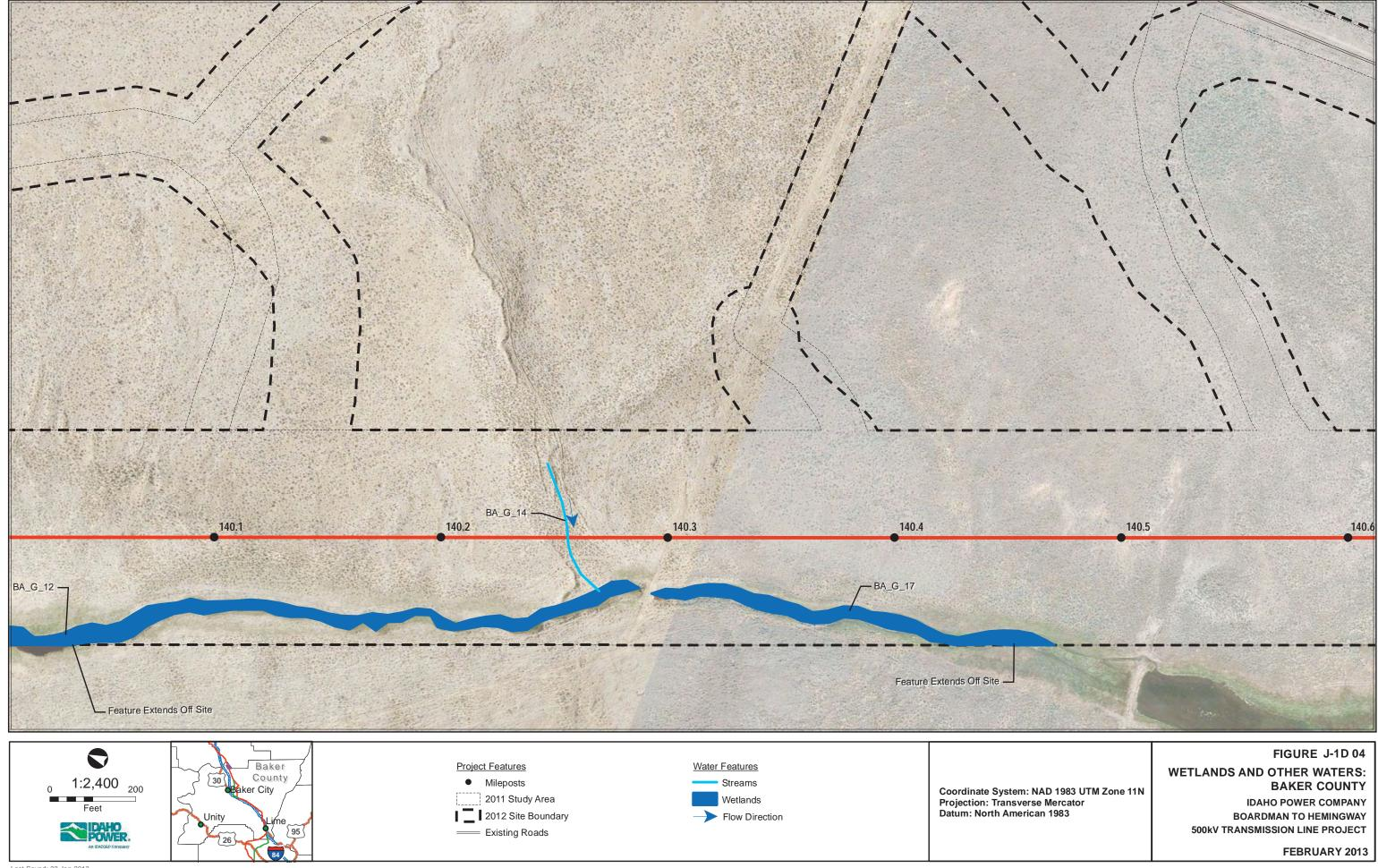


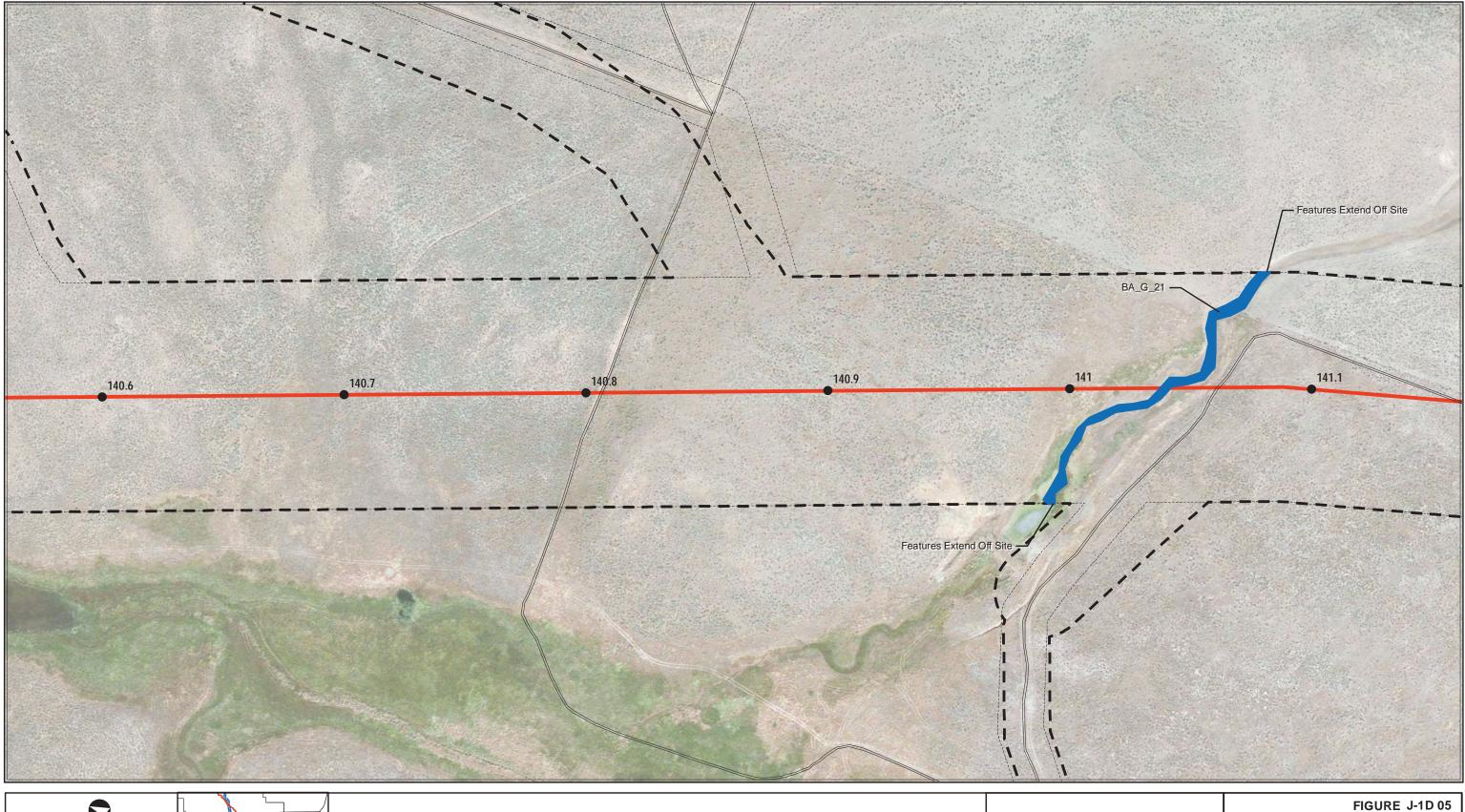


Last Saved: 23 Jan 2013 File: Z:\UtilServ\Boardman\_Hemingway\Reports\006\_Wetland\_Resources\2012\_Field\_Report\_Wetland\_Data\Report Data\Exhibit\_J\_2012\ExhibitJ\_EFSC\FigJ-1-5a\_Baker\_Detail.mxd

WETLANDS AND OTHER WATERS: **BAKER COUNTY** IDAHO POWER COMPANY **BOARDMAN TO HEMINGWAY** 500kV TRANSMISSION LINE PROJECT







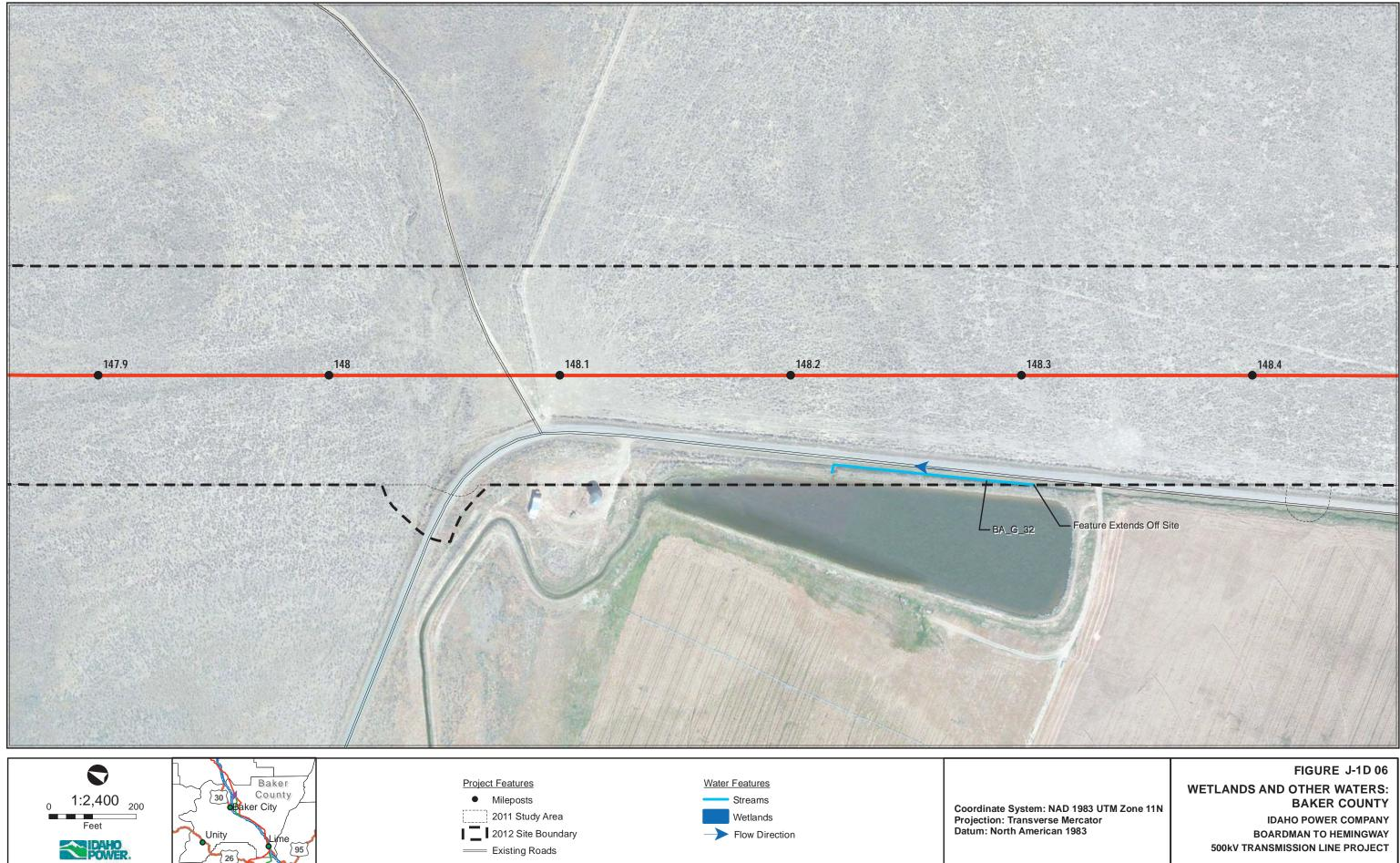


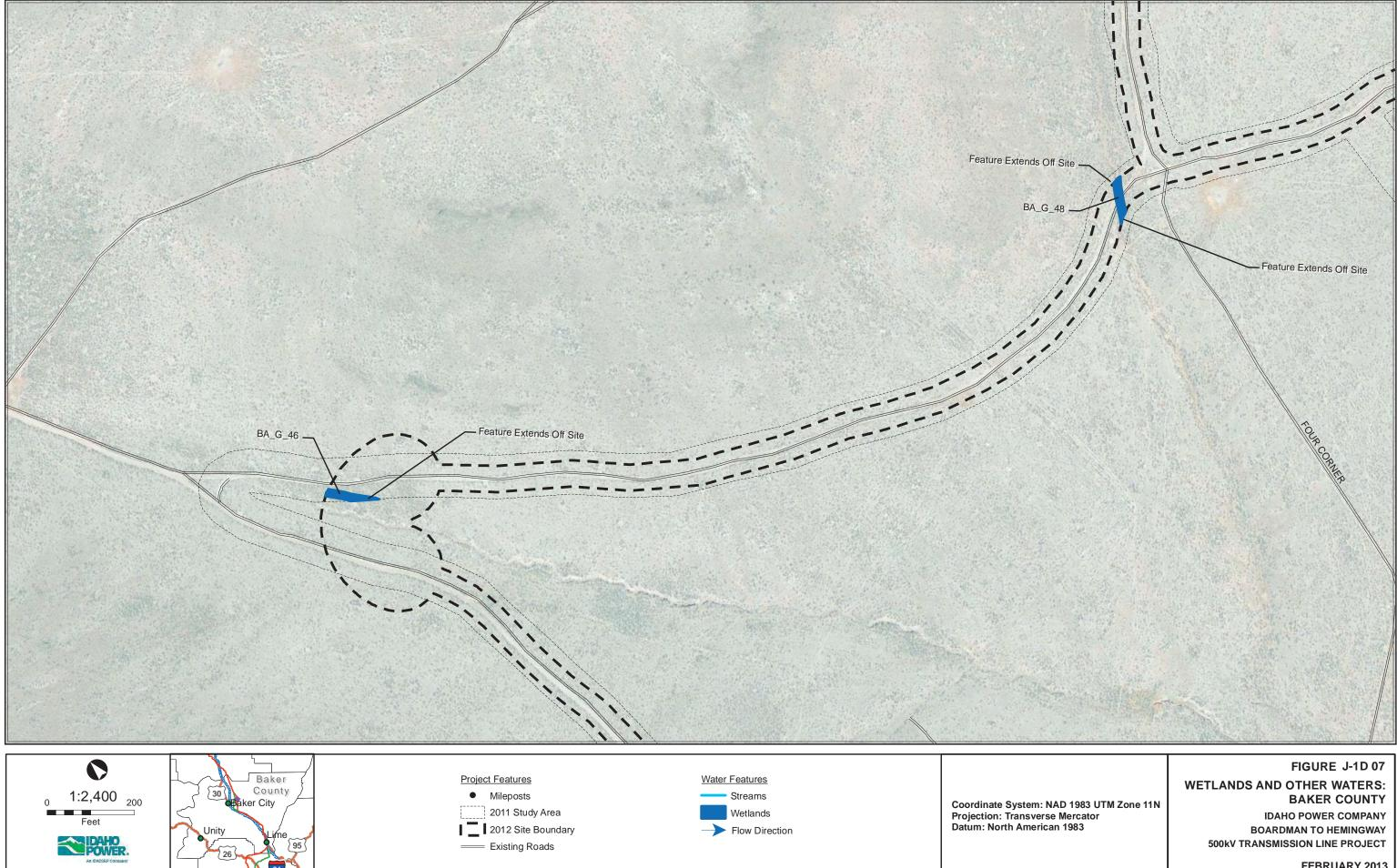


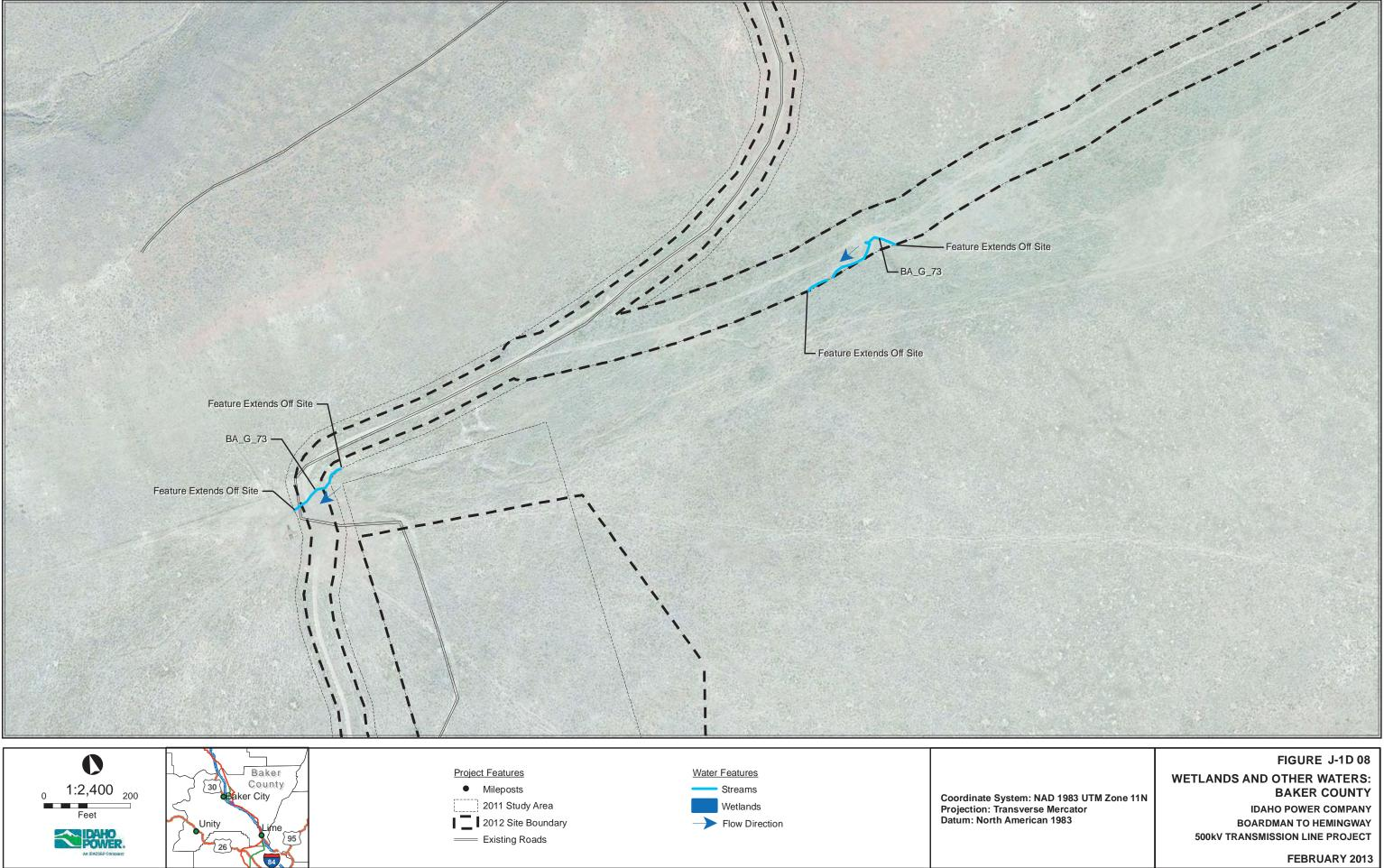


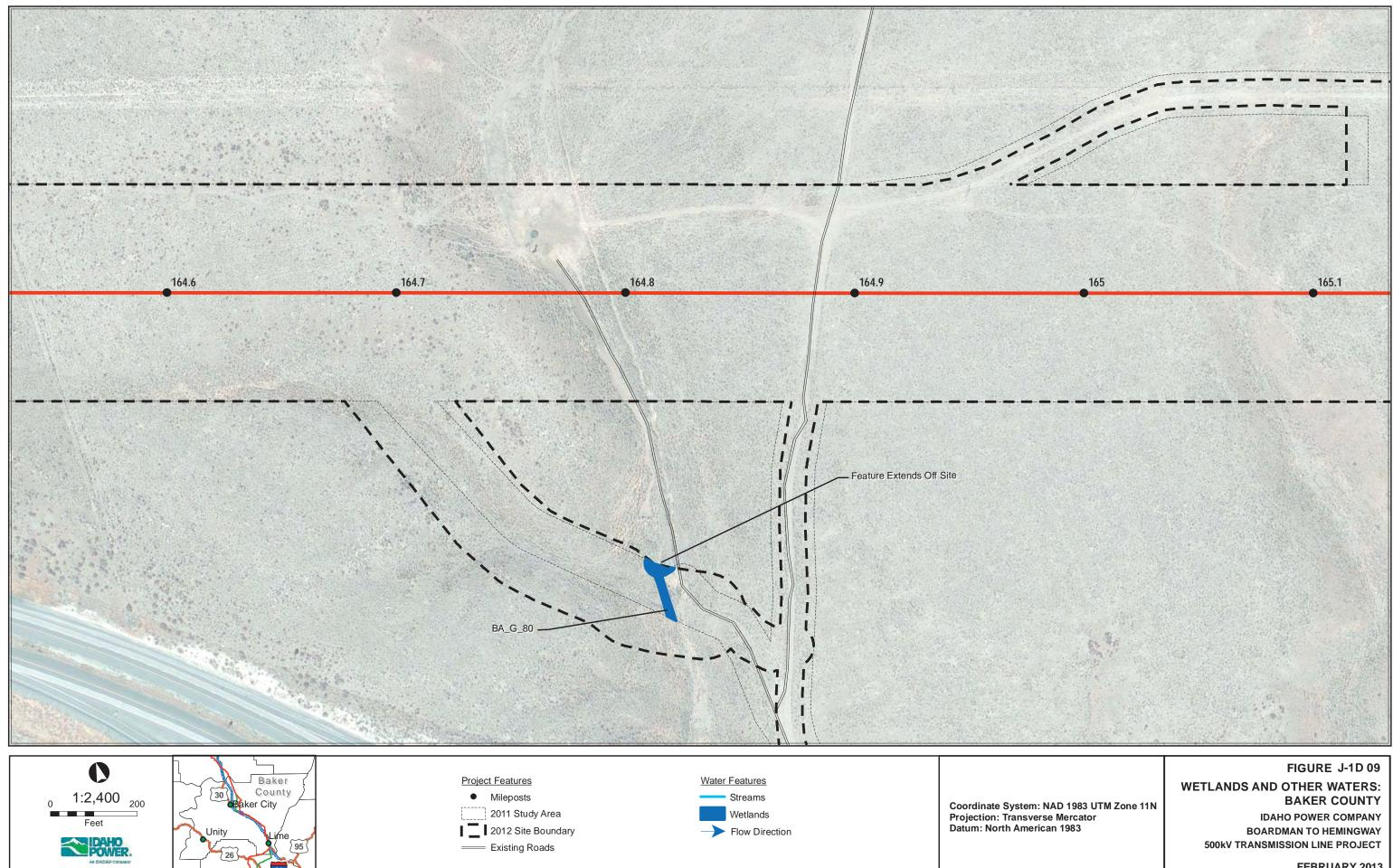
Last Saved: 23 Jan 2013 File: Z:\UtilServ\Boardman\_Hemingway\Reports\006\_Wetland\_Resources\2012\_Field\_Report\_Wetland\_Data\Report Data\Exhibit\_J\_2012\ExhibitJ\_EFSC\FigJ-1-5a\_Baker\_Detail.mxd

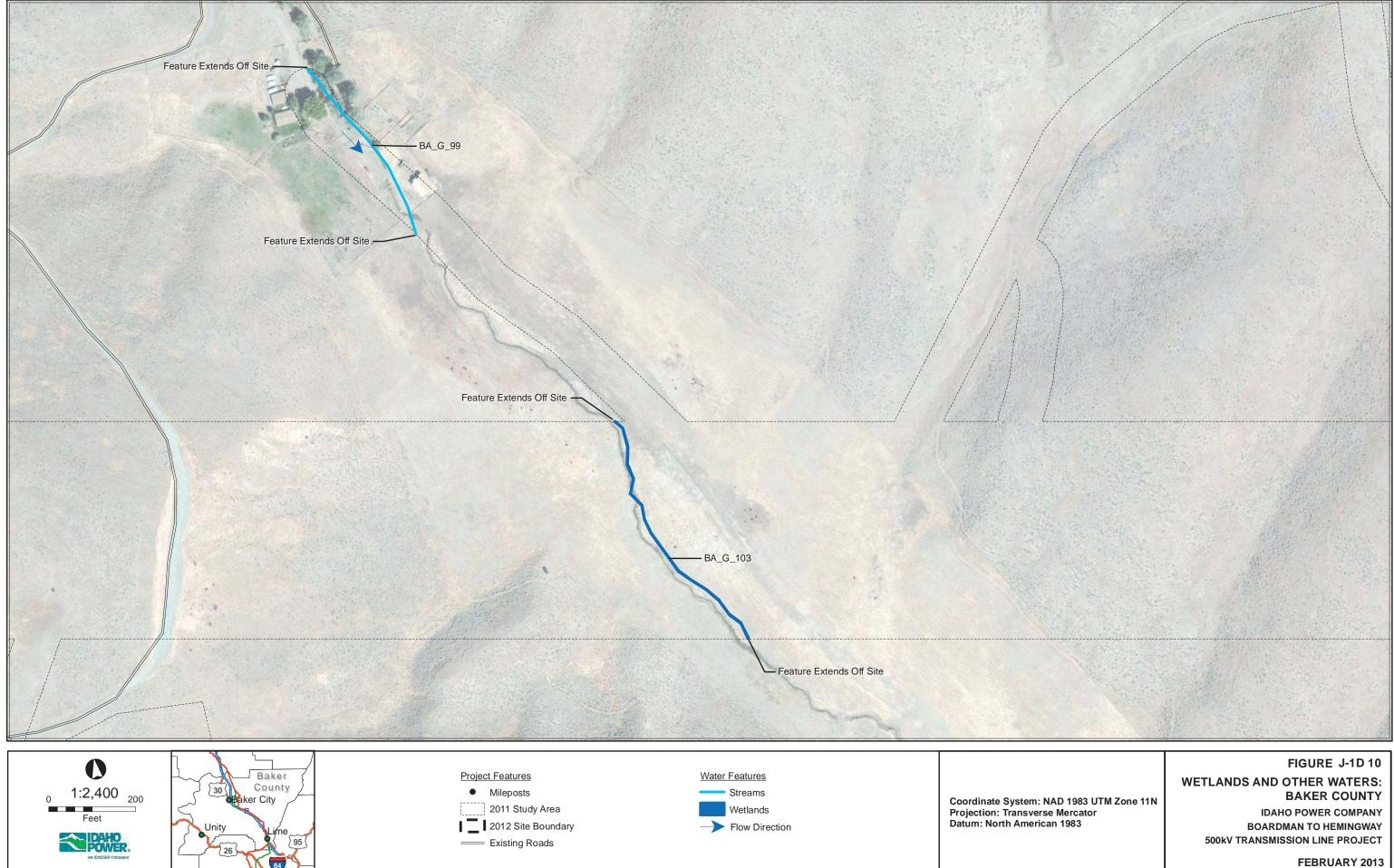
WETLANDS AND OTHER WATERS: **BAKER COUNTY** IDAHO POWER COMPANY **BOARDMAN TO HEMINGWAY** 500kV TRANSMISSION LINE PROJECT

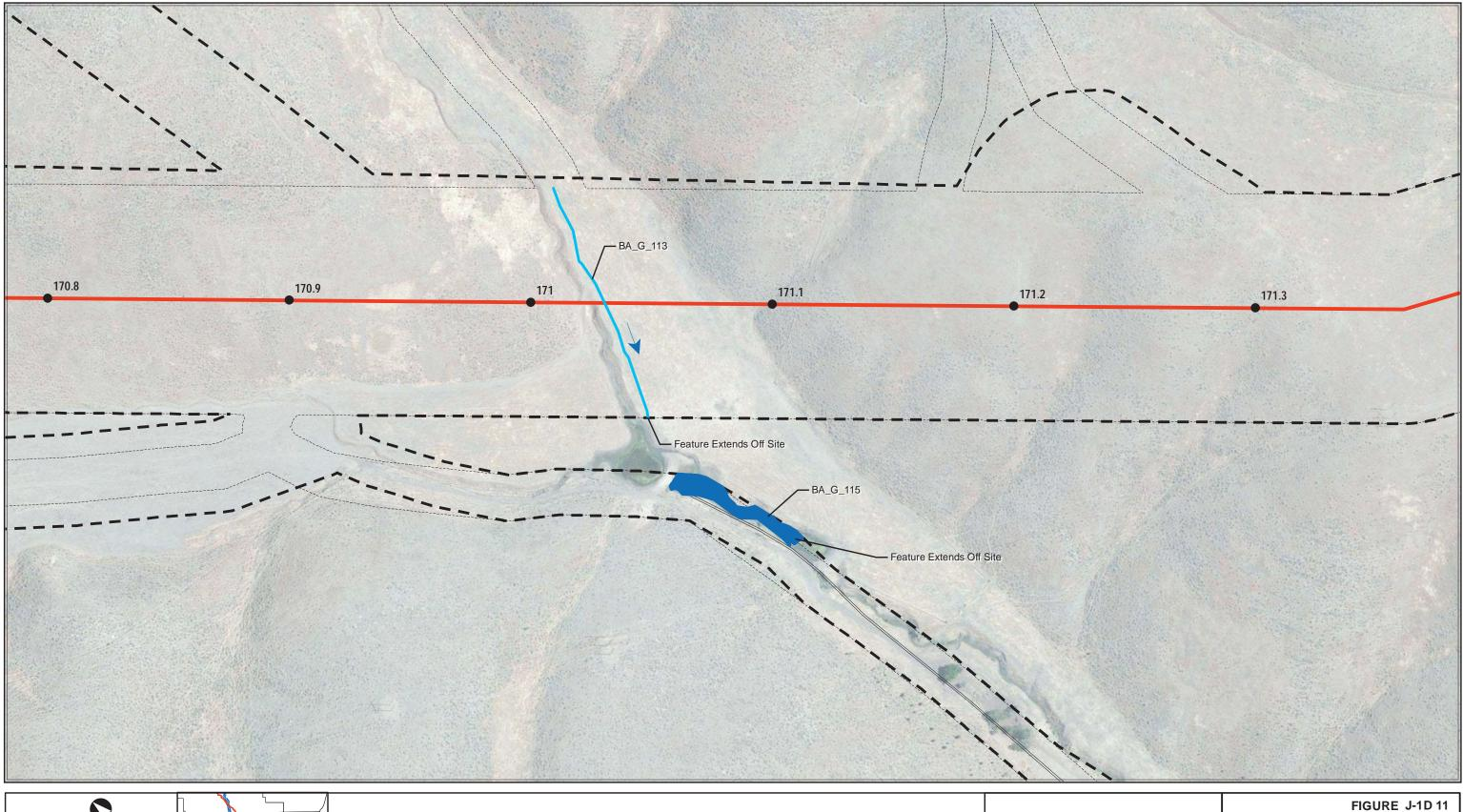


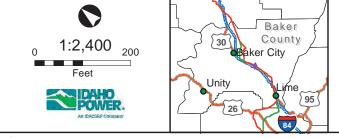










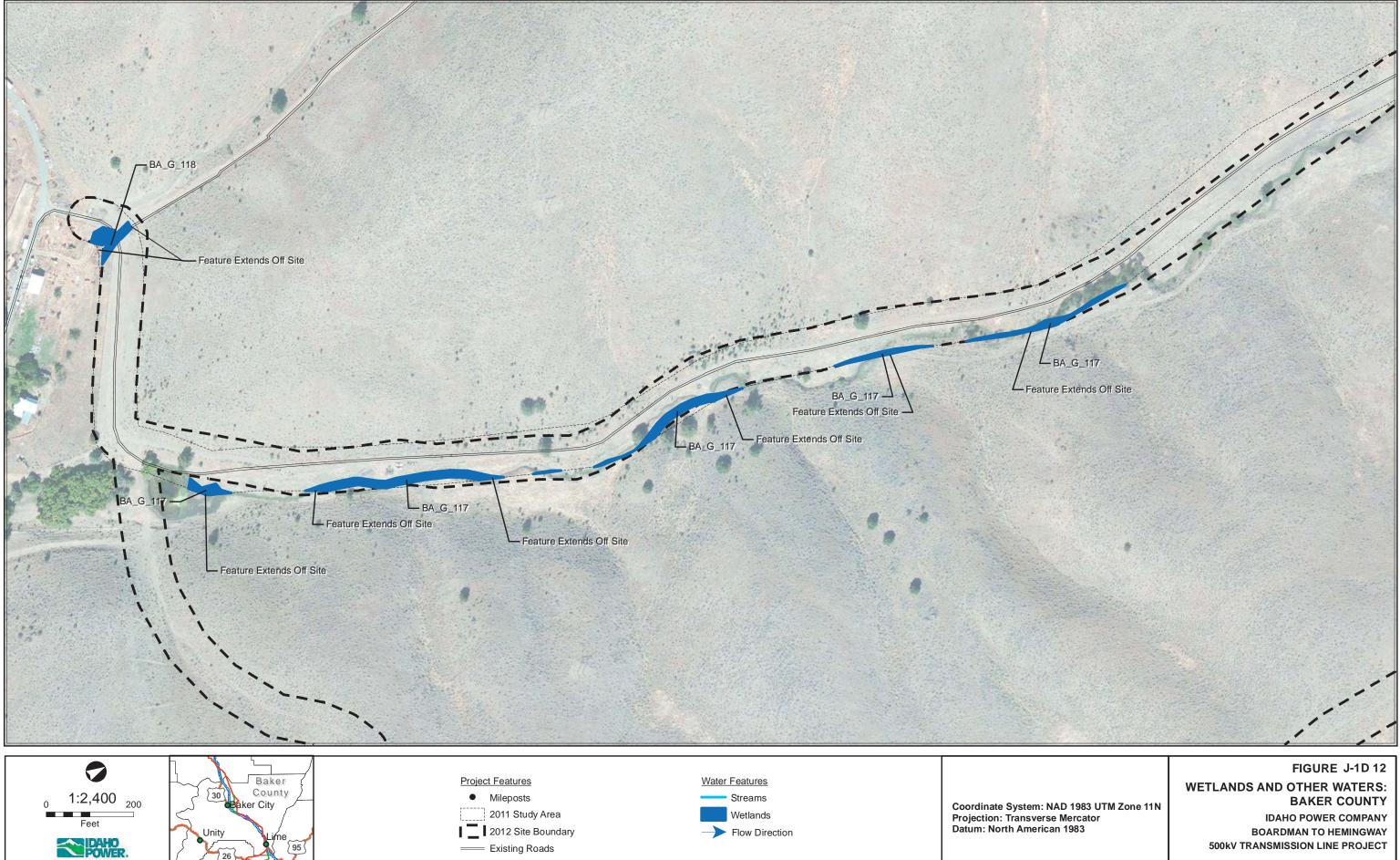


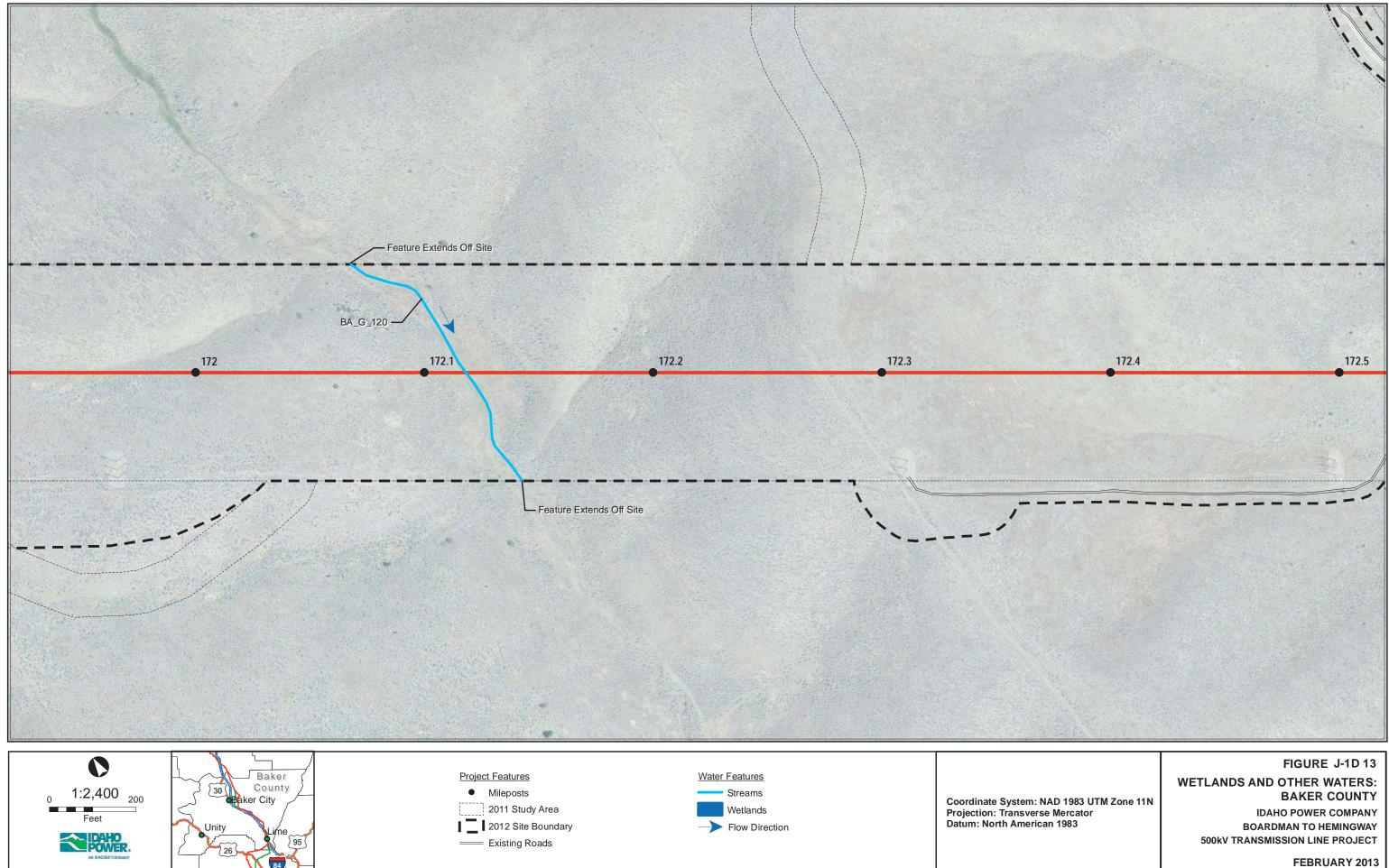




Last Saved: 23 Jan 2013 File: Z:\UtilServ\Boardman\_Hemingway\Reports\006\_Wetland\_Resources\2012\_Field\_Report\_Wetland\_Data\Report Data\Exhibit\_J\_2012\ExhibitJ\_EFSC\FigJ-1-5a\_Baker\_Detail.mxd

WETLANDS AND OTHER WATERS: BAKER COUNTY IDAHO POWER COMPANY **BOARDMAN TO HEMINGWAY** 500kV TRANSMISSION LINE PROJECT





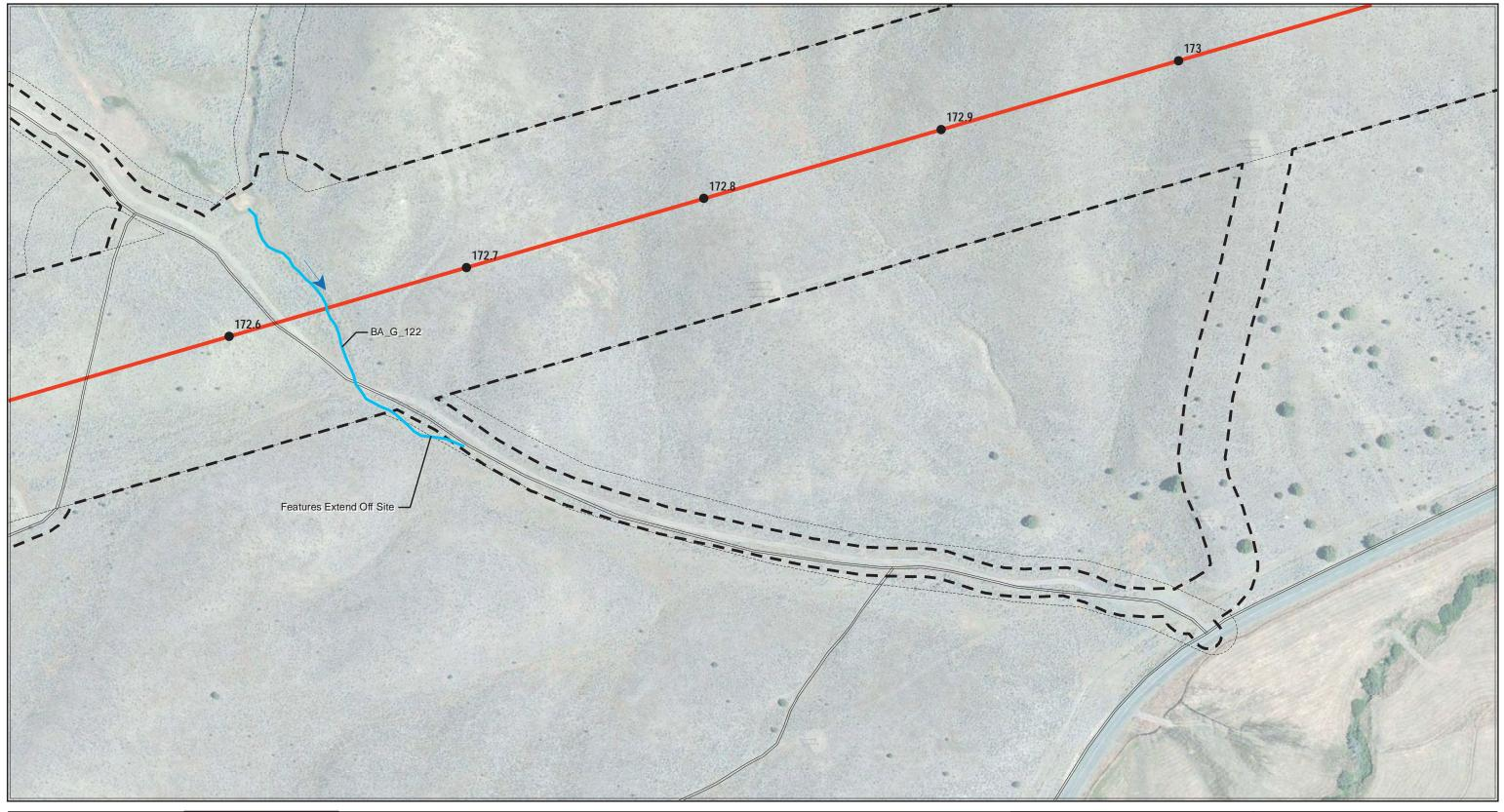
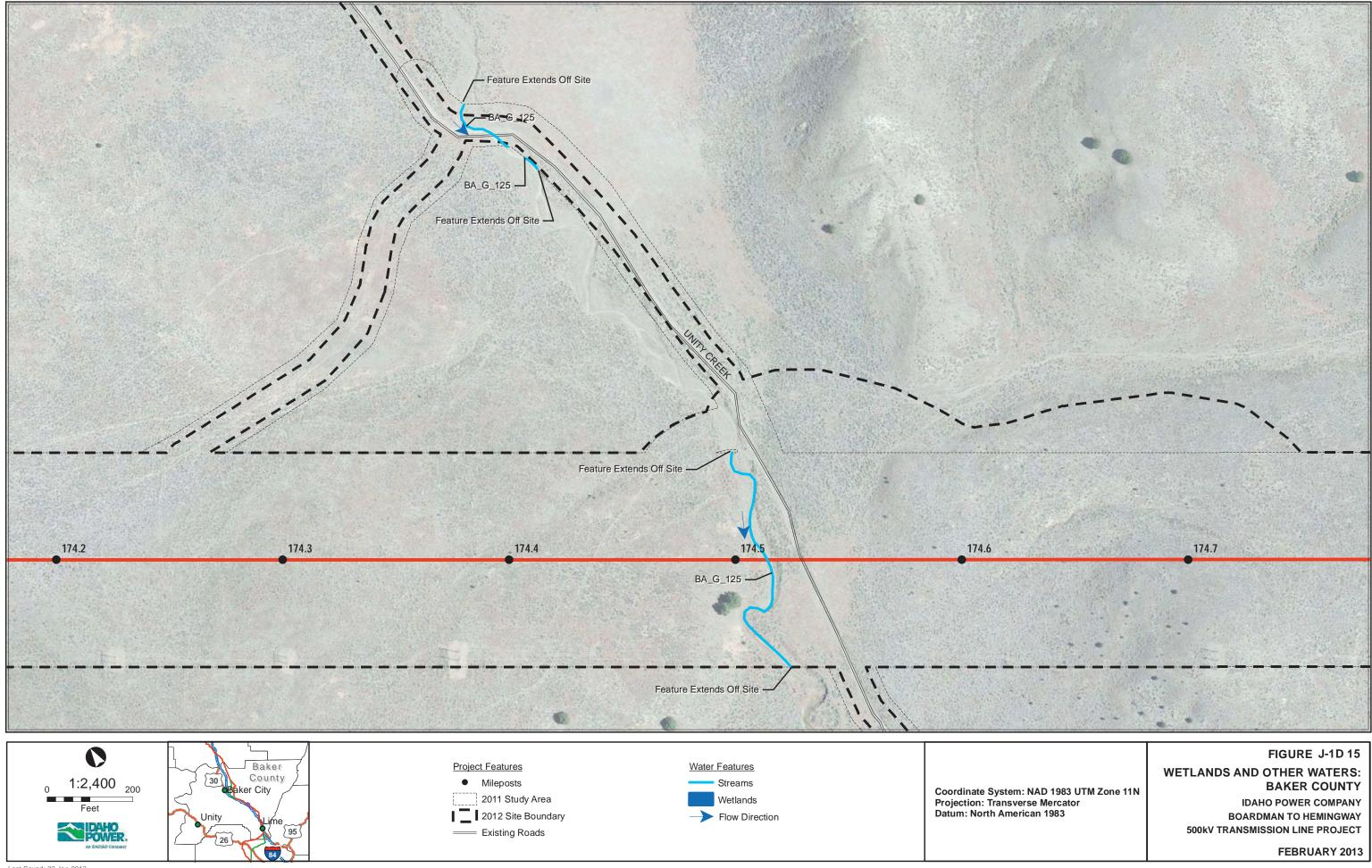
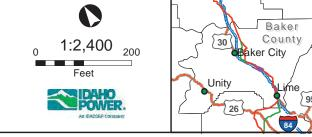




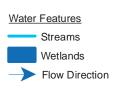
FIGURE J-1D 14 WETLANDS AND OTHER WATERS: BAKER COUNTY IDAHO POWER COMPANY **BOARDMAN TO HEMINGWAY** 500kV TRANSMISSION LINE PROJECT





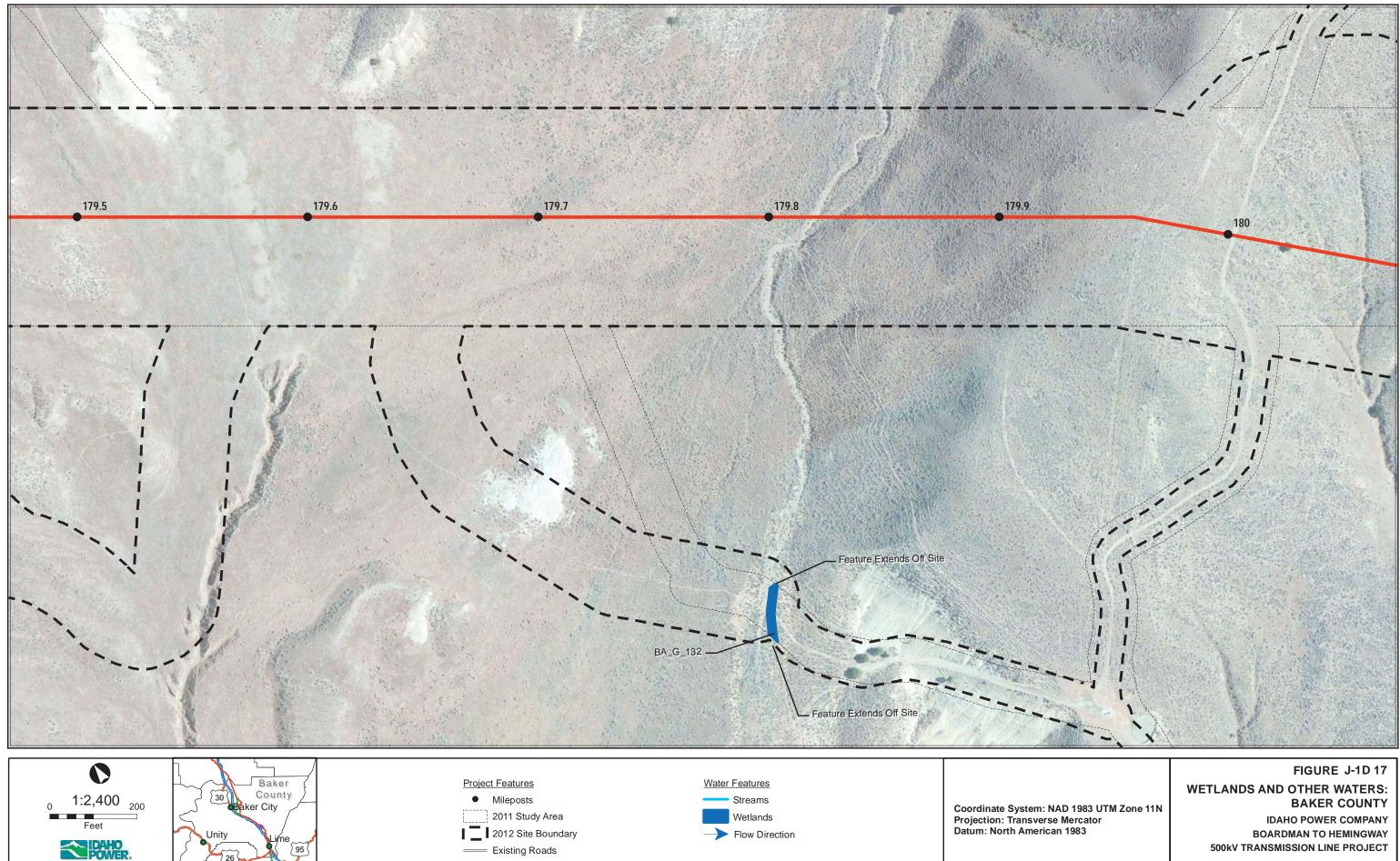


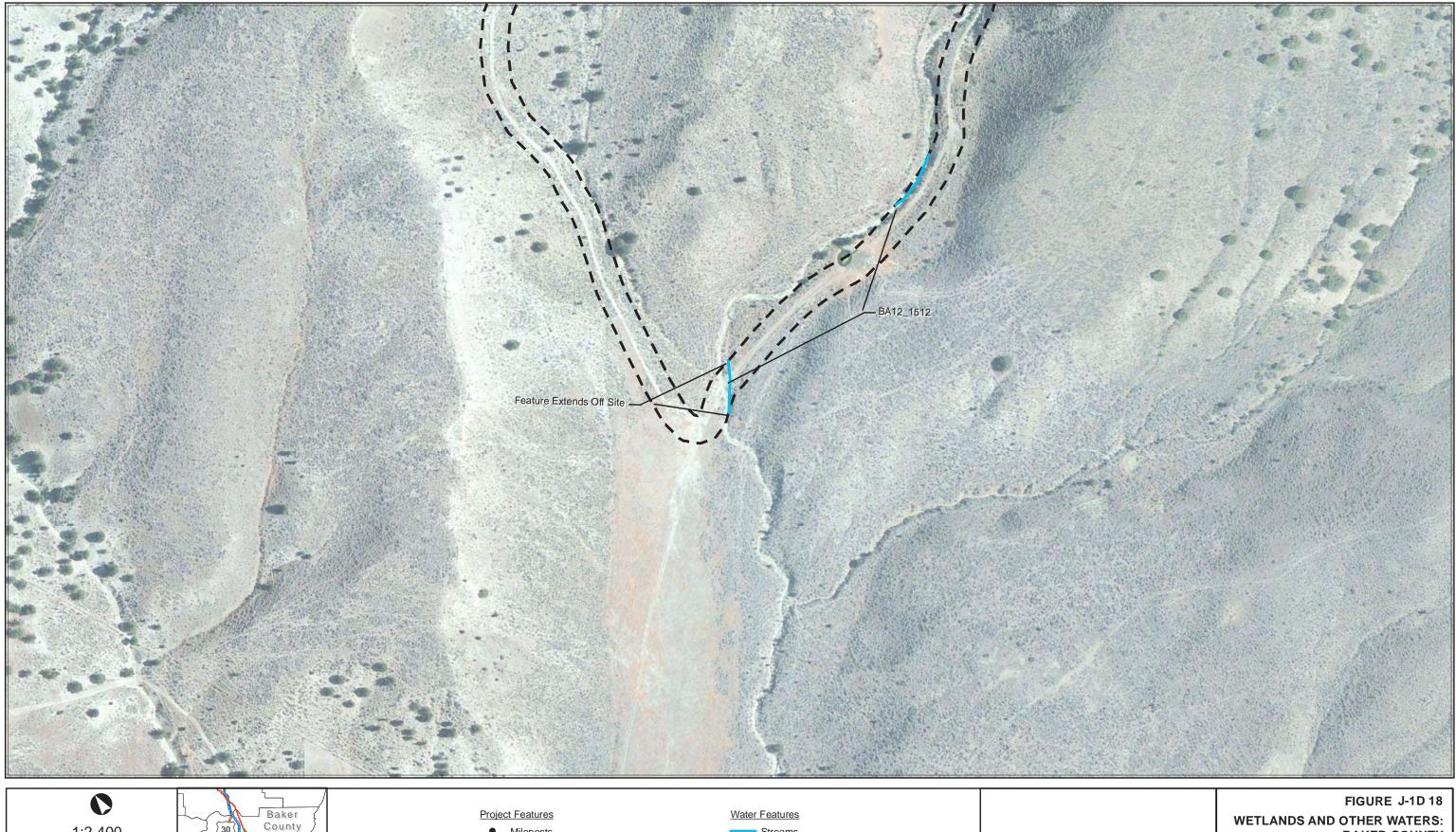


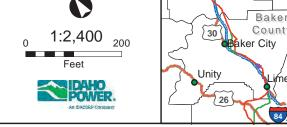



Last Saved: 23 Jan 2013 File: Z:\UtilServ\Boardman\_Hemingway\Reports\006\_Wetland\_Resources\2012\_Field\_Report\_Wetland\_Data\Report Data\Exhibit\_J\_2012\ExhibitJ\_EFSC\FigJ-1-5a\_Baker\_Detail.mxd

FIGURE J-1D 16 WETLANDS AND OTHER WATERS: BAKER COUNTY IDAHO POWER COMPANY **BOARDMAN TO HEMINGWAY** 500kV TRANSMISSION LINE PROJECT





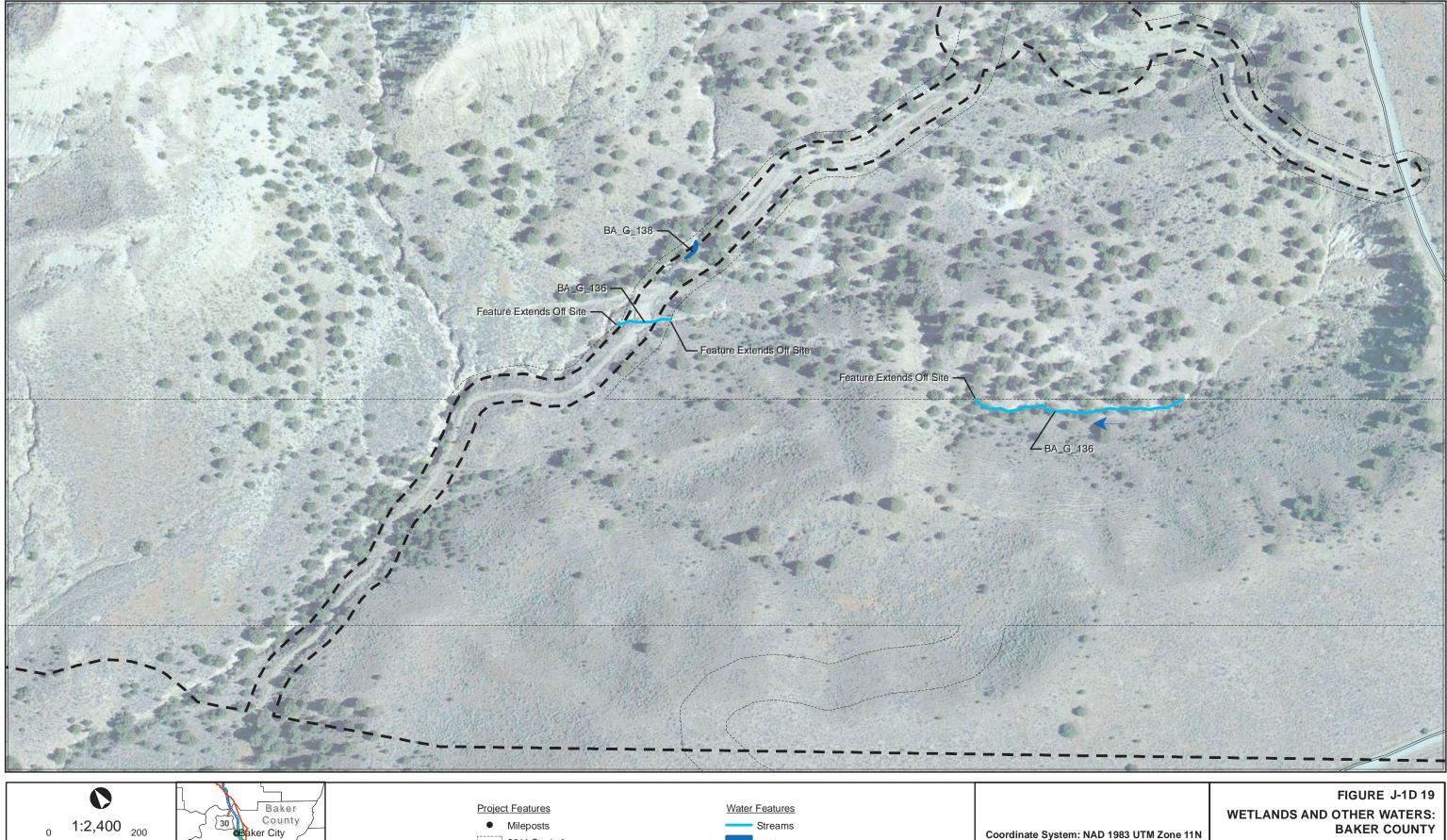






Last Saved: 23 Jan 2013 File: Z:\UtilServ\Boardman\_Hemingway\Reports\006\_Wetland\_Resources\2012\_Field\_Report\_Wetland\_Data\Report Data\Exhibit\_J\_2012\ExhibitJ\_EFSC\FigJ-1-5a\_Baker\_Detail.mxd

BAKER COUNTY IDAHO POWER COMPANY **BOARDMAN TO HEMINGWAY** 500kV TRANSMISSION LINE PROJECT



Wetlands

2011 Study Area

2012 Site Boundary

= Existing Roads

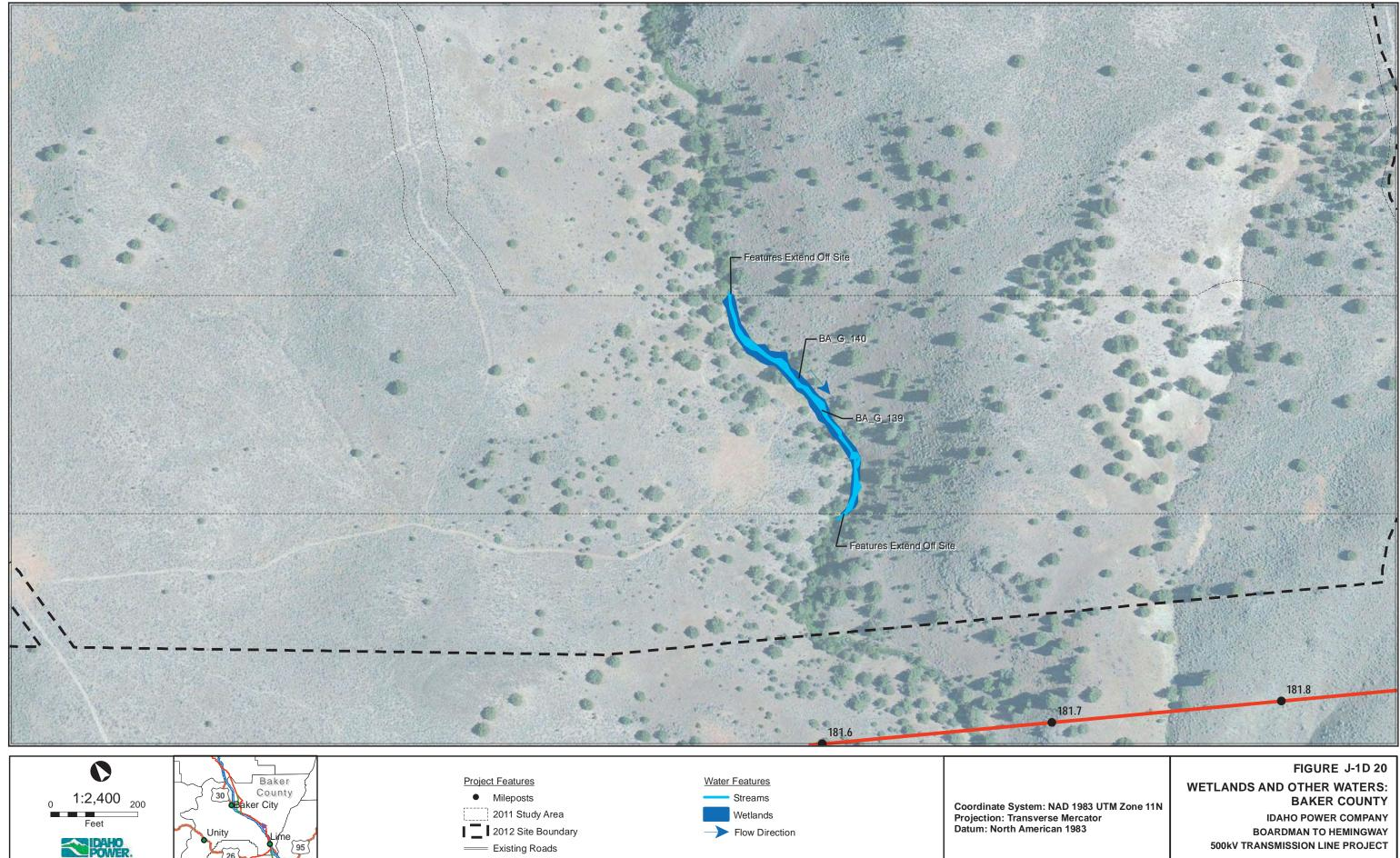
Feet

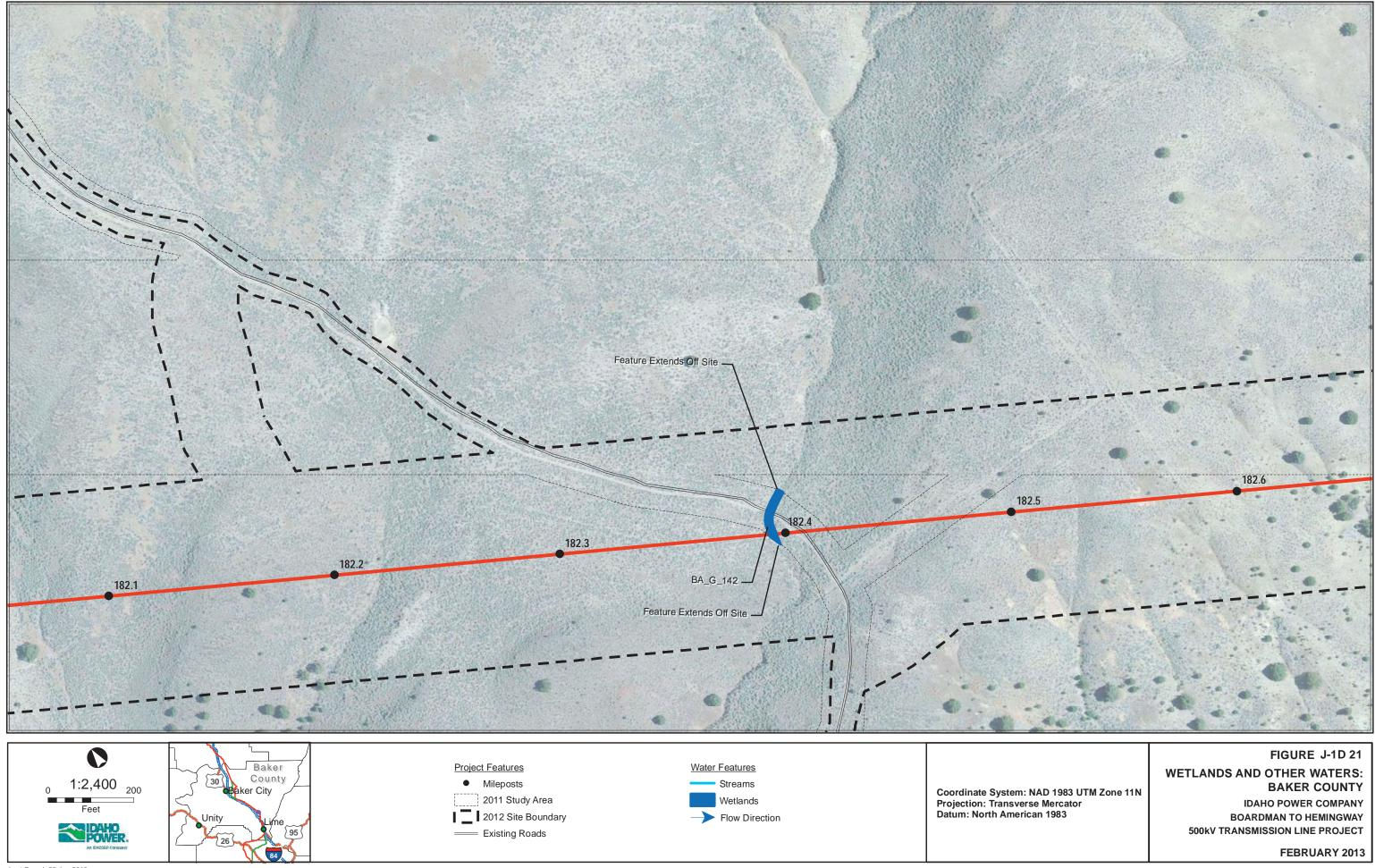
**DAHO** POWER

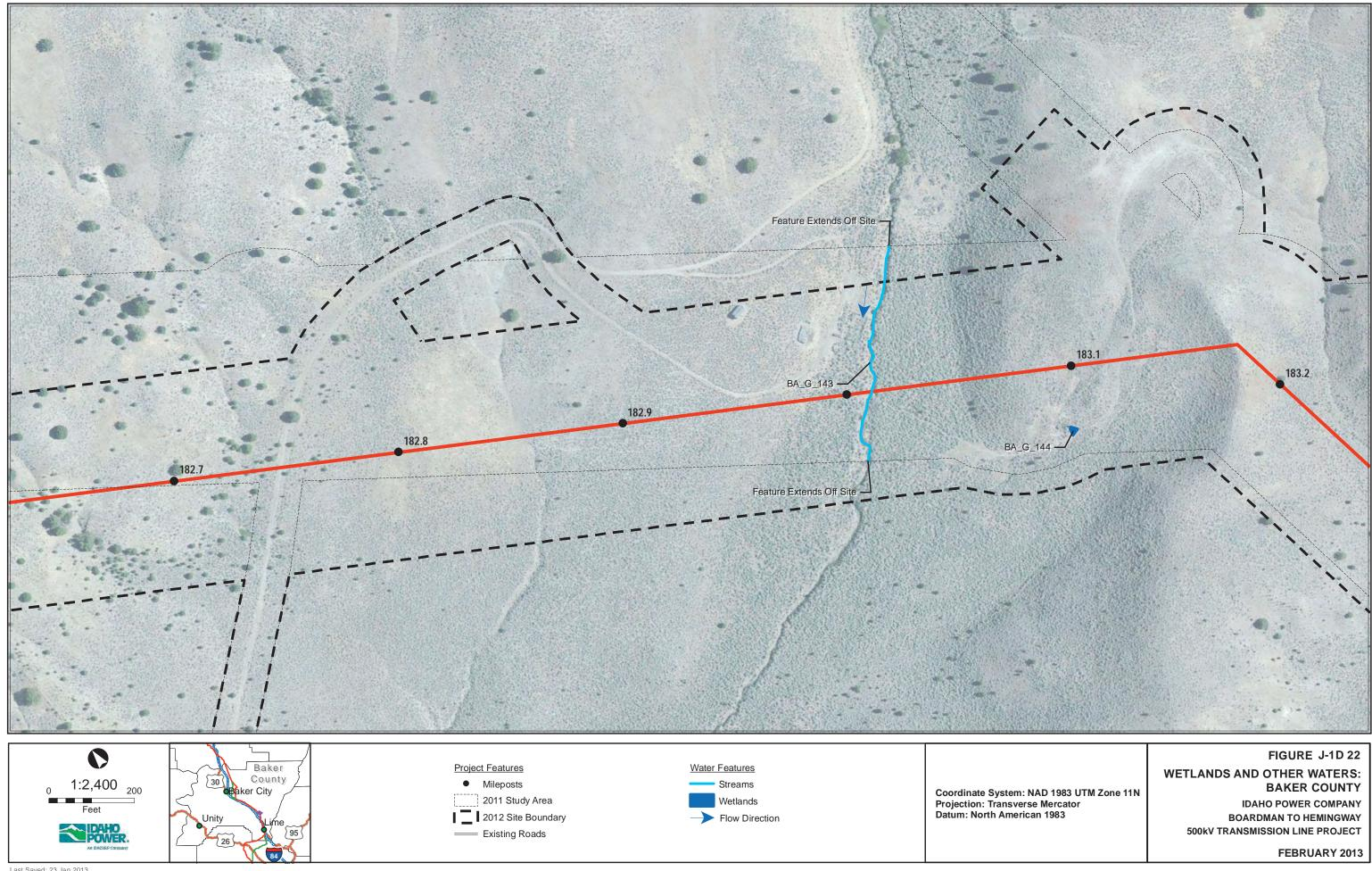
Last Saved: 23 Jan 2013 File: Z:\UtilServ\Boardman\_Hemingway\Reports\006\_Wetland\_Resources\2012\_Field\_Report\_Wetland\_Data\Report Data\Exhibit\_J\_2012\ExhibitJ\_EFSC\FigJ-1-5a\_Baker\_Detail.mxd

Coordinate System: NAD 1983 UTM Zone 11N Projection: Transverse Mercator Datum: North American 1983

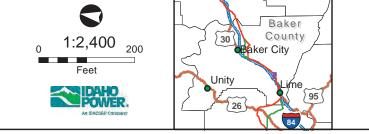
BAKER COUNTY IDAHO POWER COMPANY **BOARDMAN TO HEMINGWAY** 500kV TRANSMISSION LINE PROJECT



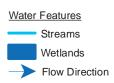






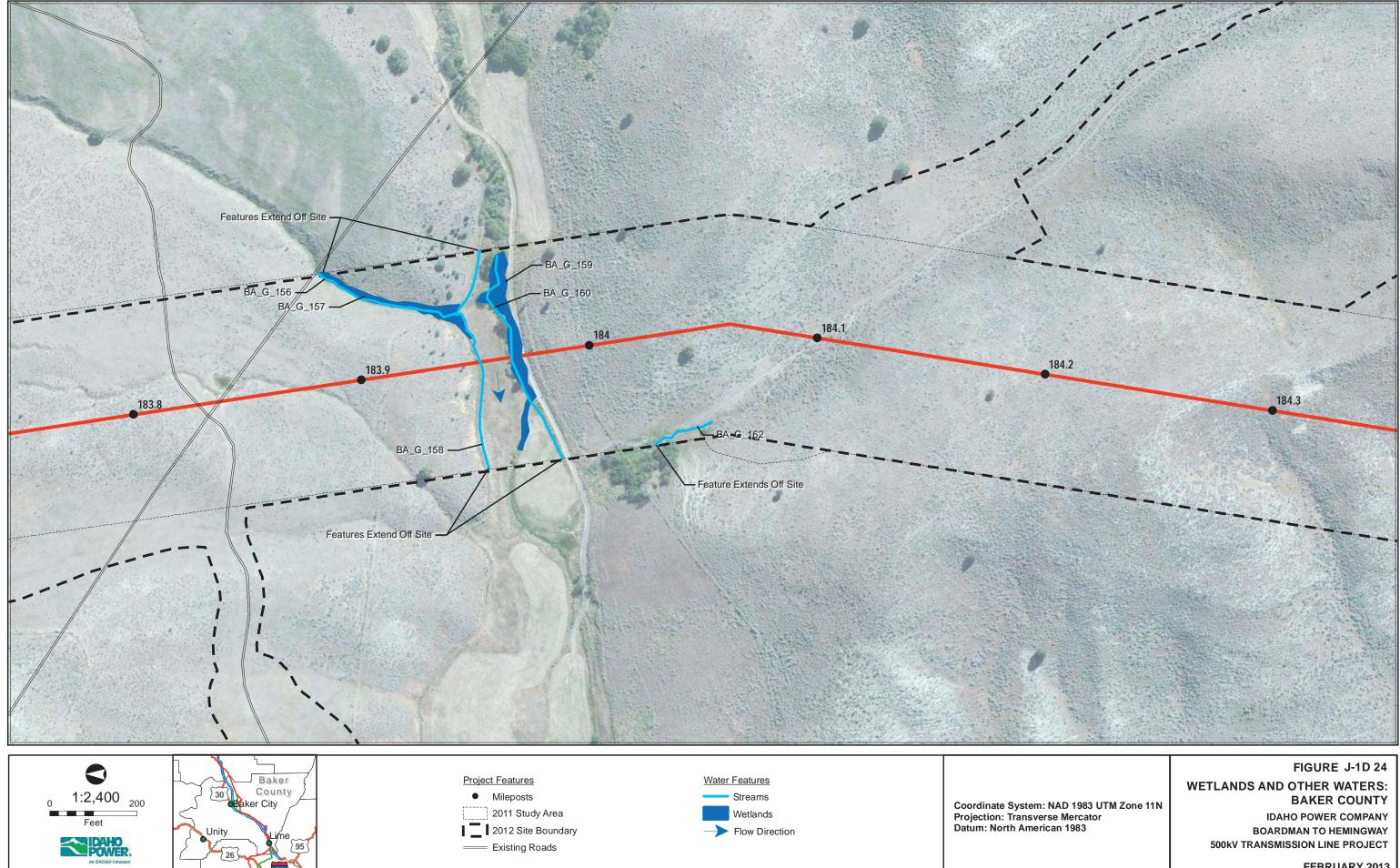


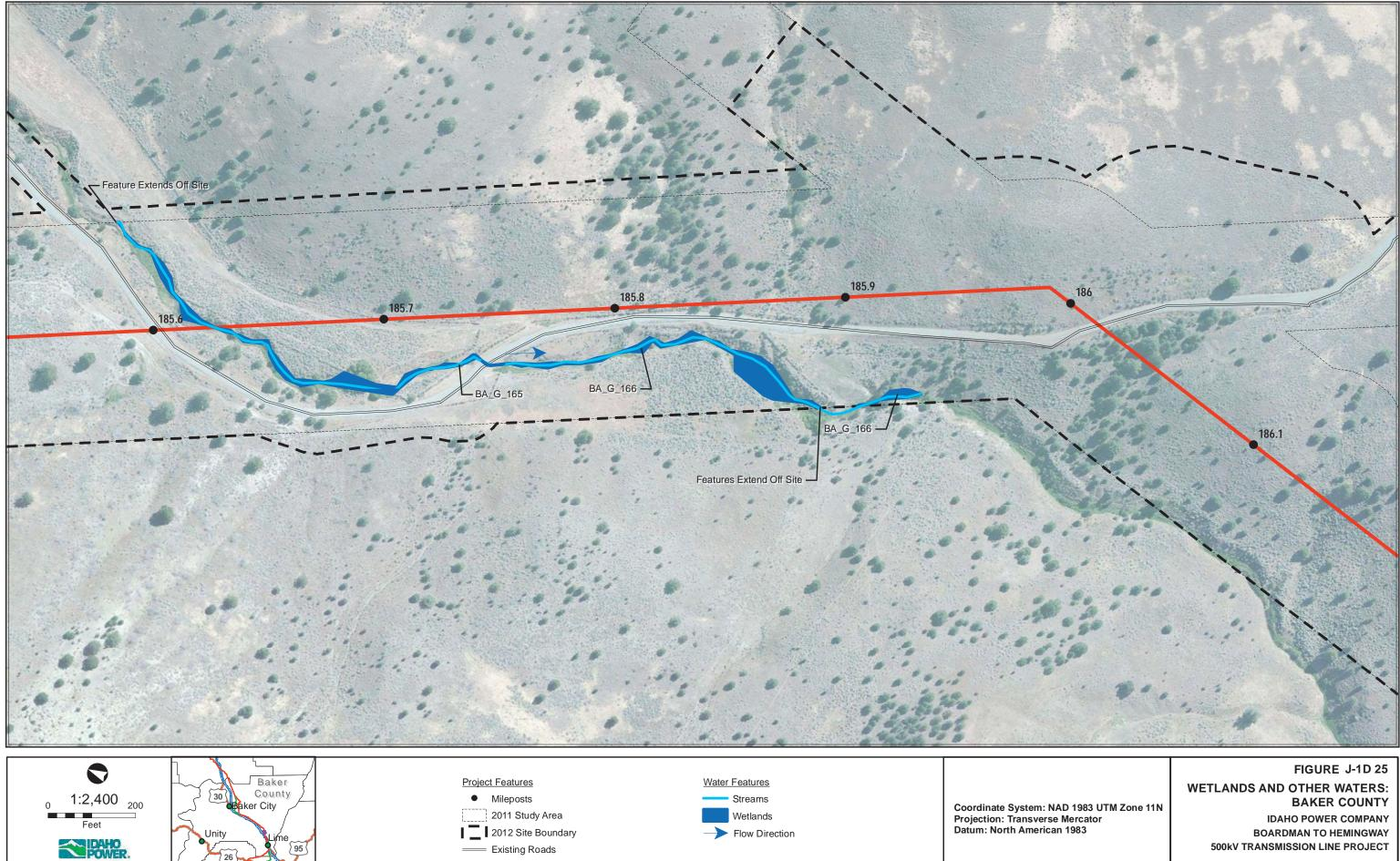


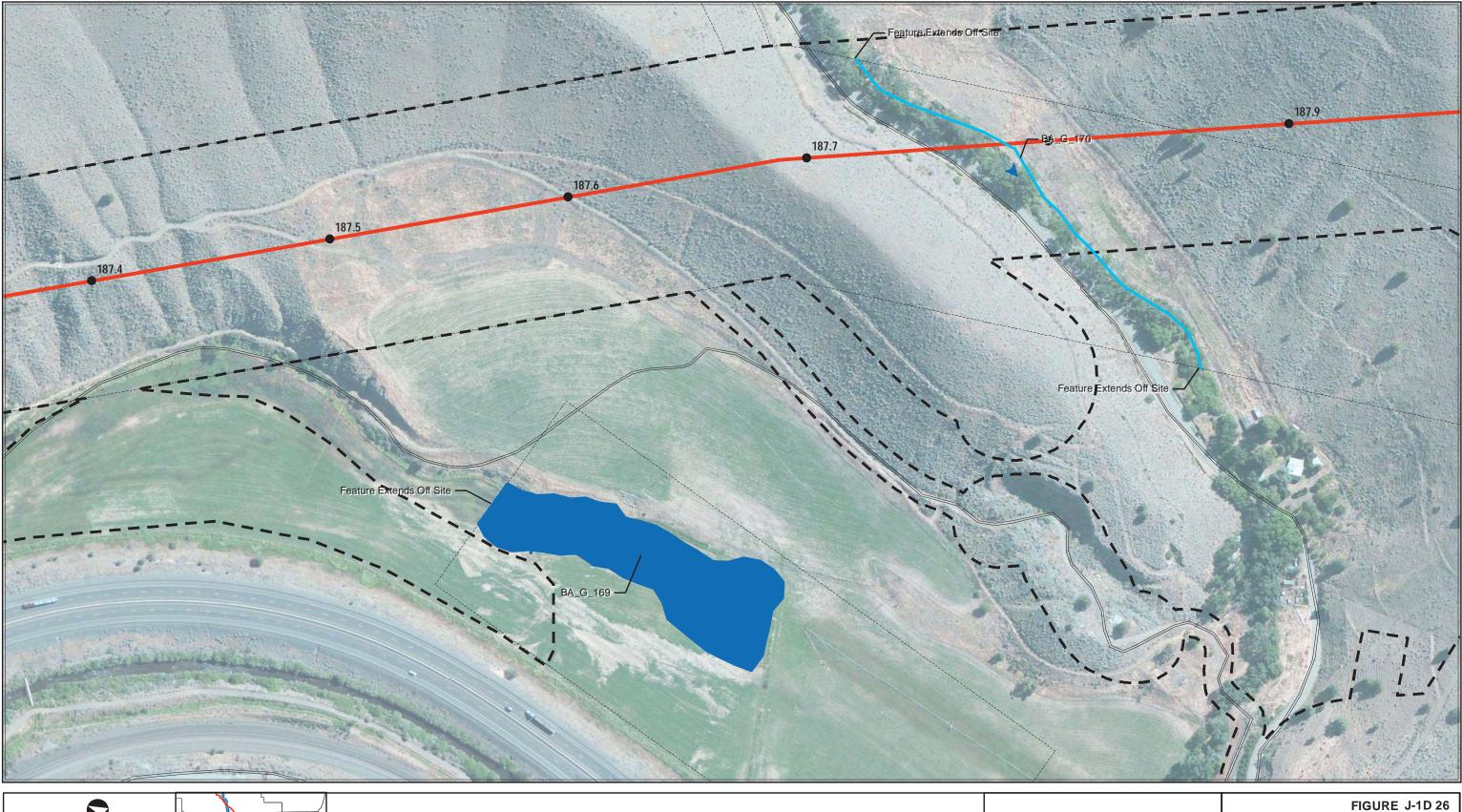


Last Saved: 23 Jan 2013 File: Z:\UtilServ\Boardman\_Hemingway\Reports\006\_Wetland\_Resources\2012\_Field\_Report\_Wetland\_Data\Report Data\Exhibit\_J\_2012\ExhibitJ\_EFSC\FigJ-1-5a\_Baker\_Detail.mxd

WETLANDS AND OTHER WATERS: BAKER COUNTY IDAHO POWER COMPANY **BOARDMAN TO HEMINGWAY** 500kV TRANSMISSION LINE PROJECT



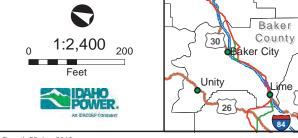




Water Features

Streams

Wetlands



Last Saved: 23 Jan 2013 File: Z:\UtilServ\Boardman\_Hemingway\Reports\006\_Wetland\_Resources\2012\_Field\_Report\_Wetland\_Data\Report Data\Exhibit\_J\_2012\Exhibit\_J\_EFSC\FigJ-1-5a\_Baker\_Detail.mxd

Project Features

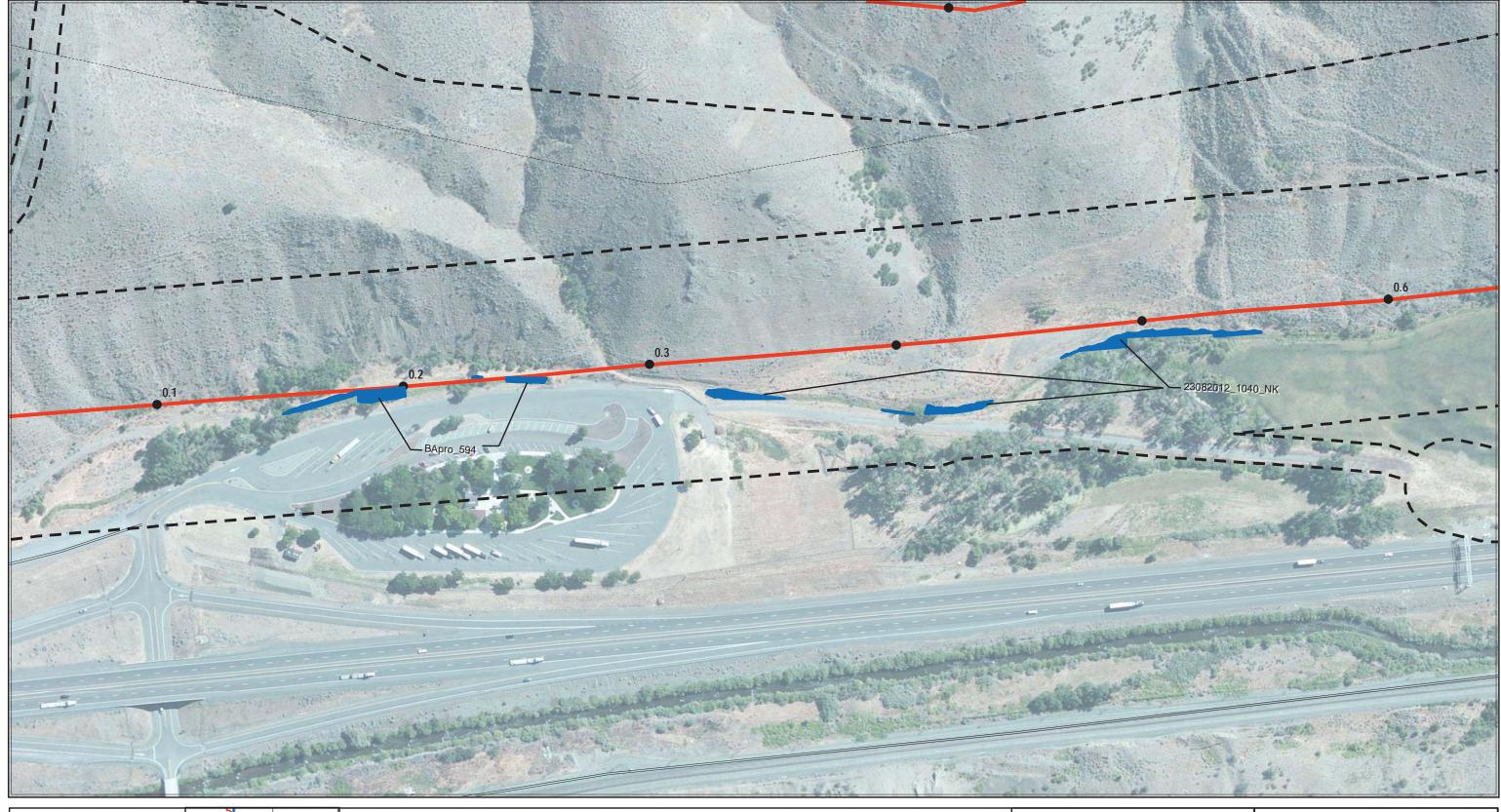
Mileposts

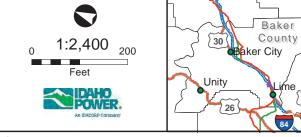
2011 Study Area

2012 Site Boundary

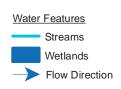
= Existing Roads

Coordinate System: NAD 1983 UTM Zone 11N Projection: Transverse Mercator Datum: North American 1983 WETLANDS AND OTHER WATERS: BAKER COUNTY IDAHO POWER COMPANY BOARDMAN TO HEMINGWAY 500kV TRANSMISSION LINE PROJECT

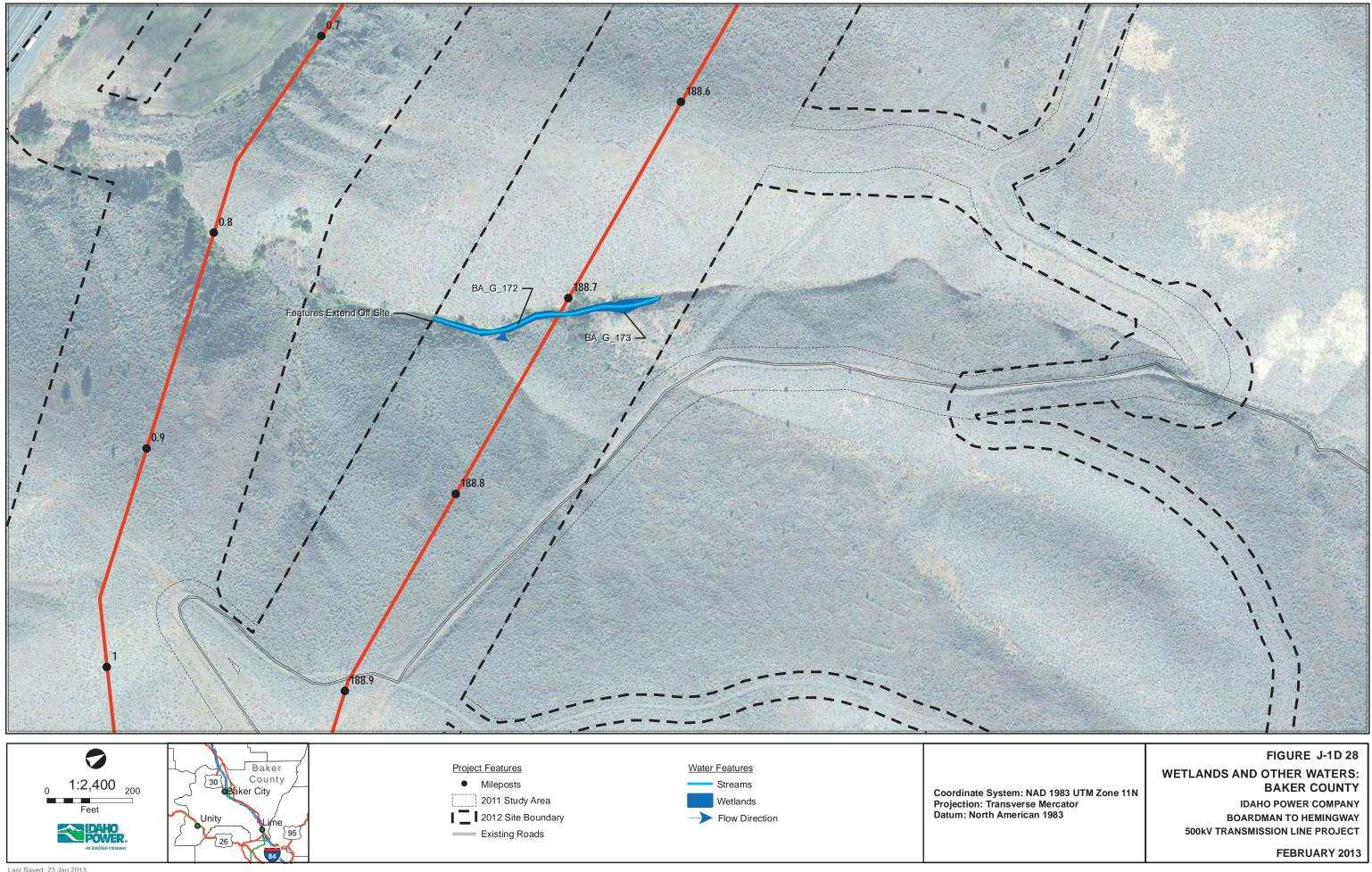




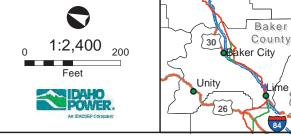




Last Saved: 23 Jan 2013 File: Z:\UtilServ\Boardman\_Hemingway\Reports\006\_Wetland\_Resources\2012\_Field\_Report\_Wetland\_Data\Report Data\Exhibit\_J\_2012\ExhibitJ\_EFSC\FigJ-1-5a\_Baker\_Detail.mxd FIGURE J-1D 27 WETLANDS AND OTHER WATERS: BAKER COUNTY IDAHO POWER COMPANY BOARDMAN TO HEMINGWAY 500kV TRANSMISSION LINE PROJECT







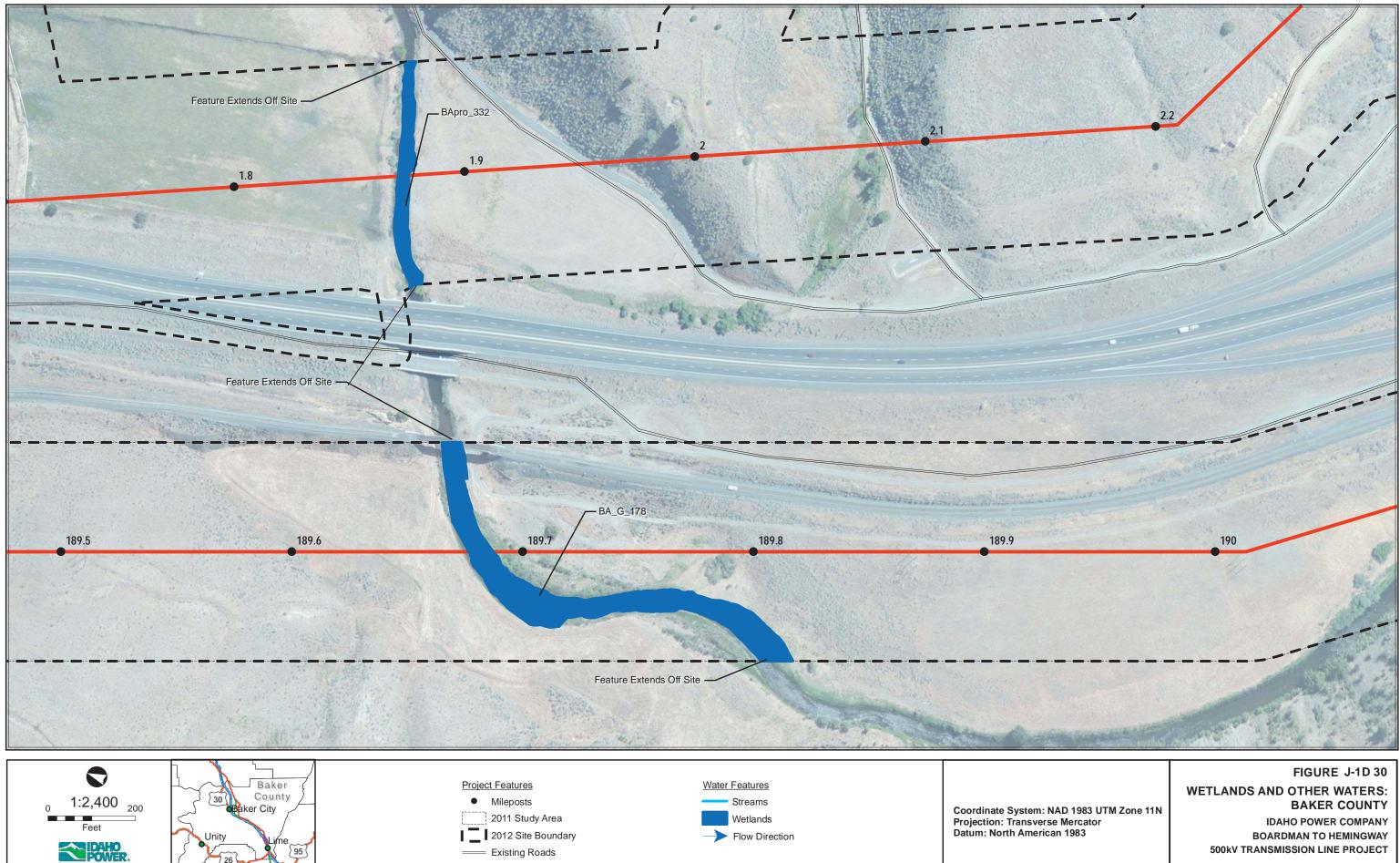


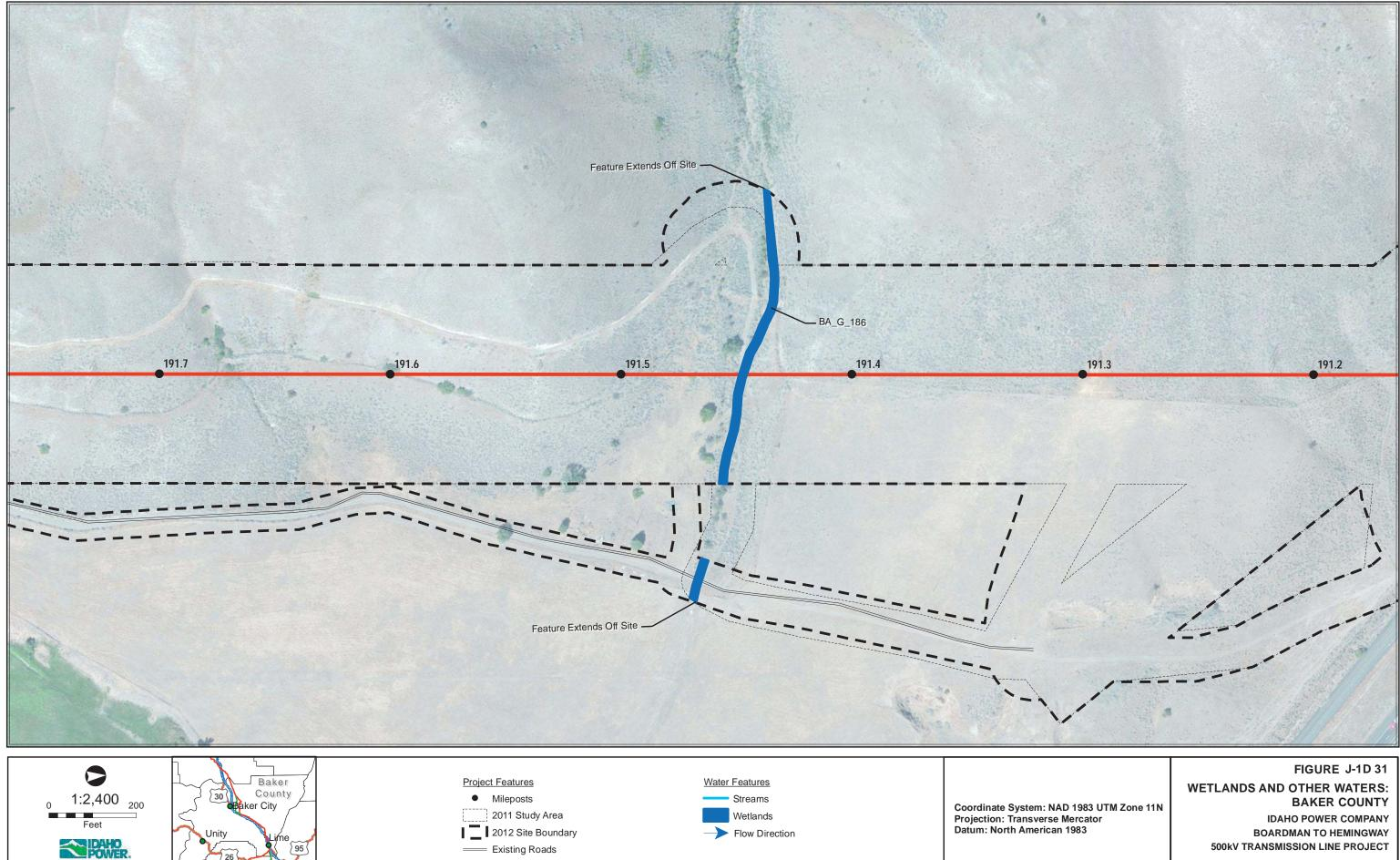




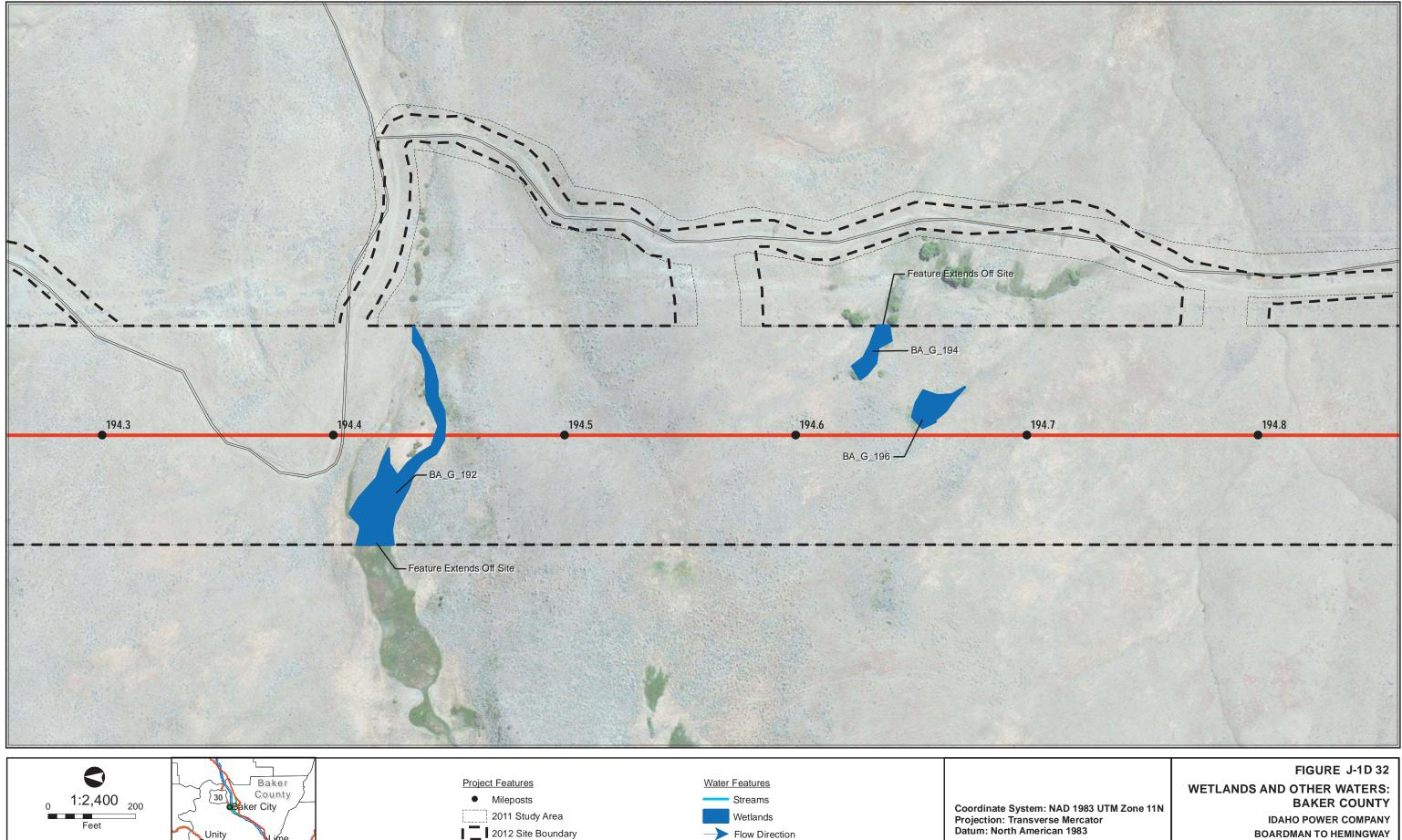
Last Saved: 23 Jan 2013 File: Z:\UtilServ\Boardman\_Hemingway\Reports\006\_Wetland\_Resources\2012\_Field\_Report\_Wetland\_Data\Report Data\Exhibit\_J\_2012\ExhibitJ\_EFSC\FigJ-1-5a\_Baker\_Detail.mxd

FIGURE J-1D 29 WETLANDS AND OTHER WATERS: **BAKER COUNTY** IDAHO POWER COMPANY **BOARDMAN TO HEMINGWAY** 500kV TRANSMISSION LINE PROJECT





500kV TRANSMISSION LINE PROJECT

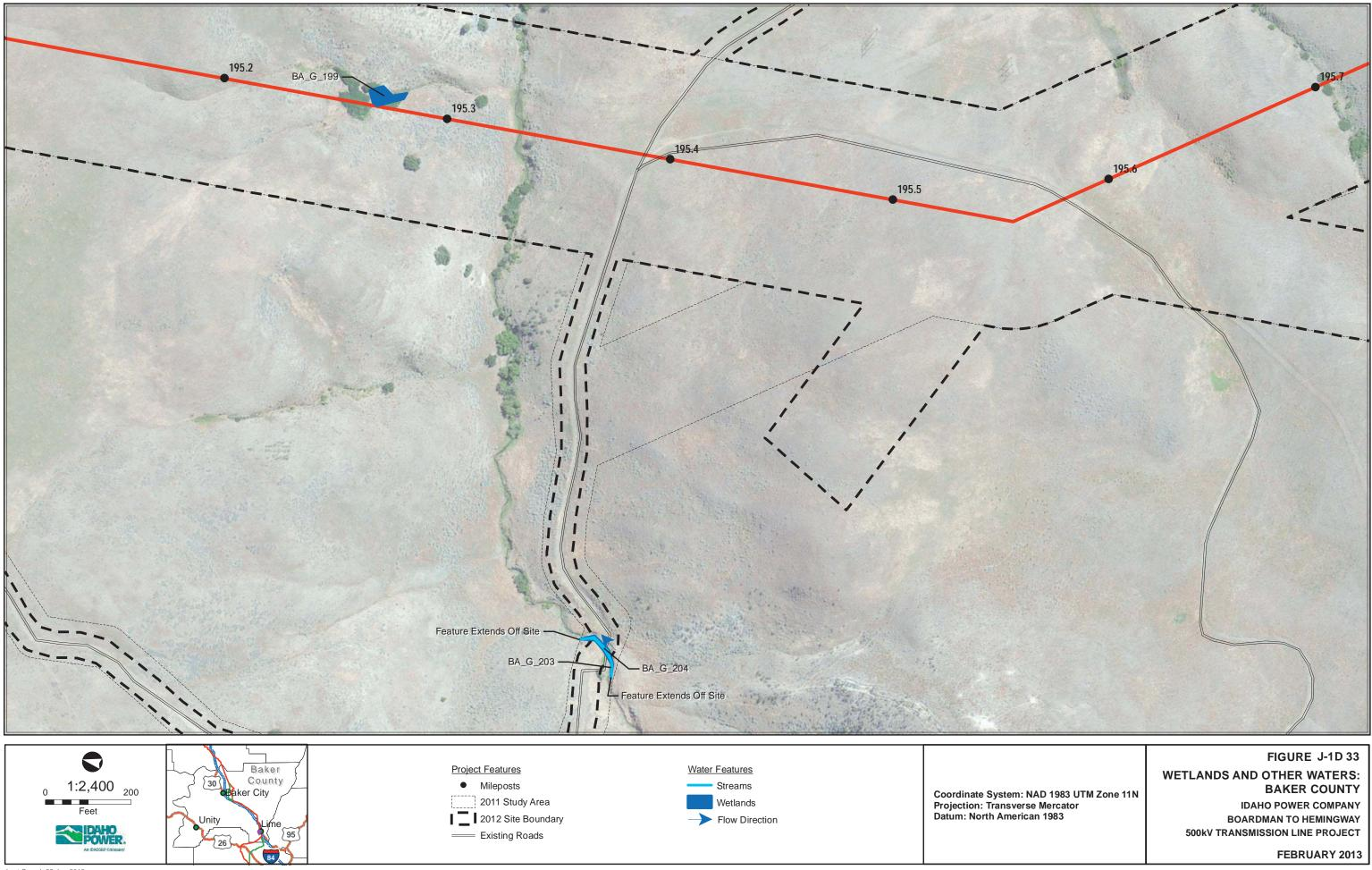


**DAHO** POWER

Last Saved: 23 Jan 2013 File: Z:\UtilServ\Boardman\_Hemingway\Reports\006\_Wetland\_Resources\2012\_Field\_Report\_Wetland\_Data\Report Data\Exhibit\_J\_2012\ExhibitJ\_EFSC\FigJ-1-5a\_Baker\_Detail.mxd

= Existing Roads

**BOARDMAN TO HEMINGWAY** 500kV TRANSMISSION LINE PROJECT



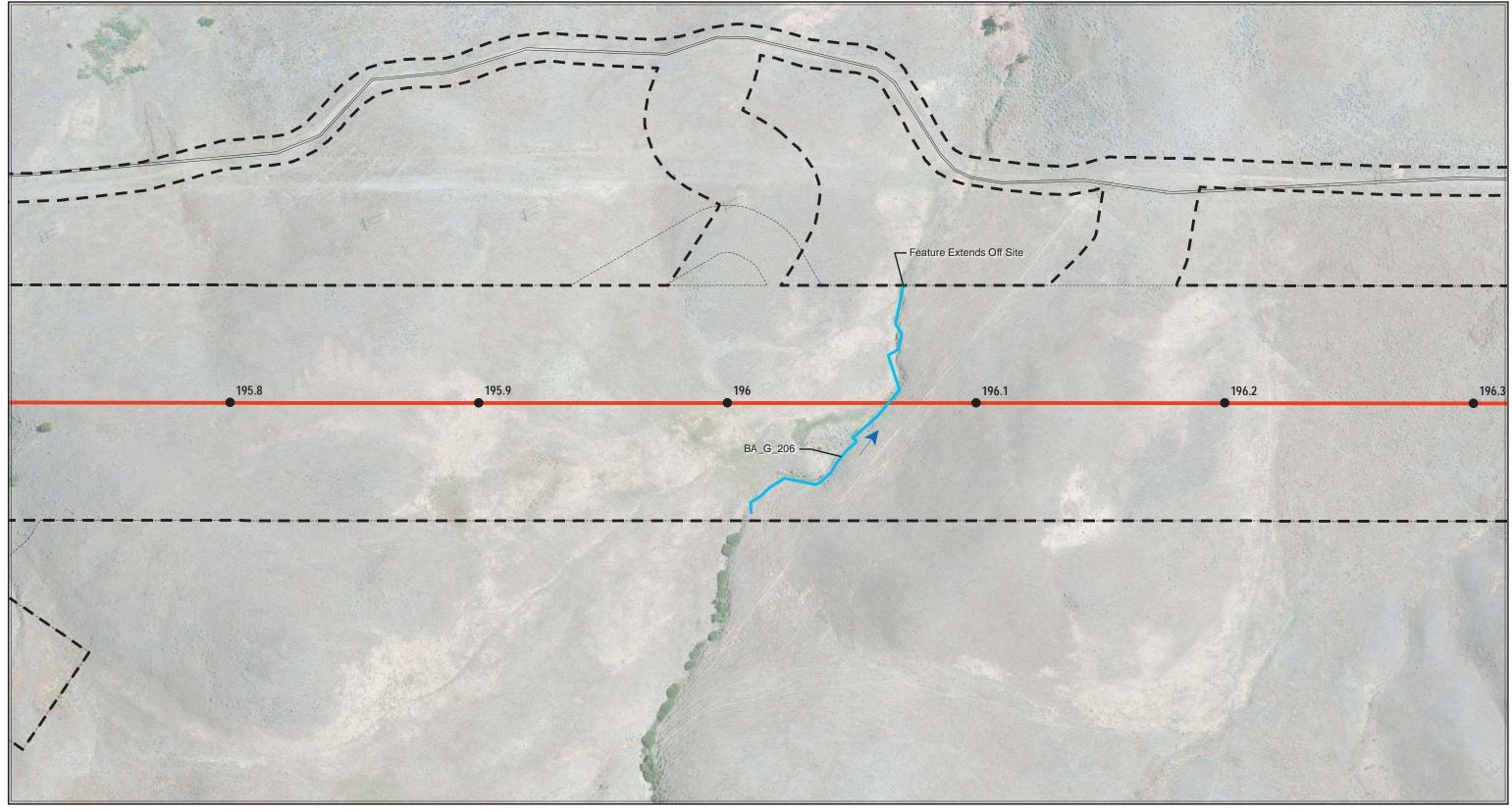
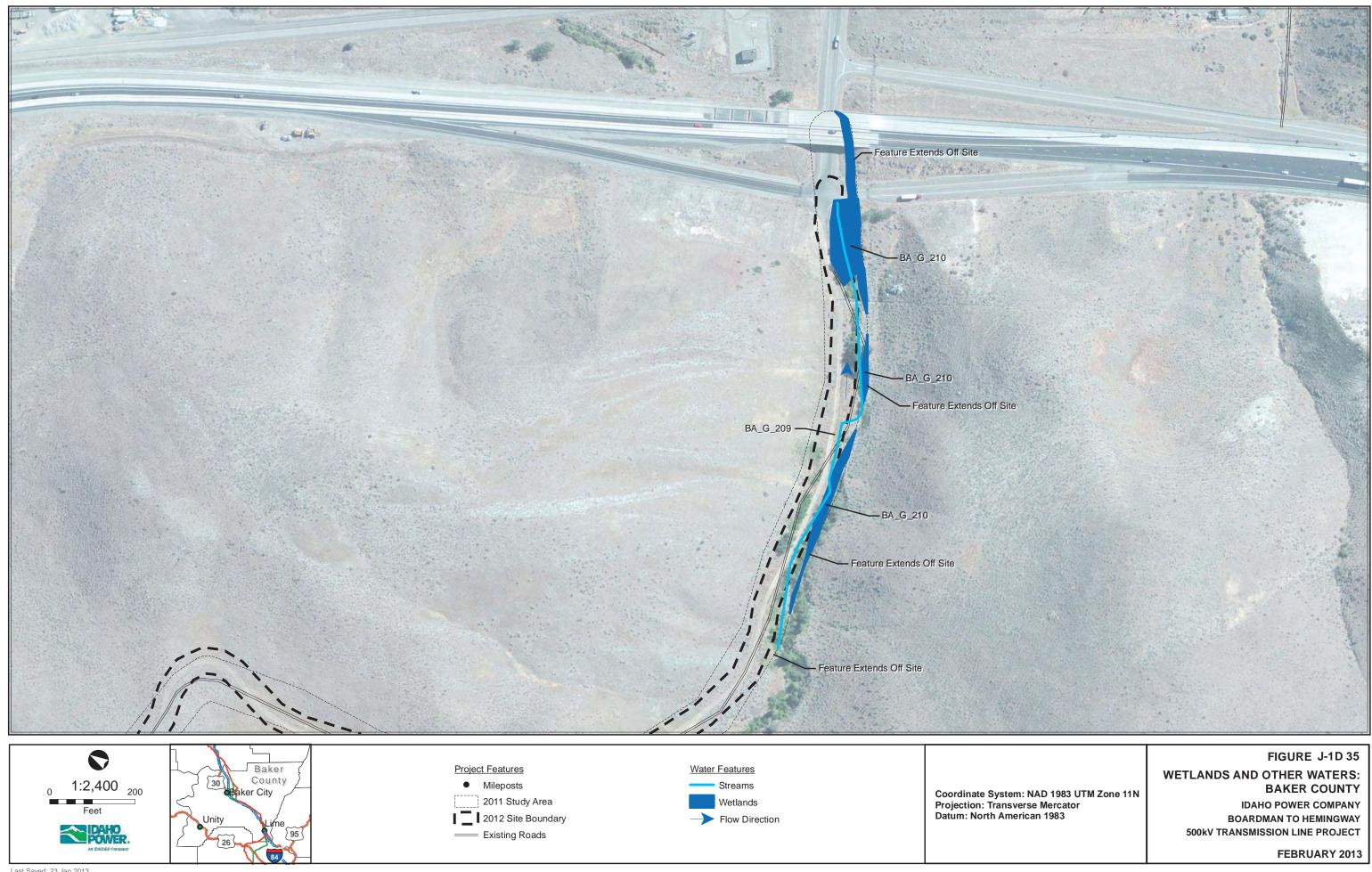
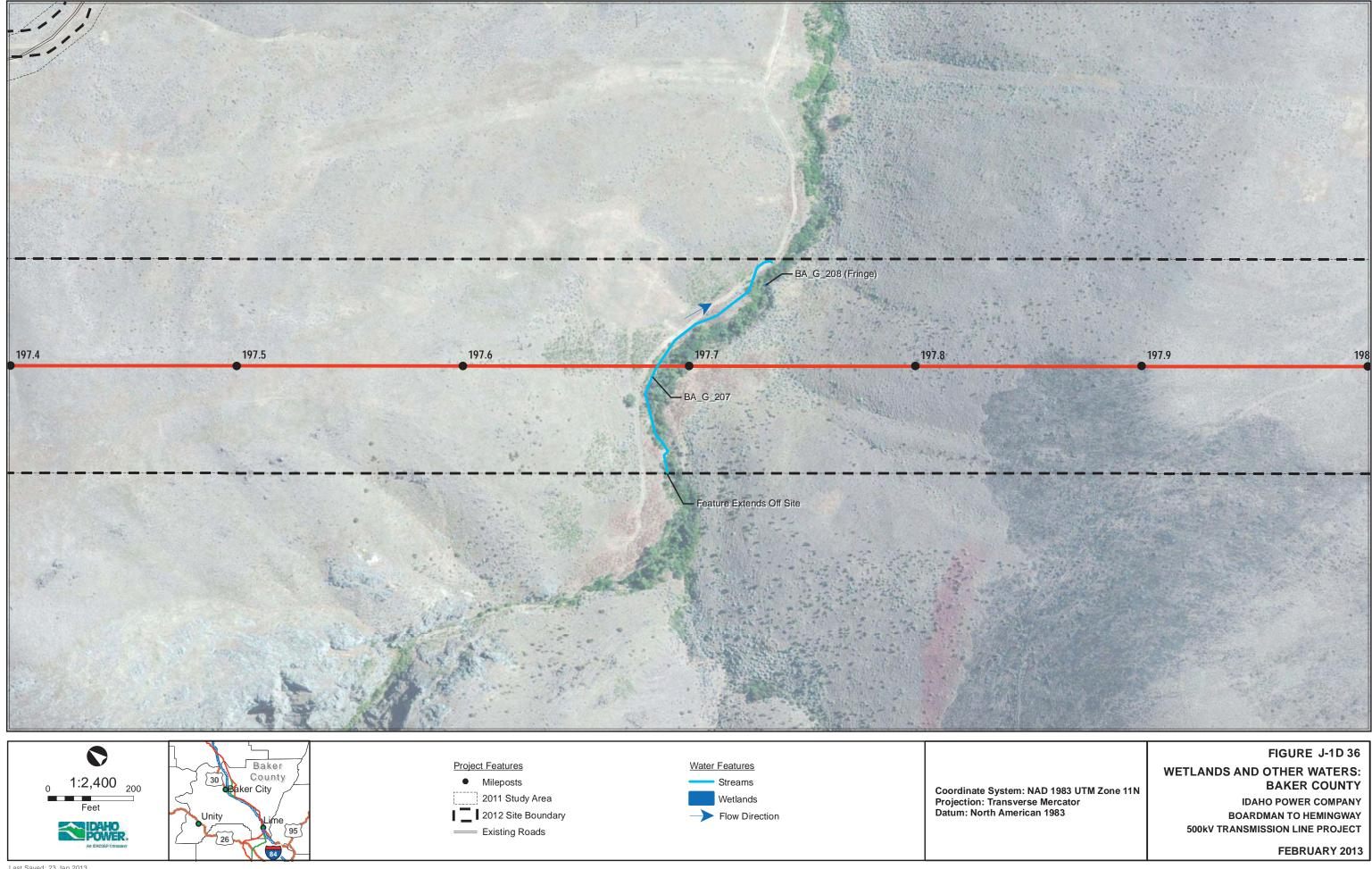
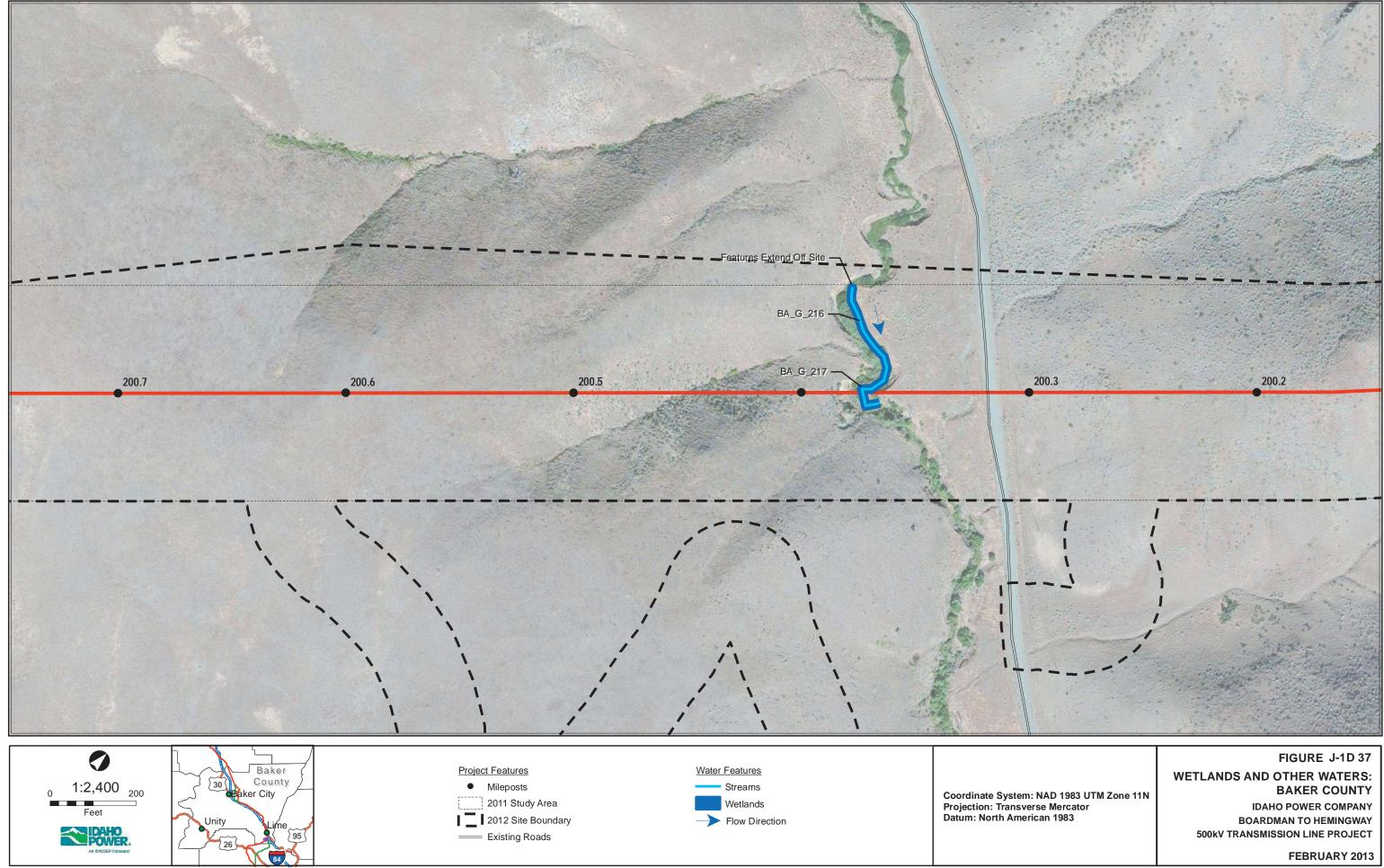




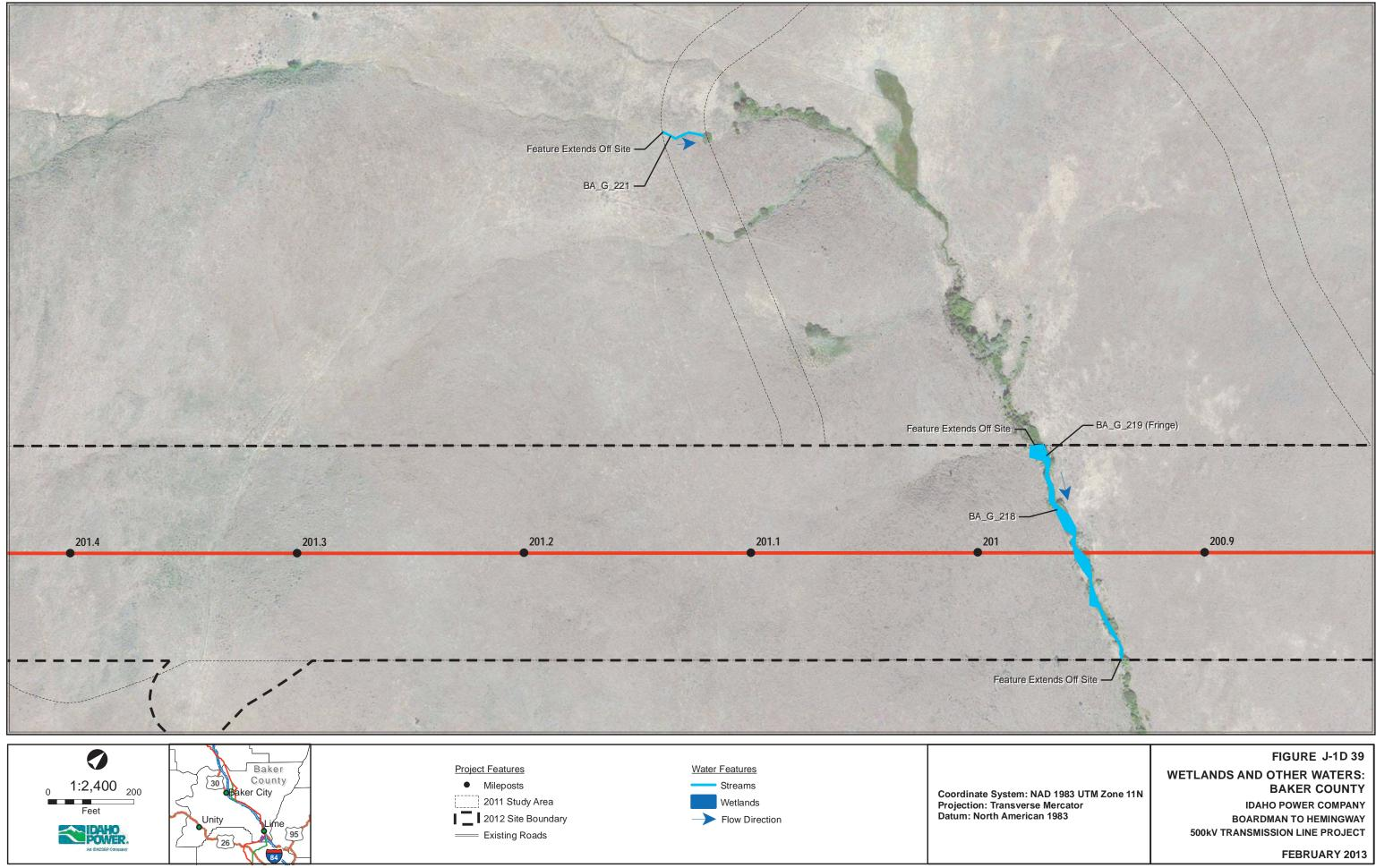
FIGURE J-1D 34 WETLANDS AND OTHER WATERS: **BAKER COUNTY** IDAHO POWER COMPANY **BOARDMAN TO HEMINGWAY** 500kV TRANSMISSION LINE PROJECT












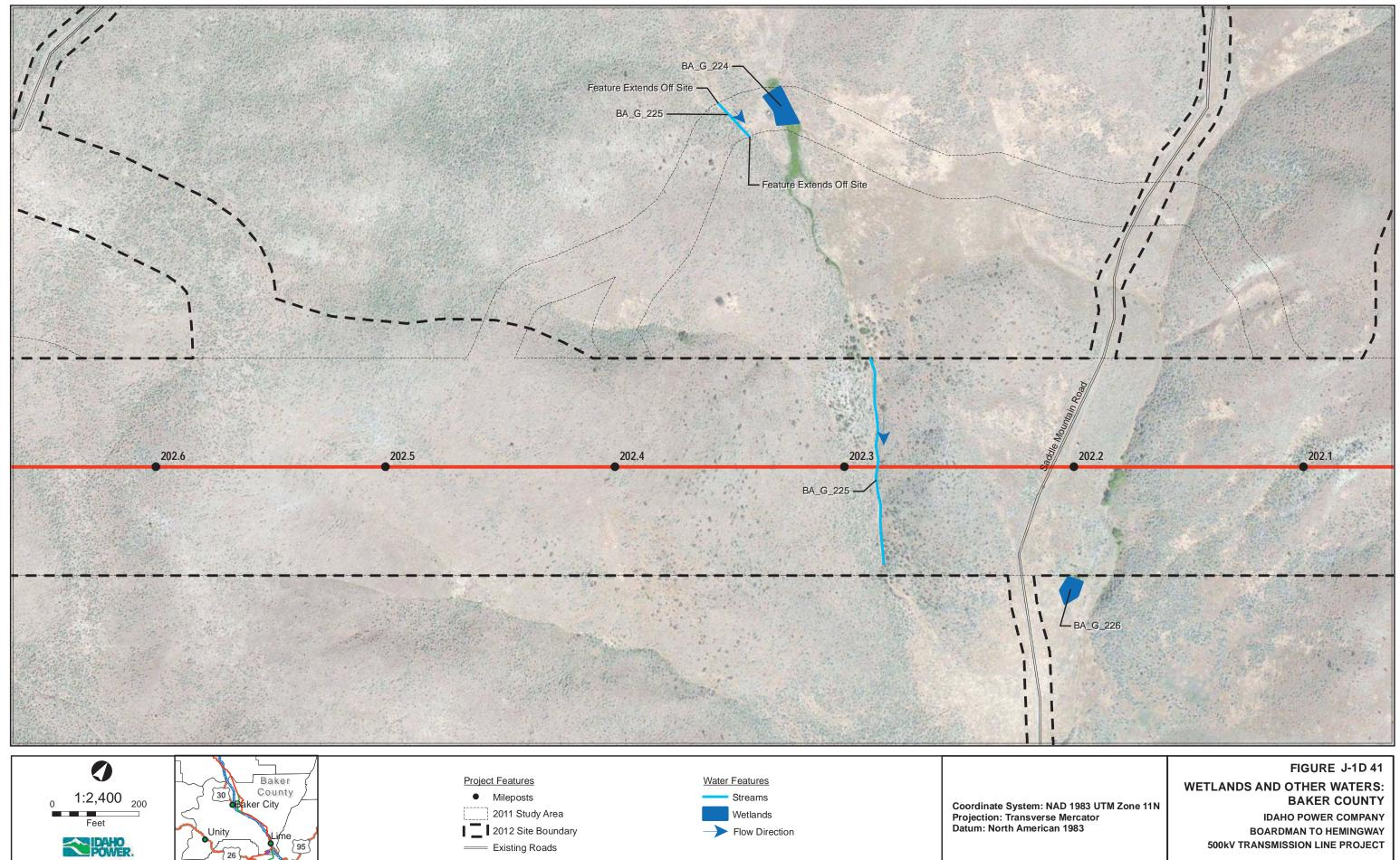


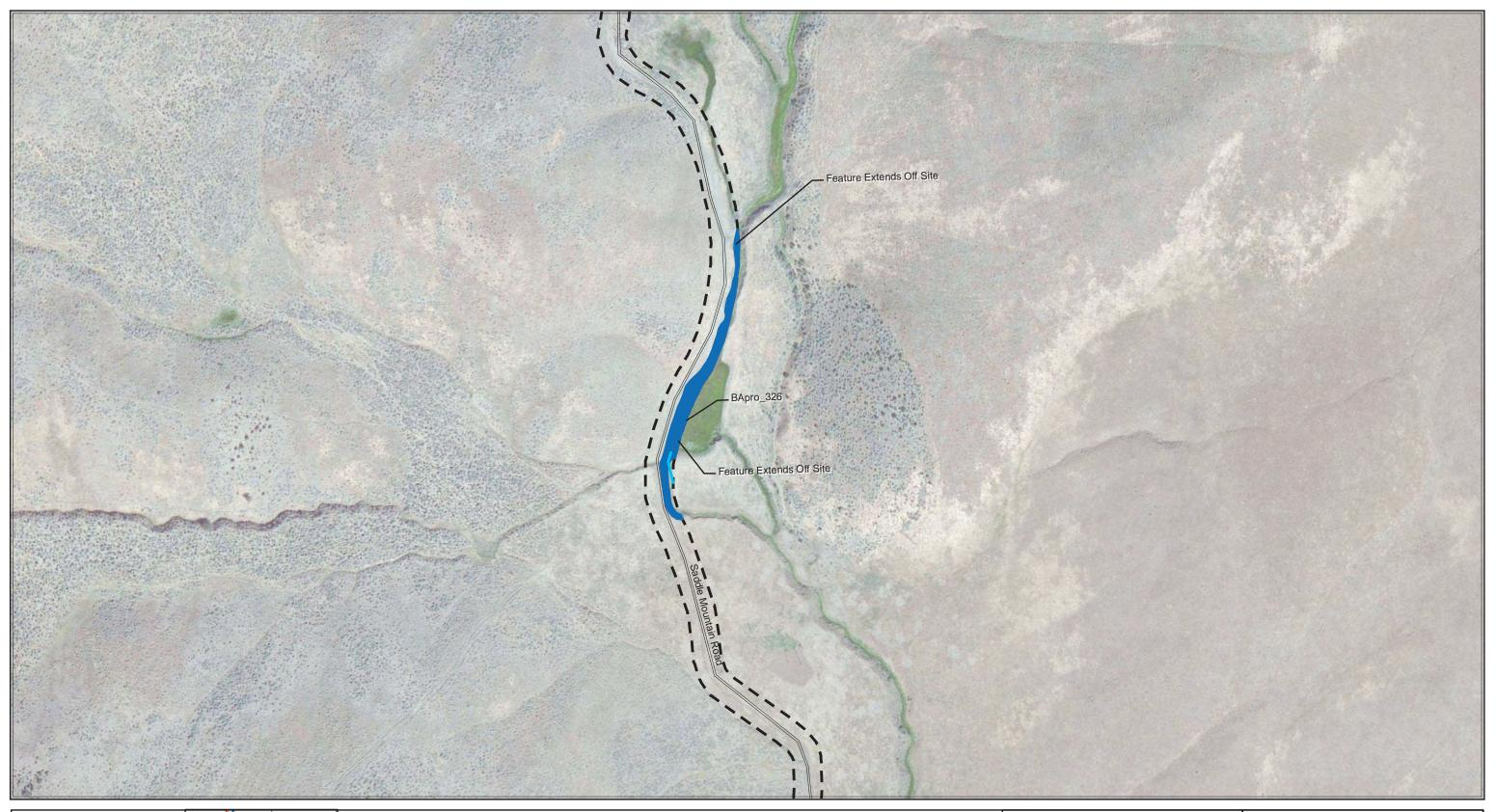


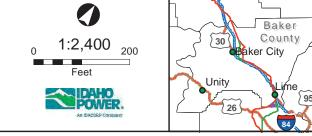




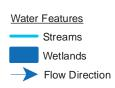
Last Saved: 23 Jan 2013 File: Z:\UtilServ\Boardman\_Hemingway\Reports\006\_Wetland\_Resources\2012\_Field\_Report\_Wetland\_Data\Report Data\Exhibit\_J\_2012\ExhibitJ\_EFSC\FigJ-1-5a\_Baker\_Detail.mxd FIGURE J-1D 40 WETLANDS AND OTHER WATERS: BAKER COUNTY IDAHO POWER COMPANY BOARDMAN TO HEMINGWAY 500kV TRANSMISSION LINE PROJECT





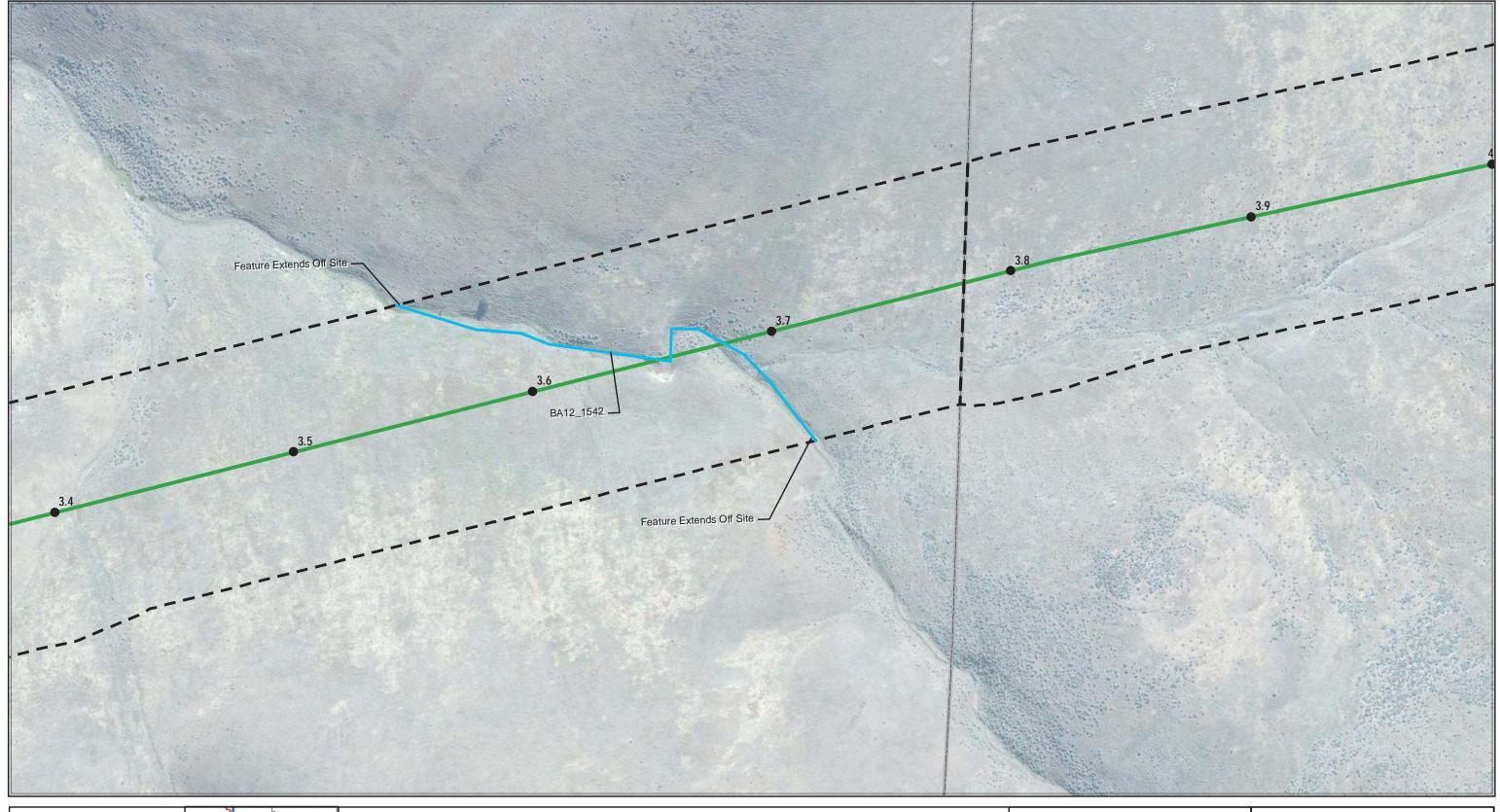


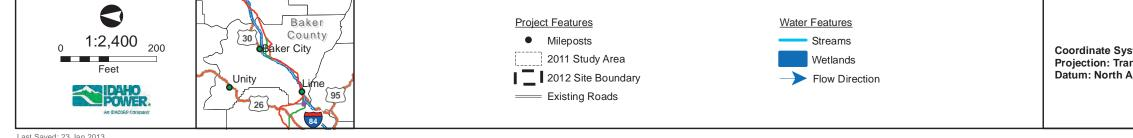




Last Saved: 23 Jan 2013 File: Z:\UtilServ\Boardman\_Hemingway\Reports\006\_Wetland\_Resources\2012\_Field\_Report\_Wetland\_Data\Report Data\Exhibit\_J\_2012\ExhibitJ\_EFSC\FigJ-1-5a\_Baker\_Detail.mxd

FIGURE J-1D 42 WETLANDS AND OTHER WATERS: BAKER COUNTY IDAHO POWER COMPANY **BOARDMAN TO HEMINGWAY** 500kV TRANSMISSION LINE PROJECT





Coordinate System: NAD 1983 UTM Zone 11N Projection: Transverse Mercator Datum: North American 1983 FIGURE J-1D 43 WETLANDS AND OTHER WATERS: BAKER COUNTY IDAHO POWER COMPANY BOARDMAN TO HEMINGWAY 500kV TRANSMISSION LINE PROJECT



Streams

Wetlands

2011 Study Area

2012 Site Boundary

= Existing Roads



aker City

0

Feet

POWER

Coordinate System: NAD 1983 UTM Zone 11N Projection: Transverse Mercator Datum: North American 1983

WETLANDS AND OTHER WATERS: **BAKER COUNTY** IDAHO POWER COMPANY **BOARDMAN TO HEMINGWAY** 500kV TRANSMISSION LINE PROJECT