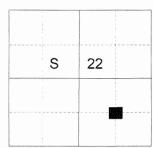
HISTORY OF ORIGINAL CORNER ESTABLISHED: None Established

## T 2 N R 39 E Q-16



DESCRIPTION OF CORNER EVIDENCE FOUND: None

SEE SURVEY NUMBER 049-2017

## DESCRIPTION OF MONUMENT AND ACCESSORIES I ESTABLISHED

TO PERPETUATE THE ORIGINAL LOCATION OF THIS CORNER: At position by survey I set a 5/8" x 30" iron pin with 2 ½" aluminum cap marked as shown, 26" in the ground with collar of stone 1 ft. diam.,

from which:

NEW BEARING TREES: A 10" Ponderosa Pine bears North 38° East, a distance of 29.90 feet, marked SE 1/16 S22 BT. A 6" Ponderosa Pine bears South 27° East, a distance of 17.45 feet, marked SE 1/16 S22 BT.


Set steel fencepost approx. 1 ft. South of monument.


North/South bearing fence bears East approx. 5' of monument

I hereby certify that the corner was monumented December 7, 2017. Witness: Kyle Tucker









I used a steel tape and magnetic compass in the establishment of the bearing trees. Magnetic declination used was 13° East. Bearing is to a brass washer marked OPLS 83571 in the lower blaze of the tree. Distance is to a spike set in the root crown of the side of the tree.