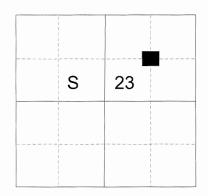
### CERTIFIED RECORD OF LAND CORNER MONUMENTATION

#### HISTORY OF ORIGINAL CORNER ESTABLISHED:

Corner not previously established.

# T2N R39EO-20



DESCRIPTION OF CORNER EVIDENCE FOUND:

## SEE SURVEY NUMBER CS 010-2018

## Description of monument and accessories $\ \ensuremath{\mathbf{I}}$ established

TO PERPETUATE THE ORIGINAL LOCATION OF THIS CORNER:

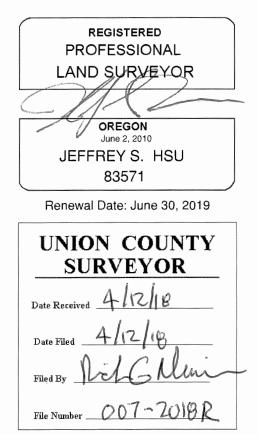
At position determined by survey, I set a  $5/8" \ge 30"$  iron pin, 25 inches in the ground, with 2' collar of stone, from which:

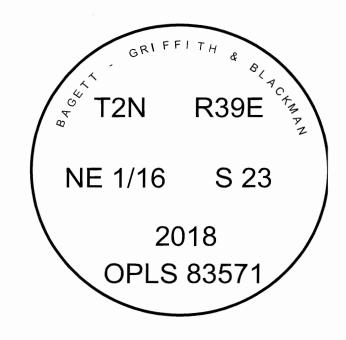
NEW BEARING OBJECTS: A 5" White Fir bears North 82° East, a distance of 7.60 feet, marked X BT. A 7" Douglas Fir bears South 66° West, a distance of 21.15 feet, marked NE 1/16 S23 BT.

Remnants of East and West running barb wire fence bears approx. 15 feet South.

I hereby certify that this monument was set March 28, 2018. Corner falls approx. 150 feet West of centerline of Palmer Junction Rd.. Set a steel fencepost approx. 1.5 ft. North of corner monument.

Witness: Kyle Tucker





I use a steel tape and magnetic compass in the establishment of the bearing trees. Magnetic declination used was 15° East. Distances are to a spike in the root crown of the trees. Bearings are to a brass washer in the lower blaze marked OPLS 83571.