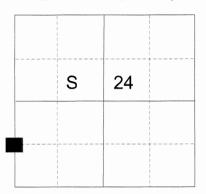
CERTIFIED RECORD OF LAND CORNER MONUMENTATION

HISTORY OF ORIGINAL CORNER ESTABLISHED:

Corner not previously established.

T 2 N R 38 E Q-21



DESCRIPTION OF CORNER EVIDENCE FOUND:

Blaze line running North and South with Forest Service boundary tags on fence posts

SEE SURVEY NUMBER 023-2018

DESCRIPTION OF MONUMENT AND ACCESSORIES I ESTABLISHED

TO MONUMENT THE LOCATION OF THIS CORNER:

At position determined by survey, I set 5/8" x 30" iron pin, 28 inches in the ground, with a 2 ½" aluminum cap marked as shown below, from which:

A 20" Ponderosa Pine bears North 6° East, a distance of 9.10 feet, marked S 1/16 S24 BT. A 22" Ponderosa Pine bears North 57° West, a distance of 7.85 feet, marked S 1/16 S23 BT.

Set steel fence post approx. 1' North

Corner falls approx. 200 ft. West of a forest rd.

I hereby certify that this monument was set June 12, 2018.


Witness: Kyle Tucker

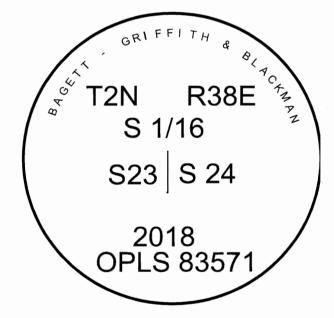
PROFESSIONAL
LAND SURVEYOR

OREGON
June 2, 2010

JEFFREY S. HSU
83571

Renewal Date: June 30, 2019





I use a steel tape and magnetic compass in the establishment of the bearing trees. Magnetic declination used was 13° East. Distances are to a spike in the root crown of the trees. Bearings are to a brass washer in the lower blaze marked OPLS 83571.