

Sheet 2 of 2

MINOR PARTITION PLAT NO .____

SURVEYOR' S CERTIFICATE

I. Duane I. Griffith, OPLS 644, being first duly sworn hereby depose and say that I Have correctly surveyed and marked with proper monuments, the land represented on the attached minor partition plat, in accordance with O.R.S. Chapter 92, the exteriors being described as follows.

A tract of land situated in the South Half of the North half of Section 7. Township 3 South. Range 38 East of the Willamette Meridian, being more particularly described as follows:


Beginning at an iron pin, which is N 9°32'32*E, 807.95 feet from the center 1/4 corner of Said section 7:

Thence: N 58*55'57*E, 14.96 feet; Thence: N 45'17'32"E, 225.00 feet; Thence: N 18°29'02"E, 120.47 feet, to a point on the west line of Alder Street; Thence; N 0°21′36°E, along said west line Alder Street 143.29 feet: Thence: N 54'01'54 W, 151.89 feet: Thence: S 66'38'08"W, 277.23 feet; Thence: S | 3 39 38 E, 64.58 feet: Thence: S 73'03'50"W, 76.88 feet, to the centerline of Pine Crest Drive: Thence: S 30°10'36"E, 187.64 feet: to the P. C. of a curve; Thence 151.26 feet, along a curve left, the lang chord of which bears S 62°27'31°E, 145.94 feet; Thence S 0'07'10"E, 88.00 feet to the point of

Said parcel containing 3.063 acres.


beginning.

Duane I. Griffith, OPLS 644 Bagett-Griffith & Associates 2006 Adams Avenue LaGrande, OR 97850



DECLARATI ONS

Know all people by these presents that WILLARD K. CAREY and AUDREY L. CAREY, husband and wife, trustees under that certain trust, known as the CAREY FAMILY TRUST, owner of the land represented on the annexed map, and more particularly described in the accompanying Surveyor's Certificate, have caused the same to be partitioned and surveyed into parcels as shown on the annexed map. In accordance with O.R.S. Chapter 92.



ACKNOWLEDGEMENTS

State of Oregon SS County of Union

Gugy T. Black Notary Public for the State of Oregon My commission expires; 7-21-94

MICROFILM 144256

PLAT CAB NO A317

Situated in the South 1/2 of the North 1/2 of Section 7, T 3 S, R 38 E, W.M.

APPROVALS

CITY OF LAGRANDE SURVEYOR Approved this 15th day of October ,1992.

Morman J. Paullus City Surveyor

CITY OF LAGRANDE PLANNING DEPARTMENT Approved this 15th day of October ,1992.

Dan Moore City Planner

WATER RIGHTS STATEMENT

There are no water rights appurtent to the partitianed parcei.


FILING STATEMENT

State of Oregon

County of Union

l do hereby certify that the attached partition plat was received for record on this <u>1946</u> day of <u>Ocr</u>, 199**2** at <u>8:50</u> o'clock <u>A</u>M., and recorded as Partition Plat No. <u>1992-17</u> Plat Cabinet <u>A3/7</u> Union County records.

R. NELLIE Dogue HISBERT Union County Clerk by D. Jelson, Liputy



Sheet 2 of 2